

PHASE I ENVIRONMENTAL SITE ASSESSMENT



2222 S. Escondido Boulevard Escondido, CA 92025

Prepared For:

Warmington Residential 3090 Pullman Street Costa Mesa, CA 92626

Hillmann Project Number C3-7308

October 19, 2018



October 19, 2018

Mr. William Inghram Warmington Residential 3090 Pullman Street Costa Mesa, CA 92626

RE: **Phase I Environmental Site Assessment**

> 2222 S. Escondido Boulevard Escondido, CA 92025 Hillmann Project No: C3-7308

Dear Mr. Inghram:

Hillmann Consulting, LLC, is pleased to provide the results of our Phase I Environmental Site Assessment of the above referenced property. This assessment was performed in general accordance with the scope and limitations of ASTM Practice E 1527-13, which is the latest version of the E1527 standard published by the ASTM.

We appreciate the opportunity to provide environmental due diligence services. If you have any questions concerning this report, or if we can assist you in any other matter, please contact our office at 714-634-9500.

Sincerely,

Hillmann Consulting, LLC

Stephen Bartlett

Steplan Cartlett

Environmental Technician

Christopher W. Baker Vice President of Operations

TABLE OF CONTENTS

1.0		FINDINGS, OPINIO	NS, AND CONCLUSIONS	1
	1.1		Details	
	1.2	2	able	
	1.3		sions	
	1.4	Environmental Profes	ssional Statement	3
2.0		INTRODUCTION		4
	2.1			
	2.2		gal Description	
	2.3			
	2.4			
	2.5 2.6		onsand Exceptions	
	2.0		•	
3.0			NFORMATION	
	3.1		Reports/Documentation	
	3.2 3.3		ng Phase I ESA	
	3.3			
4.0			<i>T</i>	
	4.1		ces	
	4.2	Historical Use – Prop	erty and Adjoining Properties	12
	4.3 4.4		ntal Record Sourcesental Record Sources	
	4.4			
5.0			SANCE	
	5.1	23	niting Conditions	
	5.2			
	5.3		bservations	
6.0				
	6.1		and Present Owners and Occupants	
	6.2	Interviews with State	and/or Local Government Officials	25
7.0		BUSINESS ENVIRO	NMENTAL RISKS	26
	7.1	Asbestos-Containing	Material (ACM)	26
	7.3			
	7.4	Mold/Microbial Dam	age	26
8.0		REFERENCES		27
9.0		APPENDICES		28
,. 0		Appendix A	Site Diagram/Vicinity Map	
		Appendix B	Site Photographs	
		Appendix C	Questionnaires / User Provided Information	
		Appendix D	Historical Records Documentation	
		Appendix E	Regulatory Records Documentation	
		Appendix F	Other Documents	
		Appendix G	Project Personnel Qualifications	

List of Abbreviations/Acronyms

Hillmann may use the following abbreviations and acronyms for common terminology described in our report. Not all abbreviations or acronyms may be applicable to this report:

ACM - Asbestos Containing Material

AOC - Area of Concern

AST - Aboveground Storage Tank

ASTM — American Society for Testing Materials
BER — Business Environmental Risk
CEA — Classification Exception Area

CERCLA - Comprehensive Environmental Response Compensation and Liability Act

CERCLIS - Comprehensive Environmental Response Compensation and Liability Information System

CESQG - Conditionally Exempt Small Quantity Generator

COC - Chemicals of Concern CORRACTS - Corrective Action Sites

CREC - Controlled Recognized Environmental Condition

DNPL – Delisted National Priority List

DTSC — Department of Toxic Substances Control
ENG — Engineering
ERNS — Emergency Response Notification System

ERNS – Emergency Response Notification System
CUPA – Certified Unified Program Agency

FOI/FOIA/FOIL - Freedom of Information / Freedom of Information Act / Freedom of Information Letter

HVAC - Heating Ventilation & Air Conditioning
HREC - Historic Recognized Environmental Condition

IAQ – Indoor Air Quality INST – Institutional

ISRA - Industrial Site Recovery Act
LBP - Lead-Based Paint
LQG - Large Quantity Generator
LTANK - Leaking Storage Tank

LUST - Leaking Underground Storage Tank

SDS/MSDS – Safety Data Sheet / Material Safety Data Sheet

NA - Not Applicable NFA - No Further Action

NFRAP - No Further Remedial Actions Planned

NPDES - National Pollutant Discharge Elimination System

NPL - National Priority List
OPRA - Open Public Records Act
PAH - Polycyclic Aromatic Hydrocarbon

PCE - Perchloroethylene RAO - Response Action Outcome

RCRA — Resource Conservation and Recovery Act
RWQCB — Regional Water Quality Control Board
SCAQMD — South Coast Air Quality Management District

RCRIS – Resource Conservation and Recovery Information System

REC - Recognized Environmental Condition

SDG - Significant Data Gap

SEMS - Superfund Enterprise Management System

SRP – Site Remediation Program
SQG – Small Quantity Generator
SVOC – Semi-Volatile Organic Compound

TCE - Trichloroethylene

TSDF - Treatment Storage and/or Disposal Facility
USEPA - United States Environmental Protection Agency

UST - Underground Storage Tank
VEC - Vapor Encroachment Condition
VOC - Volatile Organic Compound

1.0 FINDINGS, OPINIONS, AND CONCLUSIONS

Hillmann Consulting, LLC (Hillmann) performed a Phase I Environmental Site Assessment (ESA) of 2222 S. Escondido Boulevard, Escondido, California (the Property). This assessment has been conducted in accordance with our contracted scope of work and the ASTM Standard Practice E 1527-13 for Phase I Environmental Site Assessments and All Appropriate Inquiries (AAI) Final Rule 40 CFR Part 312. This section contains a summary of findings, opinions and conclusions made by this assessment. However, this section, alone, does not constitute the complete assessment. The report must be read in its entirety.

1.1 Summary of Project Details

Project Name:		N/A				
Primary Street Address:		2222 S. Escondido Boulevard				
City:	Escondido	County:	San Diego	State:	California	
Tax ID/I	Parcel Number:	236390540	0, 2363905300, 2	393905200		
Property	Owner:	Frank Etem	n, Dorothy Etem			
Zoning I	Designation:	Commercia	al, Residential			
Approx.	Property Area:	2.74 acres				
Building	s/# of Floors	One single story commercial building, one single-story residence.				
Approx.	Building Area:	2,000-ft ²				
Approx.	Year Built:	1949/ 1979				
Commer	cial Occupants:	Frank's Welding				
Current	Use:	Welding shop, scrapyard, and residence				
Prior Us	es:	Welding shop				
Inspecte	d By:	Mr. Stephen Bartlett				
Property Contact/Company:		Mr. William Inghram/ Warmington Residential				
Property Escort/Company:		Ms. Ann Etem/Owner				
Inspection Date:		October 17, 2018				
Weather Conditions:		Clear, 70 degrees F				

1.2 Findings Summary Table

PHASE I ENVIRONMENTAL SITE ASSESSMENT							
Assessment No Notable Subject Finding		Notable Findings	REC?	Rep. Ref.			
User Provided Info	X			3.0			
Data Gaps	X			2.3			
Property Regulatory Records Review		The Property is listed on several environmental databases	No	4.3.1			
Property Historical Records Review		Historical and current site uses include a junkyard and welding shop	Yes	4.2			
		Site is currently used as a welding shop and junkyard	Yes				
Site Reconnaissance		De minimis staining was noted in the interior of the welding shop	No	5.0			
		A pile of fill was noted on the eastern/central portion of the Property.	No				
Interviews	X			6.0			
Adjoining & Nearby Properties	X			4.3.2 5.2.8			
E	BUSINESS E	NVIRONMENTAL RISKS / NON-ASTM SCOPE					
BER	Not Applicable	Findings		Rep. Ref.			
Asbestos Containing Materials (ACM)		Suspected ACM noted during a cursory visual screening included floor tile with associated mastics. Although not observed, possible ACM in the residence included sheetrock wall systems and floor tile with associated mastics. Roofing materials may contain asbestos.					
Lead Based Paint (LBP)		In general, interior painted surfaces within the space were observed to be in fair condition.					
Radon		The Property located in USEPA Radon Zone 3.					
Mold		Hillmann did not observe any evidence of significant problems with moisture intrusion or mold/microbial growth at the Property.					

1.3 Findings and Conclusions

1.3.1 Recognized Environmental Conditions

Hillmann has performed a Phase I Environmental Site Assessment in accordance with the scope and limitations of ASTM Practice E 1527-13 of the Property as described in Section 2 of this report. Any additions to, exceptions to, or deletions from this practice are also described in Section 2 of this report. This assessment has revealed no evidence of *recognized environmental conditions* in connection with the Property, except for the following:

_	RECOGNIZED ENVIRONMENTAL CONDITIONS			
REC #1	The Property appears to have operated as a welding shop and a junkyard since circa 1949. There is the			
	potential for soil contamination from heavy metals, TPH, PCBs, and VOCs due to past and current			
	operation as a junkyard. There is also the potential for vapor encroachment due to potential historic			
	VOC and petroleum releases. These are considered to be a REC in connection with the Property.			

HISTORICAL RECOGNIZED ENVIRONMENTAL CONDITIONS				
No HRECs were identified.				
CONTROLLED RECOGNIZED ENVIRONMENTAL CONDITIONS				
No CRECs were identified.				
SIGNIFICANT DATA GAPS				
No SDGs were identified.				

1.3.2 REC Response Action Recommendations

The following table presents recommended response actions to the identified RECs for further investigation and/or corrective action:

REC RESPONSE ACTION SUMMARY TABLE				
REC#	Response Action			
REC #1	Limited Phase II Site Investigation			

1.3.3 Additional Findings

The following environmental conditions were identified, but are not considered to be a REC in connection with the Property:

	NOTABLE ENVIRONMENTAL CONDITIONS				
1.	Frank's Welding Service, Inc. is listed on the San Diego Co. HMMD, FINDS, and HAZNET databases. The San				
	Diego Co. HMMD listing indicates permits for hazardous materials including waste oil, diesel, propane, and				
	acetylene gas. A violation for lack of EPA id and training records unavailable is noted. The FINDS listing				
	indicates that the site is on the State Master database. The HAZNET listing indicates that hazardous waste was				
	generated and disposed of four times in 2000 from the Property.				
2.	De minimis staining was noted throughout the welding shop on the concrete floor. Likely from various lubricants				
	used on the machines. Due to the fact that there are no floor drains and staining appeared limited, this is not				
	considered to be a REC in connection with the Property.				
3.	A pile of fill was noted on the east/central portion of the Property. It appeared to be removed concrete and is not				
	considered to be a REC in connection with the Property.				

1.4 Environmental Professional Statement

I declare that, to the best of my professional knowledge and belief, I meet the definition of *Environmental Professional* as defined in §312.10 of 40 CFR 312. I have the specific qualifications based on education, training and experience to assess a *property* of the nature, history and setting of the subject *property*. I have developed and performed all appropriate inquiries in conformance with the standards and practices set forth in 40 CFR Part 312.

Christopher W. Baker

Environmental Professional

2.0 INTRODUCTION

2.1 Purpose and Scope

This assessment was conducted utilizing generally accepted Phase I ESA industry standards in accordance with the ASTM Standard Practice E 1527-13. The ASTM describes these methodologies as representing good commercial and customary practice in the United States of America for conducting an environmental site assessment of a parcel of commercial real estate with respect to the range of contaminants within the scope of the Comprehensive Environmental Response, Compensation and Liability Act (CERCLA) and petroleum products. As such, this practice is intended to permit a user to satisfy one of the requirements to qualify for the innocent landowner, contiguous property owner or bona fide prospective purchaser limitations on CERCLA liability (hereinafter, the "landowner liability protections," or "LLPs"): that is, the practice that constitutes all appropriate inquiries into the previous ownership and uses the property consistent with good commercial and customary practice as defined at 42 U.S.C. §9601(35) (B). The primary goal of the processes established by ASTM E1527-13 is to identify *recognized environmental conditions* in connection with the Property.

The term *recognized environmental condition (REC)* is defined by the ASTM as the presence or likely presence of any hazardous substances or petroleum products in, on or at a property: (1) due to a release to the environment; (2) under conditions indicative of a release to the environment; or (3) under conditions that pose a material threat of a future release to the environment.

The ASTM has also defined the terms historical recognized environmental conditions and controlled recognized environmental conditions as two additional types of RECs. The term historical recognized environmental condition (HREC) is defined as a past release of any hazardous substances or petroleum products that has occurred in connection with the Property and has been addressed to the satisfaction of the applicable regulatory authority or meeting unrestricted use criteria established by a regulatory authority, without subjecting the Property to any required controls (for example, property use restrictions, activity and use limitations, institutional controls or engineering controls).

The term *controlled recognized environmental condition (CREC)* is defined as a recognized environmental condition resulting from a past release of hazardous substances or petroleum products that has been addressed to the satisfaction of the applicable regulatory authority, with hazardous substances or petroleum products allowed to remain in place subject to the implementation of required controls.

Conditions determined to be "de minimis conditions" are not considered to be RECs, HRECs or CRECs. De minimis condition is defined by the ASTM, "...as a condition that generally does not present a threat to human health or the environment and that generally would not be the subject of an enforcement action if brought to the attention of appropriate governmental agencies."

The chief components of this assessment are generally described as follows:

• A non-invasive visual reconnaissance of the Property and adjoining properties in accordance with ASTM guidelines for evidence of RECs.

- Interviews of past and present owners and occupants and state and local government officials, seeking information related to the potential presence of RECs at the Property.
- A review of standard physical record sources for available topographic, geologic and groundwater data.
- A review of standard historic record sources, such as fire insurance maps, city directories, aerial photographs, prior reports and interviews, etc., to determine prior uses of the Property from the present, back to the Property's first developed use, or back to 1940, whichever is earlier.
- A review of standard environmental record sources including federal and state environmental databases, and additional environmental record sources, to identify potential regulatory concerns with the Property, adjoining properties and properties located within the surrounding area.

An evaluation of environmental or other regulatory compliance matters is excluded from the scope of this assessment.

These methodologies are described as representing good commercial and customary practice for conducting an Environmental Site Assessment of a property for the purpose of identifying recognized environmental conditions.

2.1.1 Business Environmental Risks/Non-ASTM Scope Considerations

In accordance with our contract agreement, Hillmann may have addressed the following potential environmental subject matters that are outside of the requirements of the ASTM E1527-13 standard:

Asbestos-Containing Materials (ACM): A cursory non-intrusive visual screening for the presence of suspect ACM within the accessed areas of buildings built prior to 1990 on the Property. It is emphasized that this cursory non-intrusive visual screening does not constitute an asbestos survey/inspection of the premises. An asbestos survey/inspection should be sought by the report User(s) if more certainty is desired regarding ACM and potential asbestos hazards at the Property. Furthermore, a review of regulatory compliance matters pertaining to asbestos is excluded from the scope of work.

<u>Lead-Based Paint (LBP)</u>: A cursory non-intrusive visual screening of the condition of painted surfaces in the accessed areas of residential buildings/units built prior to 1980 on the Property. It is emphasized that this cursory non-intrusive visual screening does not constitute a comprehensive survey for LBP or potential lead hazards. A comprehensive inspection should be sought by the report User(s) if more certainty is desired regarding LBP at the Property. Furthermore, a review of regulatory compliance matters pertaining to lead-based paint is excluded from the scope of work.

<u>USEPA Designated Radon Potential:</u> Review of general non-site specific data published by the USEPA regarding the Radon Zone classification for the area of the Property.

Mold: A cursory non-intrusive visual screening within the accessed areas of buildings on the Property for evidence of systemic microbial problems, including visible mold growth, water

damaged building materials or musty odors. It is emphasized that this cursory non-intrusive visual screening does not constitute a comprehensive survey for moisture/mold/microbial damage. A more comprehensive inspection should be sought by the report User(s) if more certainty is desired regarding the potential for moisture/mold/microbial damages at the Property.

2.2 Property Location/Legal Description

Property location and legal description details are described as follows:

Primary	Street Address:	2222 S. Escondido Boulevard				
City:	Escondido	County:	San Diego	State:	California	
Tax ID/I	Parcel Number:	2363905400, 2363905300, 2393905200				
Approx.	Land Area:	2.74 acres				
Approx.	Latitude/Longitude:	North 33.0954950 degrees/ West 117.0706970 degrees				
Addition	nal Details (if appl.):	NA				

2.3 Data Gaps

A *data gap* is defined by the ASTM as a lack of or inability to obtain information required by this practice despite good faith efforts by the environmental professional to gather such information. A data gap is only significant if other information and/or professional experience raises reasonable concerns involving the data gap and the ability to determine the presence or absence of recognized environmental conditions. The following table summarizes data gaps encountered during the assessment as well as a discussion of their significance.

Data Gap:	Significant (Yes/No)?	Discussion
Historical records data failure	No	See Section 4.2.9
Response to agency records requests not received as of date of report.	No	Any additional information indicative of a REC will be forwarded upon receipt.
Completed environmental questionnaire was not returned.	No	An environmental questionnaire completed by the Property representative has been requested but not yet received.

2.4 User Reliance

This report is for the exclusive use of the User(s) named on the front cover. No other party(ies) shall have any right to rely on the content of this report without first obtaining the consent of the original report User; and without obtaining written consent from Hillmann in the form of a letter of reliance or report recertification.

2.5 Significant Assumptions

The following significant assumptions are made:

- Hillmann has assumed that the site operations at the time of the site visit reflect typical site conditions relative to potential environmental conditions and that no concealment of environmental conditions or releases by site owners or occupants has occurred. Likewise, Hillmann has also assumed that no areas of the Property with potential environmental concerns or RECs were concealed or otherwise not made known to us, intentionally or unknowingly, by the Property owners/occupants and/or site escort at the time of the site visit.
- For the purpose of estimating the approximate direction of groundwater flow in the absence of site specific groundwater data, unless indicated otherwise, Hillmann has assumed that the gradient of groundwater flow follows the surface topography of the Property and immediate surrounding area.

2.6 General Limitations and Exceptions

2.6.1 Limitations

The report turnaround time specified by the contract agreement for this assessment may present a limitation to Hillmann's ability to access and review pertinent regulatory agency records. Such limitations, if encountered, are further specified in Section 4.4.

Significant limitations related to the condition or accessibility of the Property at the time of the site reconnaissance, if encountered, are reported in Section 5.1.

2.6.2 Other Exceptions or Deletions

No other exceptions or deletions from the ASTM Standard E 1527-13 are reported.

2.6.3 Special Terms and Conditions

Hillmann has prepared this Phase I Environmental Site Assessment using reasonable efforts in each phase of its work to identify recognized environmental conditions associated with hazardous substances, wastes and petroleum products at the Property. Findings within this report are based on information collected from observations made on the day of the site reconnaissance and from reasonably ascertainable information obtained from governing public agencies and private sources.

This report is not definitive and should not be assumed to be a complete or specific definition of the conditions above or below grade. Information in this report is not intended to be used as a construction document and should not be used for demolition, renovation, site development, redevelopment, or other construction purposes. Hillmann makes no representation or warranty that the past or current operations at the Property are, or have been, in compliance with all applicable federal, state and local laws, regulations and codes.

Findings, conclusions and recommendations presented in this report are based on our visual observations of the Property, interviews conducted, the records reviewed, information provided by the Client, and/or a review of readily available and supplied drawings and documents. Hillmann relies upon the information, whether written, graphic or verbal, provided by the Property contact(s) or as shown on any documents reviewed or received from the Property contact, owner or agent, or municipal source; and assumes that information to be true and correct. Although there may have

been some degree of overlap in the information provided by these various sources, Hillmann did not attempt to independently verify the accuracy or completeness of all information reviewed or received during the course of this assessment. Hillmann can neither warrant nor guarantee the accuracy or completeness of information that was obtained from ostensibly knowledgeable individuals, regulatory agency representatives or other secondary sources.

Regardless of the findings stated in this report, Hillmann is not responsible for consequences or conditions arising from facts that were concealed, withheld or not fully disclosed at the time the assessment was conducted.

This report does not warrant against future operations or conditions, nor does it warrant against operations or conditions present of a type or at a location not investigated.

The regulatory database report provided is based on an evaluation of the data collected and compiled by a contracted data research company. The regulatory research is designed to meet the requirements of ASTM Standard E 1527-13. Hillmann can neither warrant nor guarantee the accuracy or completeness of the information obtained from the regulatory database report provider during the course of this assessment.

Subsurface conditions may differ from the conditions implied by the surface observations and can only be reliably evaluated through intrusive techniques.

Reasonable efforts have been made during this assessment to identify aboveground and underground storage tanks and ancillary equipment. "Reasonable efforts" are limited to information gained from visual observation of largely unobstructed areas, recorded database information held in public record and available information gathered from interviews. Such methods may not identify surficial and subsurface features that may have been hidden from view due to parked automobiles and other vehicles, snow cover, vegetative growth, pavement, construction or debris pile storage or incorrect information from sources.

Hillmann is not a professional title insurance firm and makes no guarantee, explicit or implied, that the records which were reviewed represent a comprehensive or precise delineation of past Property ownership or tenancy for legal purposes.

The ASTM E1527-13 standard states that recommendations are not required to be included in a Phase I ESA report; however, further that recommendations are an additional service that may be useful in the User's analysis of landowner liability protections or business environmental risks; and that the User should consider whether recommendations for additional inquiries or other services are desired.

The recommended response actions to the identified RECs presented in Section 1.3, if any, are not intended to represent the only course(s) of action to take; nor does it imply any opinion as to the timing of the action. Furthermore, it is emphasized that additional response actions may become warranted depending on the outcome of the initial action(s) taken. Hillmann advises that consultation with legal counsel familiar with environmental and real estate law may be beneficial to the decision making process for the type and timing of a response action to identified RECs, if any.

Due to the limited nature of our review of potential Business Environmental Risks, the User of the report should consider whether to take additional action(s) to further define, properly manage and/or mitigate potential BERs.

In the event of any conflict between the terms and conditions of this report and the terms and conditions of the consulting services agreement for this project, the consulting services agreement shall control.

3.0 USER PROVIDED INFORMATION

The term "User" is defined by ASTM as the party seeking to use Practice E1527 to complete an environmental site assessment of the Property; specifically, the entities named on the front cover to which the report has been addressed.

3.1 Prior Environmental Reports/Documentation

No prior environmental reports or documentation were obtained.

3.2 User Questionnaire

Section 6 of the ASTM E1527-13 standard describes certain tasks required to be performed by the report User in order to qualify for landowner liability protections to CERCLA liability. To assist the report User to meet these requirements, and as recommended by the ASTM E1527-13 standard, a Questionnaire of inquiries (User Questionnaire) specified in 40 CFR 312.25, 312.28, 312.29, 312.30, and 312.31 has been provided to the original report User. The following is a summary of the User's response:

Question:	Yes/No:	Detail:
Environmental liens that are filed or recorded against the		
property: Did a search of recorded land title records identify any environmental liens filed or recorded against the property under federal, tribal, state or local law?	NR	Questionnaire not completed by User.
Activity and use limitations that are in place on the property		
or that have been filed or recorded against the property: Did a search of recorded land title records (or judicial records where appropriate, identify any AULs, such as engineering controls, land use restrictions or institutional controls that are in place at the property and/or have been filed or recorded against the property under federal, tribal, state or local law?	NR	
Specialized knowledge or experience of the person seeking to qualify for the LLP: Do you have any specialized knowledge or experience related to the property or nearby properties? For example, are you involved in the same line of business as the current or former occupants of the property or an adjoining property so that you would have specialized knowledge of the chemicals and processes used by this type of business?	NR	
Relationship of the purchase price to the fair market value of the property if it were not contaminated: Does the purchase price being paid for this property reasonably reflect the fair market value of the property? If you conclude that there is a difference, have you considered whether the lower purchase price is because contamination is known or believed to be present at the property?	NR	

Commonly Known or Reasonably Ascertainable Information: Are you aware of commonly known or reasonably ascertainable information about the property that would help the environmental professional to identify conditions indicative of releases or threatened releases? For example,		
-Do you know the past uses of the property?	NR	
-Do you know of specific chemicals that are present or were once present at the property?	NR	
-Do you know of spills or other chemical releases that have taken place at the property?	NR	
-Do you know of any environmental cleanups that have taken place at the property?	NR	
The degree of obviousness of the presence or likely presence of contamination at the property, and the ability to detect the contamination by appropriate investigation: Based on your knowledge and experience related to the property are there any obvious indicators that point to the presence or likely presence of releases at the property?	NR	
Litigation/Administrative Proceedings/Government Notices As the User of this ESA, do you have knowledge of (1) any pending, threatened, or past litigation relevant to hazardous substances or petroleum products in, on, or from the property; (2) any pending, threatened, or past administrative proceedings relevant to hazardous substances or petroleum products in, on or from the property; and (3) any notices from any governmental entity regarding any possible violation of environmental laws or possible liability relating to hazardous substances or petroleum products.	NR	

NR-no response

3.3 Reason for Performing Phase I ESA

Hillmann assumes that the Phase I ESA was being performed in order to qualify for landowner liability protection to CERCLA liability.

4.0 RECORDS REVIEW

4.1 Physical Setting Sources

The following physical setting sources were reviewed:

Source	Discussion
USGS 7.5 minute	The Property lies at an elevation of approximately 614 feet above mean sea level on the
Topographic Map	Escondido, CA Quadrangle map. The topography indicated by the map appeared to be
Data: (EDR Geocheck-	gently sloping downward towards the east. There are no down-gradient bodies of water
Physical Setting Source Addendum)	within 1-mile of the Property to east.
USDA SCS Soil Data:	The soil type at the Property is classified as "Fallbrook". The "Fallbrook" designation is
(EDR Geocheck-Physical	described as soils with a sandy loam surface texture that are deep and moderately deep,
Setting Source Addendum)	moderately well and well drained with moderately coarse textures.
Geologic Data:	The geologic formation in the vicinity of the Property is described as Plutonic and Intrusive
(EDR Geocheck-Physical	Rocks of the Mesozoic Era, Cretaceous System, and Cretaceous Granitic rocks Series.
Setting Source Addendum)	N/A
Additional Sources/	N/A
Data:	
Groundwater Flow	Based on a review of the above information as well as observation of the site, the direction
Discussion:	of shallow groundwater flow at the site is inferred to be generally from west to east.

4.2 Historical Use – Property and Adjoining Properties

Hillmann has conducted research in order to help identify the likelihood of past uses having led to recognized environmental conditions in connection with the Property. Standard historical sources have been sought in an attempt to document the past uses of the Property as far back as it can be shown that the Property contained structures; or from the time the Property was first used for residential, agricultural, commercial, industrial or governmental purposes.

4.2.1 Fire Insurance Maps

Hillmann obtained a Certified Sanborn Map Report from EDR in order to research published historic fire insurance maps for the Property and surrounding area. A copy of the report is included in Appendix D. The following is a summary of site use information interpreted from a review of the report:

Year(s)	Description		
	Property	(No Coverage)	
	Adjoining		
	Properties		

4.2.2 City Directories

The following is a generalized summary of the findings of City Directory Research for past occupants of the Property, indicating occupants and the years indicated by the listings.

Property				
Occupant(s)	Appr. Date Range			
Residence (2222 S. Escondido)	2006 – 1980			
Frank's Welding Service (2224 S. Escondido)	1965 – 2014			

Hillmann also reviewed the EDR City Directory Abstract report for listings of historic occupants of the adjoining properties. The following is a general summary of listings of historic adjoining property occupants:

Adjoining Properties				
Address(es)	Historic Occupant(s)	Appr. Date Range		
2200 S. Escondido Blvd.	Residence	2000 - 2014		
	Creative Handcrafts	1980 - 2006		
Darby Street	Residences	1985 – 2006		
2208 S. Escondido Blvd.	Residence	1962 – 2006		
Cranston Dr.	Residences	1962 – 2006		
2234 S. Escondido Blvd.	Tire Sales	1985 – 2014		
	Campbell Refrigeration 1962 – 1965			

4.2.3 Historical Topographic Map Review

Hillmann reviewed historic topographic maps of the Property from EDR. The following details related to site usage were indicated by the topographic maps:

Year(s)	Summary		
	Property	The Property is depicted as undeveloped land.	
1893, 1901	Adjoining Properties	The adjoining properties are depicted as undeveloped land.	
	Property	The Property is depicted with a structure.	
1947	Adjoining Properties	The adjoining properties to the north, south, and west are depicted as undeveloped land. The adjoining properties to the east are depicted with three structures.	
	Property	The Property is depicted with a structure.	
1948, 1949	Adjoining Properties	The adjoining properties to the north, east, and south are depicted with several small structures. The adjoining properties to the west are depicted as undeveloped land.	
	Property	The Property is depicted with a long structure.	
1968, 1975	Adjoining Properties	The adjoining properties to the north are depicted as a trailer park. The adjoining properties to the east and south are depicted with several structures. The adjoining	
	Property	The Property is shaded to denote general urban development.	
1996	Adjoining Properties	The adjoining properties are shaded to denote general urban development.	
	Property	There is no building development depicted on the topographic map.	
2012	Adjoining Properties	There is no building development depicted on the topographic map.	

4.2.4 Aerial Photograph Review

Hillmann reviewed historic aerial photographs of the Property from EDR. The following interpretation of land usage was made by review of the aerial photographs:

Year(s)		Summary
	Property	The Property appears to be developed with a small structure.
1939	Adjoining Properties	The adjoining properties to the north appear to be developed with residences and a small orchard. The adjoining properties to the east appear to be developed with an orchard. The adjoining properties to the south and west appear to be undeveloped.
	Property	The Property appears to be developed with a small structure.
small orchard. The adjoining properties to the east appear to orchard. The adjoining properties to the south appear to industrial property and a residence. The adjoining properties		The adjoining properties to the north appear to be developed with residences and a small orchard. The adjoining properties to the east appear to be developed with an orchard. The adjoining properties to the south appear to be developed with an industrial property and a residence. The adjoining properties to the west appear to be developed with an orchard.
	Property	The Property appears to be developed with a structure and a junkyard on the western portion of the Property.
1949, 1953	The adjoining properties to the north appear to be developed with residences and a small orchard. The adjoining properties to the east and west appear to be developed with an orchard. The adjoining properties to the south appear to be developed with an industrial property and a residence.	
Property 7		The Property appears to be developed with a structure and a junkyard on the western portion of the Property.
1964, 1967, 1970	Adjoining Properties	The adjoining properties to the north appear to be developed with residences and a small orchard. The adjoining properties to the east and west appear to be undeveloped land. The adjoining properties to the south appear to be developed with an industrial property and a residence.
	Property	The Property appears to be developed with a structure and a junkyard on the western portion of the Property. The eastern portion of the Property appears to be developed with a residence.
1979, 1985	Adjoining Properties	The adjoining properties to the north appear to be developed with residences and a small orchard. The adjoining properties to the east appear to be developed with residences. The adjoining properties to the south appear to be developed with an industrial property and a residence. The adjoining properties to the west appear to be undeveloped land.
1989, 1995,	Property	The Property appears to be developed with a structure and a junkyard on the western portion of the Property. The eastern portion of the Property appears to be developed with a residence.
2005, 2009, 2012, 2016	Adjoining Properties	The adjoining properties to the north appear to be developed with residences and a small orchard. The adjoining properties to the east and west appear to be developed with residences. The adjoining properties to the south appear to be developed with an industrial property and a residence.

4.2.5 EDR High-Risk Historical Records

The EDR Radius Map™ report, which will be discussed in greater detail in Section 4.3, provided a search of proprietary databases of potential historical high-risk uses at or in the vicinity of the Property. These databases include EDR Historic Cleaners – a database of property addresses with records of historical occupancy by suspected cleaners businesses; EDR Historic Auto – a database of property addresses with records of historical occupancy by potential automotive gas/filling stations and repair facilities; and EDR MGP- a database of sites historically occupied by manufactured gas plants and related facilities.

EDR Historic Cleaners	No on-site or adjoining listings identified.
EDR Historic Auto	No on-site or adjoining listings identified.
EDR MGP	No listings identified within 1-mile search distance.

4.2.6 Petroleum/Natural Gas Well Review

Hillmann reviewed historical record sources for evidence of historic petroleum and/or natural gas wells at the Property. In addition, Hillmann conducted a search of the property location on the Division of Oil, Gas & Geothermal Resources Well Finder database (http://maps.conservation.ca.gov/doggr/index.html). No record of any historical petroleum/natural gas wells at the Property was identified.

4.2.7 Additional Historical Data

No additional historical data was reviewed and/or obtained.

4.2.8 Summary of Identified Historic Uses

The following table presents a summary of the types and approximate timeframes of identified prior uses of the Property:

Property			
Years (Approx.) Use			
1939 to 1946	Residence		
1949 to 1970 Welding shop and junkyard			
1979 to Present Welding shop and junkyard, residence			

The following table presents a summary of the types of identified prior uses of the adjoining properties:

Adjoining Properties			
Years (Approx.) Use			
1939 Residences and orchards			
1946 to 1964 Residences/industrial/orchards			
1967 to Present	Residences/tire shop		

4.2.9 Historical Records Data Failure

The ASTM E1527-13 standard defines data failure as a failure to achieve the ASTM specified historical research objectives after reviewing the standard historical sources that are reasonably ascertainable and likely to be useful. The objective is to identify all obvious uses of the property from the present, back to the property's first developed use, or back to 1940, whichever is earlier. Furthermore, records of historic use/conditions should be sought in intervals no less than approximately five years, unless the property conditions appear unchanged over a longer interval.

Objective	Met?	Detail	Significant Data Gap?
First developed use/date determined?	Yes	Residence circa 1939	No
Record sources at 5-year intervals back to 1940 or first developed use?	No	Records gaps between 1939 and 1946, 1953 and 1964, 1979 and 1985, 1989 and 1995 and 1996 and 2005; however, site conditions likely unchanged during these intervals.	No
All obvious prior uses identified?	Yes	See Section 4.2.8.	No

Please refer to Section 2.3 for additional discussion of data gaps and their significance to the findings of the assessment.

4.2.10 Historic Uses REC Discussion

The Property appears to have operated as a welding shop and a junkyard since circa 1949. There is the potential for soil contamination from heavy metals, TPH, PCBs, and VOCs due to past and current operation as a junkyard, this is considered to be a REC in connection with the Property.

4.3 Standard Environmental Record Sources

Hillmann obtained a regulatory database report, titled EDR Radius MapTM Report, from Environmental Data Resources of Shelton, CT. The report provided a search of standard environmental record sources in general accordance with the requirements of the ASTM E1527-13. Hillmann has reviewed the regulatory database report, and a summary of findings has been presented in the following tables and report sections. Hillmann has also reviewed the list of unmapped sites (a.k.a. "Orphan List" sites). Unmapped sites identified as falling within an applicable specific search distance or warranting discussion in the report, if any, have been included in the information presented below. Detailed descriptions of the meaning and significance of the regulatory databases can be found in the regulatory database report in Appendix E.

Regulatory Database	Search Distance	Property Listed?	Adj. Properties Listed?	Total Listings Within Search Distance
Fed. NPL/Proposed NPL	1-mile	No	No	0
Fed. Delisted NPL	½-mile	No	No	0
Fed. SEMS	½-mile	No	No	0
Fed. SEMS-ARCHIVE	½-mile	No	No	0
Fed. RCRA CORRACTS	1-mile	No	No	0
Fed. RCRA TSD	½-mile	No	No	0
Fed. RCRA LQG	Site & Adj.	No	No	
Fed. RCRA SQG	Site & Adj.	No	No	
Fed. RCRA CESQG	Site & Adj.	No	No	
Fed. ENG Control List	Site	No		
Fed. INST Control List	Site	No		
Fed. ERNS	Site	No		
State/Tribal Hazardous Waste Site	1-mile	No	No	4
State/Tribal Landfill/Solid Waste	½-mile	No	No	0

State/Tribal Leaking Storage Tanks	½-mile	No	No	8
State/Tribal Registered Storage Tanks	Site & Adj.	No	No	
State/Tribal Eng. Control List	Site	No		
State/Tribal Inst. Control List	Site	No		
State/Tribal Voluntary Cleanup Sites	½-mile	No	No	0
State/Tribal Brownfields	½-mile	No	No	0
Supplemental Regulatory Databases	Site & Adj.	Yes	No	

4.3.1 Property Listings

The following Property listings were identified:

San Diego Co. HMMD, FINDS, HAZNET – Frank's Welding Service, Inc. The San Diego Co. HMMD listing indicates permits for hazardous materials including waste oil, diesel, propane, and acetylene gas. A violation for lack of EPA id and training records unavailable is noted. The FINDS listing indicates that the site is on the State Master database. The HAZNET listing indicates that hazardous waste was generated and disposed of four times in 2000 from the Property.

4.3.2 Adjoining Property Listings

No listings for the adjoining properties were identified.

4.3.3 ASTM Search Distance Findings

The following is a summary of the findings of the regulatory database review with regard to sites identified as located within the ASTM specified search distance surrounding the Property. In order to keep this report informative and yet concise, Hillmann has provided a brief discussion of the listed site(s) for each database category that appears most likely to impact the Property based on distance, topography and/or case status. A copy of the full regulatory database report, including available details of all listed sites, is included in Appendix E.

Note that listings for the following databases, if identified, would be discussed above in Sections 4.3.1 and 4.3.2: Registered Storage Tanks, Federal RCRA Generators, Federal and State INST and ENG Controls, ERNS.)

Federal NPL: No NPL listings were identified within a one-mile radius of the Property.

Federal Delisted NPL: No DNPL listings were identified within a ½-mile radius of the Property.

Federal SEMS (formerly CERCLIS): No SEMS listings were identified within a ½-mile radius of the Property.

Federal SEMS-ARCHIVE (former CERC-NFRAP): No SEMS-ARCHIVE listings were identified within a ½-mile radius of the Property.

Federal RCRA-CORRACTS: No CORRACTS listings were identified within a one-mile radius of the Property.

Federal RCRA-TSD: No TSD listings were identified within a ½-mile radius of the Property.

State/Tribal Hazardous Waste Sites: Four (4) SHWS listings were identified within a one-mile radius of the Property on the EnviroStor database. The closest listing is described as Brotherton Plaza at 2250 S. Escondido Boulevard. This site is approximately 190 feet south-southwest and cross-gradient relative to the Property. The listing indicates a "Refer: 1248 Local Agency" status as of 03/07/2001. The site type is noted as Evaluation. Considering the status, this site is not considered to be a REC in connection with the Property. Due to status and/or distance, none of the other three listings represent a REC, either.

No SHWS listing was identified within a one-mile radius of the Property on the RESPONSE database.

State/Tribal Landfill/Solid Waste Disposal Sites: No SWF/LF listings were identified within a ½-mile radius of the Property.

State/Tribal Leaking Storage Tanks: Four (4) LUST listings were identified within a ½-mile radius of the Property. The closest listing is described as Blue Ribbon Investments Inc. at 2306 S. Escondido Boulevard. This site is approximately 445 feet south-southwest and cross-gradient relative to the Property. The listing indicates a status of "Open – Remediation" as of 03/02/1990. An aquifer was contaminated with gasoline at the address. A leak was first discovered during a tank closure procedure on 01/24/1990. Hillmann reviewed documents for the site on GeoTracker, a plume map indicated that the contaminant plume flowed generally towards the south. Considering the movement of the contaminant plume and distance from the Property, this listing is not considered to be a REC in connection with the Property. Due to distance, status, or hydraulic gradient, none of the other three listed facilities represent a REC to the Property.

Four (4) SLIC listings were identified within a ½-mile radius of the Property. The closest listing is described as Blue Ribbon Investments at 2306 S. Escondido Boulevard. The site is approximately 445 feet south-southwest and cross-gradient relative to the Property. The listing indicates a facility status of "Open Remediation" as of 03/02/1990. Hillmann reviewed documents regarding site cleanup operations from the RWQCB, indicating that there appears to be no contamination under the Property; therefore, this listing is not considered to be a REC in connection with the Property. Due to distance, status, or hydraulic gradient, none of the other three listed facilities represent a REC to the Property.

State/Tribal Voluntary Cleanup Sites: No VCP listings were identified within a ½-mile radius of the Property.

State/Tribal Brownfields: No BROWNFIELDS listings were identified within a ½-mile radius of the Property.

Review of the sites identified within the ASTM search parameters did not identify any nearby or surrounding area sites that are considered to be a REC in connection with the Property, unless as discussed otherwise previously in this section.

4.3.4 Tier I Vapor Encroachment Screening

Hillmann reviewed adjoining and vicinity database sites to identify potential off-site sources of subsurface vapor encroachment. This review was based upon the current ASTM "Standard Guide for Vapor Encroachment Screening on Property Involved in Real Estate Transactions" (ASTM E 2600-15); and also utilizing the "Methodology for Identifying the Area of Concern Around a Property Potentially Impacted by Vapor Migration from Nearby Contaminated Sources" (Buonicore, 2011-S-103-AWMA). Vicinity database sites pertaining to non-petroleum product releases within 1,760 feet of the Property in the up-gradient direction, 365 feet of the Property in the cross gradient direction and 100 feet of the Property in the down gradient direction; and vicinity database sites pertaining to petroleum product releases within 528 feet of the Property in the up-gradient direction, 165 feet of the Property in the cross gradient direction and 100 feet of the Property in the down gradient direction were reviewed to identify active contamination sites with the potential to affect subsurface vapor conditions at the subject property. The potential for vapor encroachment was considered in assessing whether or not a REC exists in connection with the Property when reviewing applicable sites within those distances.

The Property is currently and has historically been utilized as a scrapyard/junkyard. There is the potential for undocumented releases of petroleum products or VOCs as part of past operations, this is considered to be a REC in connection with the Property.

4.4 Additional Environmental Record Sources

4.4.1 Supplemental Database Listings

Hillmann reviewed the regulatory database report for listings on supplemental databases that were searched in addition to the Standard Environmental Record Sources. Any property or adjoining property listings on such databases, if identified, would be discussed in Section 4.3.1 and 4.3.2. None of the other supplemental database listings identified by the regulatory database report are considered to be a REC in connection with the Property.

4.4.2 Local Agency & Internet Research

Hillmann has submitted requests to local and municipal agencies for pertinent records pertaining to the Property, particularly with regard to potential environmental concerns such as petroleum storage tanks, storage and usage of hazardous substances and petroleum products, and/or known or suspected environmental contamination. Hillmann also conducted online research of government environmental regulatory databases where available, as well as a general cursory internet search of the Property address, for information indicative of a REC. The following table summarizes the findings of the research:

Source	Type of Request	Outcome
Environmental Protection Agency (EPA)	FOIA Request	Response not received prior to report issuance.

~ =:		
San Diego		Response indicated no records found.
Department of	FOIA	
Environmental Health	Request	
(CUPA)		
Department of Toxic	FOIA	Response not received prior to report issuance.
Substances Control	Request	
(DTSC)	Request	
Regional Water		Response not received prior to report issuance.
Quality Control Board	FOIA	
(RWQCB) – San	Request	
Diego Region (9)	1	
San Diego Air	EOLA	Response indicated no records found.
Pollution Control	FOIA	_
District	Request	
San Diego County		No information indicative of a REC was identified.
Geographical	On-line	
Information System	search	
(GIS)		
CA DTSC EnviroStor		The Property address was searched. No results for the Property were found.
database		
http://www.envirostor.	Internet	
dtsc.ca.gov/public/		
CA GeoTracker		The Property address was searched. No results for the Property were found.
database		The freperty damages was sentened. The results for the free free free free free free free fr
http://geotracker.water	Internet	
boards.ca.gov/		
USEPA Envirofacts		The Property address was searched. No results for the Property were found.
search	T44	
http://www.epa.gov/enviro/i	Internet	
ndex.html		
www.google.com	On-line	The Property address search returns results as a welding shop.
www.googie.com	search	
	On-line	Basic Property information such as parcel number, date of construction, and
www.realquest.com	search	building square footages were collected. Pertinent information, where
	search	obtained, is referenced in the appropriate sections of this report.
Other:	NA	

5.0 SITE RECONNAISSANCE

5.1 Methodology and Limiting Conditions

The site reconnaissance consisted of visual and/or physical observations of the Property and improvements, adjoining properties as viewed from the Property boundaries and the surrounding area based on visual observations from adjoining public thoroughfares. Building exteriors were observed at ground level, unless otherwise indicated. Where applicable, Hillmann accessed and observed representative areas of building interiors to the extent they were made safely accessible with the cooperation of the site escort.

Site Inspection Personnel:	Mr. Stephen Bartlett
Property Escort/Company:	Ms. Ann Etem/ Owner
Inspection Date:	October 17, 2018
Weather Conditions:	Clear, 70 degrees F

5.1.1 Significant Inaccessible Areas

Hillmann was unable to gain access to the residence at the time of the site visit. Due to it being a currently-occupied residence, this is not considered to be a data gap.

5.2 General Site Setting

5.2.1 Site and Vicinity Characteristics

The Property is approximately 2.74-acres in size and located on the east side of Escondido Boulevard between Sherman Way to the north and Brotherton Road to the south. The Property is developed with a welding shop, a junkyard, and a residence. The vicinity of the Property is improved primarily by commercial buildings and single-family residences.

5.2.2 Topographic Characteristics

The terrain of the Property appeared to be relatively flat. No water bodies or other significant topographic features were noted at the Property.

5.2.3 General Description of Structures

The Property is developed with one single story, slab on grade commercial building and one single story residence totaling approximately 2,000-ft². The buildings, were constructed between 1949 and 1979.

5.2.4 Sources of Heating and Cooling

The residence is heated via natural gas heating. The residence cooled via central air conditioning.

5.2.5 Potable Water Source/Sewage Disposal System

Potable water and sewer services are provided via the public utility.

5.2.6 Current Use(s) of the Property

The Property is currently occupied by Frank's Welding Services.

5.2.7 Past Use(s) of the Property

No obvious indication of past Property usage likely to have involved the use, treatment, storage, disposal or generation of hazardous substances or petroleum products was observed at the time of the site visit. Please refer to Section 4.2 for findings of historical site use research.

5.2.8 Current Use(s) of the Adjoining Properties

The following table describes the current uses of the adjoining properties:

Dir	Street Address	Description
N	2200, 2208 S. Escondido Blvd.	Residences
E	2235, 2215 Cranston Drive	Residences
S	2234 S. Escondido Boulevard	Levi's Tires, Motorsports Inc.
W	2228, 2222 Darby Street	Residences

No visual observations indicative of a potential environmental concern were noted on the adjoining properties.

5.2.9 Past Use(s) of the Adjoining Properties

No indication of past uses of the adjoining properties was noted at the time of the site visit. Please refer to Section 4.2 for the findings of historical site use research.

5.2.10 Current/Past Uses of Surrounding Area

The vicinity of the Property consists primarily of commercial buildings and residences. No indications of past Property uses that differ substantially from current conditions were observed at the time of the site visit.

5.3 Interior & Exterior Observations

5.3.1 Storage/Usage of Hazardous Substances and Petroleum Products

The following hazardous substances and petroleum products were observed to be stored and used by property occupants:

Occupant	Substance	Qty/Container Type	Storage Conditions
Frank's Welding	Various	10 <1-gallon containers	Mostly empty, no secondary
	lubricants		containment, no staining noted

5.3.2 Drums

No drums were observed at the Property.

5.3.3 Unidentified Substance Containers

No unidentified containers suspected of containing hazardous substances or petroleum products were noted on the Property.

5.3.4 Other Hazardous Substances/Petroleum Products

No other containers of hazardous substances or petroleum products were noted on the Property at the time of the site visit.

5.3.5 Bulk Petroleum/Hazardous Material Storage Tanks

The following storage tanks for bulk petroleum or hazardous material storage were identified or reported to be present; or are suspected to be present based on visual observations:

AST/ UST	Product	Capacity	Construction	Year Installed	Status	Location/Notes
(none)						

5.3.6 PCBs in Electrical/Hydraulic Equipment

No other electrical or hydraulic equipment suspected of containing PCBs was identified at the Property.

5.3.7 Odors

No strong, unusual or pungent odors were noted on the Property.

5.3.8 Pools of Liquid

No standing water or pools of liquid likely to contain hazardous substances or petroleum products were noted at the Property.

5.3.9 Interior Stains or Corrosion

De minimis staining was noted throughout the welding shop on the concrete floor. Likely from various lubricants used on the machines. Due to the fact that there are no floor drains and staining appeared limited, this is not considered to be a REC in connection with the Property.

5.3.10 Interior Drains/Sumps

No floor drains or sump pits were noted at the Property other than for storm water or sewage management.

5.3.11 Exterior Pits/Ponds/Lagoons

No evidence of exterior pits, ponds or lagoons was identified on the Property in connection with waste treatment or disposal.

5.3.12 Stained Soil, Pavement/Stressed Vegetation

No stained soil, pavement or stressed vegetation was observed at the Property.

5.3.13 On-Site Solid Waste Disposal/Fill Material

No evidence of any on-site solid waste dumping was noted at the Property.

A pile of fill was noted on the east/central portion of the Property. It appeared to be removed concrete and is not considered to be a REC in connection with the Property.

5.3.14 Wastewater

Sanitary sewage and storm water runoff generated on-site are discharged into municipal sewer systems. No other waste discharges were noted at the Property.

5.3.15 Septic Systems

No septic systems were noted on the Property.

5.3.16 Wells

No indication of a well was noted on the Property.

5.3.17 Railroad Spurs

No railroad spurs were noted on the Property at the time of the assessment.

6.0 INTERVIEWS

6.1 Interviews with Past and Present Owners and Occupants

Subject	Name/Affiliation	Summary
Property Owner / Representative	Ms. Ann Etem/Owner	Ms. Ann Etem was interviewed during the site inspection. Pertinent information, where obtained, is referenced in the appropriate sections of the report.
Property Occupants	Not applicable	Property occupants were not available for interview at the time of the assessment.
Past Owners, Occupants, Operators	Not applicable	Past owners/occupants of the Property were not available for interview at the time of the assessment.
Owners/Occupants of Adjoining or Nearby Properties	Not applicable	The Property was not an abandoned property with evidence of unauthorized uses or uncontrolled access; therefore, interviews with adjoining or nearby property owners or occupants were not conducted.

6.2 Interviews with State and/or Local Government Officials

Written and on-line requests for environmental records of the Property from State and Local governmental agencies are detailed in Section 4.4.2.

7.0 BUSINESS ENVIRONMENTAL RISKS

In accordance with the contract agreement for this assessment, Hillmann has performed cursory reviews of several potential Business Environmental Risks (also known as "Non-Scope Considerations"). The ASTM E1527-13 standard defines the term business environmental risk (BER) as, "a risk which can have a material environmental or environmentally-driven impact on the business associated with the current or planned use of a parcel of commercial real estate, not necessarily limited to those environmental issues required to be investigated in this practice."

7.1 Asbestos-Containing Material (ACM)

The contracted scope of work included a cursory visual screening of the accessed portions of buildings at the Property built prior to 1990 for suspect asbestos containing materials (ACM). The information provided in this section, where applicable, is limited to identification of potential suspect materials and their general condition. This is not intended to be a comprehensive survey for the presence of ACM, and no testing has been conducted.

Suspected ACM noted during a cursory visual screening included floor tile with associated mastics. Although not observed, possible ACM in the residence included sheetrock wall systems and floor tile with associated mastics. Roofing materials may contain asbestos. Additional types of suspect ACM may exist in enclosed areas or areas not accessed during the assessment. It is emphasized that this limited screening does not constitute a comprehensive asbestos survey of the premises and is meant only to provide a cursory evaluation regarding the potential presence of ACM at the Property.

7.2 Lead-Based Paint

The contracted scope of work included a cursory visual screening of the condition of painted surfaces in the accessed areas of residential buildings/units built prior to 1980. This is not intended to constitute a comprehensive survey for LBP or potential lead hazards, and no testing has been conducted.

In general, interior painted surfaces within the space were observed to be in fair condition.

7.3 Radon

Hillmann reviewed data compiled by the USEPA, as summarized by the regulatory database report, which indicated that the Property is located in an area with a low potential for radon concentrations that exceed current USEPA action guidelines. San Diego County is classified as a Zone 3 or 'low risk' area for radon.

7.4 Mold/Microbial Damage

As per the contracted scope of work, Hillmann conducted a cursory visual screening of the accessed areas of the building for evidence of significant damage to building materials and finishes as result of moisture intrusion and/or mold/microbial growth. Hillmann did not observe any evidence of significant problems with moisture intrusion or mold/microbial growth at the Property.

8.0 REFERENCES

ASTM E1527-13-Standard Practice for Environmental Site Assessments: Phase I Environmental Site Assessment Process; ASTM International, 2013

ASTM E12600-15-Standard Guide for Vapor Encroachment Screening on Property Involved in Real Estate Transaction, ASTM International, 2015

EDR Radius Map Report with GeoCheckTM, Environmental Data Resources, 2017

EDR City Directory Abstract Report, Environmental Data Resources, 2017

EDR Sanborn Map Report, Environmental Data Resources, 2017

www.historicaerials.com

Methodology for Identifying the Area of Concern Around a Property Potentially Impacted by Vapor Migration from Nearby Contaminated Sources; A. Buonicore, 2011

San Diego County's On-line Geographical Information System

9.0 APPENDICES

Appendix A	Site Diagram / Vicinity Map
Appendix B	Site Photographs
Appendix C	Questionnaires / User Provided Information
Appendix D	Historical Records Documentation
Appendix E	Regulatory Records Documentation
Appendix F	Other Documents
Appendix G	Project Personnel Qualifications

APPENDIX A SITE DIAGRAM / VICINITY MAP

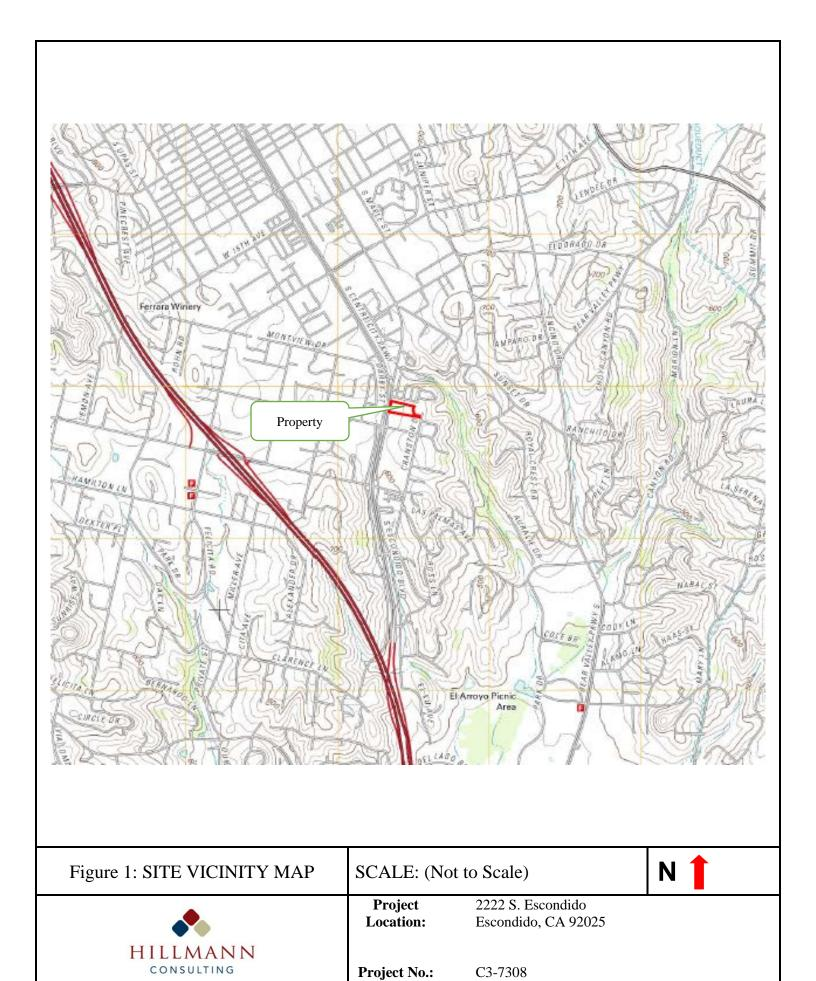




Figure 2: SITE DIAGRAM

SCALE: (Not to Scale)

Project 2222 S. Escondido Escondido, CA 92025

HILLMANN
CONSULTING

Project No.: C3-7308

APPENDIX B SITE PHOTOGRAPHS

PHOTO LOG

2222 S. Escondido Boulevard Escondido, CA 92025 C3-7308



View of the welding shop



View of welding shop lubricants



View of staining inside welding shop



View of scrapyard facing south



View of Property facing east



View of Property facing west

PHOTO LOG

2222 S. Escondido Boulevard Escondido, CA 92025 C3-7308



View of fill pile on western side



View of adjoining properties to the west



View of adjoining properties to the south

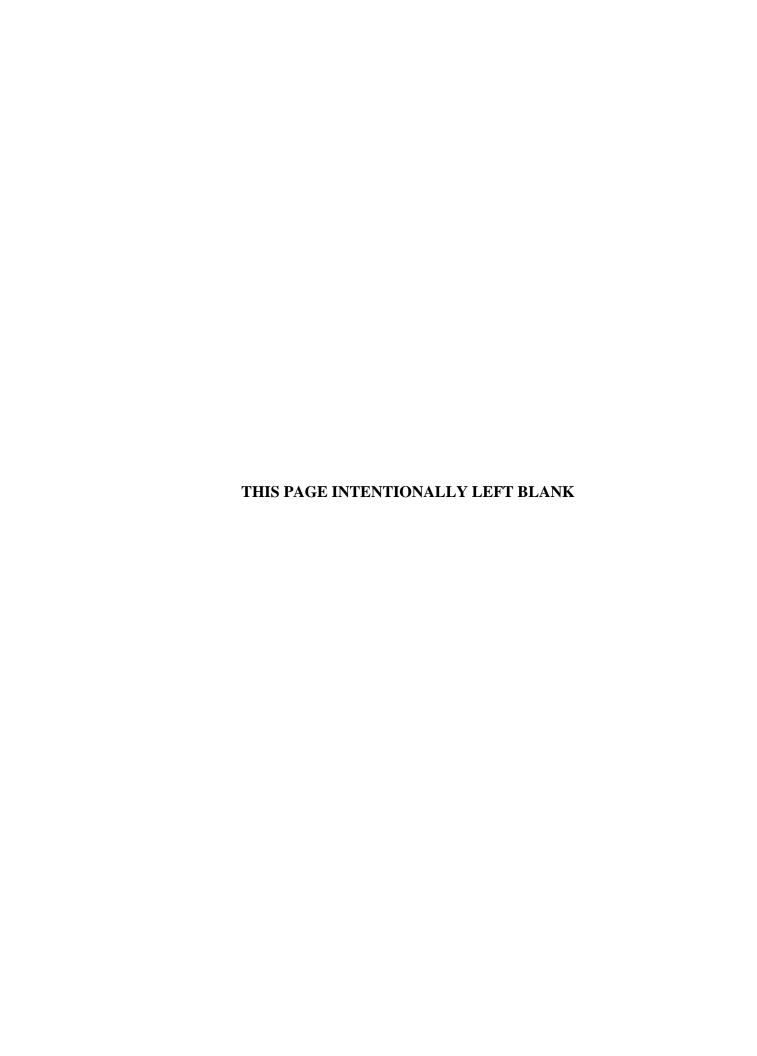


View of adjoining properties to the west



View of adjoining properties to the north

APPENDIX C QUESTIONNAIRES/USER PROVIDED INFORMATION



APPENDIX D HISTORICAL RECORDS DOCUMENTATION

2222 S. Escondido Blvd

2222 S. Escondido Blvd Escondido, CA 92025

Inquiry Number: 5442079.8

October 03, 2018

The EDR Aerial Photo Decade Package



EDR Aerial Photo Decade Package

10/03/18

Site Name: Client Name:

2222 S. Escondido Blvd Hillmann Environmental Co.
2222 S. Escondido Blvd 1745 W Orangewood Avenue
Escondido, CA 92025 Orange, CA 92868-0000
EDR Inquiry # 5442079.8 Contact: Kristine Savona



Environmental Data Resources, Inc. (EDR) Aerial Photo Decade Package is a screening tool designed to assist environmental professionals in evaluating potential liability on a target property resulting from past activities. EDR's professional researchers provide digitally reproduced historical aerial photographs, and when available, provide one photo per decade.

Search Results:

<u>Year</u>	<u>Scale</u>	<u>Details</u>	Source
2016	1"=500'	Flight Year: 2016	USDA/NAIP
2012	1"=500'	Flight Year: 2012	USDA/NAIP
2009	1"=500'	Flight Year: 2009	USDA/NAIP
2005	1"=500'	Flight Year: 2005	USDA/NAIP
1995	1"=500'	Acquisition Date: October 02, 1995	USGS/DOQQ
1989	1"=500'	Flight Date: August 15, 1989	USDA
1985	1"=500'	Flight Date: February 24, 1985	USDA
1979	1"=500'	Flight Date: January 27, 1979	EDR Proprietary Landiscor
1970	1"=500'	Flight Date: March 06, 1970	EDR Proprietary Landiscor
1967	1"=500'	Flight Date: May 07, 1967	USGS
1964	1"=500'	Flight Date: April 09, 1964	USDA
1953	1"=500'	Flight Date: April 14, 1953	USDA
1949	1"=500'	Flight Date: July 14, 1949	USDA
1946	1"=500'	Flight Date: December 30, 1946	USGS
1939	1"=500'	Flight Date: July 07, 1939	USDA

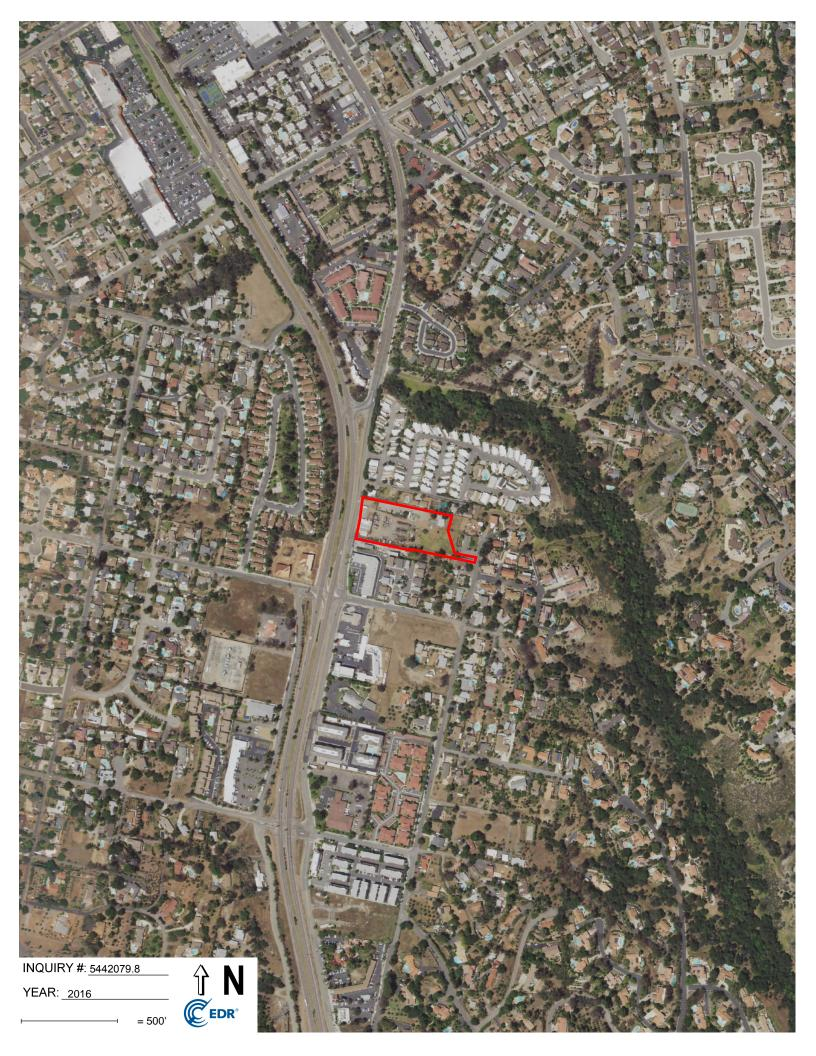
When delivered electronically by EDR, the aerial photo images included with this report are for ONE TIME USE ONLY. Further reproduction of these aerial photo images is prohibited without permission from EDR. For more information contact your EDR Account Executive.

Disclaimer - Copyright and Trademark Notice

This Report contains certain information obtained from a variety of public and other sources reasonably available to Environmental Data Resources, Inc. It cannot be concluded from this Report that coverage information for the target and surrounding properties does not exist from other sources. NO WARRANTY EXPRESSED OR IMPLIED, IS MADE WHATSOEVER IN CONNECTION WITH THIS REPORT. ENVIRONMENTAL DATA RESOURCES, INC. SPECIFICALLY DISCLAIMS THE MAKING OF ANY SUCH WARRANTIES, INCLUDING WITHOUT LIMITATION, MERCHANTABILITY OR FITNESS FOR A PARTICULAR USE OR PURPOSE. ALL RISK IS ASSUMED BY THE USER. IN NO EVENT SHALL ENVIRONMENTAL DATA RESOURCES, INC. BE LIABLE TO ANYONE, WHETHER ARISING OUT OF ERRORS OR OMISSIONS, NEGLIGENCE, ACCIDENT OR ANY OTHER CAUSE, FOR ANY LOSS OF DAMAGE, INCLUDING, WITHOUT LIMITATION, SPECIAL, INCIDENTAL, CONSEQUENTIAL, OR EXEMPLARY DAMAGES. ANY LIABILITY ON THE PART OF ENVIRONMENTAL DATA RESOURCES, INC. IS STRICTLY LIMITED TO A REFUND OF THE AMOUNT PAID FOR THIS REPORT. Purchaser accepts this Report "AS IS". Any analyses, estimates, ratings, environmental risk levels or risk codes provided in this Report are provided for illustrative purposes only, and are not intended to provide, nor should they be interpreted as providing any facts regarding, or prediction or forecast of, any environmental risk for any property. Only a Phase I Environmental Site Assessment performed by an environmental professional can provide information regarding the environmental risk for any property. Additionally, the information provided in this Report is not to be construed as legal advice.

Copyright 2018 by Environmental Data Resources, Inc. All rights reserved. Reproduction in any media or format, in whole or in part, of any report or map of Environmental Data Resources, Inc., or its affiliates, is prohibited without prior written permission.


EDR and its logos (including Sanborn and Sanborn Map) are trademarks of Environmental Data Resources, Inc. or its affiliates. All other trademarks used herein are the property of their respective owners.




































2222 S. Escondido Blvd

2222 S. Escondido Blvd Escondido, CA 92025

Inquiry Number: 5442079.5

October 03, 2018

The EDR-City Directory Abstract



TABLE OF CONTENTS

SECTION

Executive Summary

Findings

City Directory Images

Thank you for your business.Please contact EDR at 1-800-352-0050 with any questions or comments.

Disclaimer - Copyright and Trademark Notice

This Report contains certain information obtained from a variety of public and other sources reasonably available to Environmental Data Resources, Inc. It cannot be concluded from this Report that coverage information for the target and surrounding properties does not exist from other sources. NO WARRANTY EXPRESSED OR IMPLIED, IS MADE WHATSOEVER IN CONNECTION WITH THIS REPORT. ENVIRONMENTAL DATA RESOURCES, INC. SPECIFICALLY DISCLAIMS THE MAKING OF ANY SUCH WARRANTIES, INCLUDING WITHOUT LIMITATION, MERCHANTABILITY OR FITNESS FOR A PARTICULAR USE OR PURPOSE. ALL RISK IS ASSUMED BY THE USER. IN NO EVENT SHALL ENVIRONMENTAL DATA RESOURCES, INC. BE LIABLE TO ANYONE, WHETHER ARISING OUT OF ERRORS OR OMISSIONS, NEGLIGENCE, ACCIDENT OR ANY OTHER CAUSE, FOR ANY LOSS OR DAMAGE, INCLUDING. WITHOUT LIMITATION, SPECIAL, INCIDENTAL, CONSEQUENTIAL, OR EXEMPLARY DAMAGES. ANY LIABILITY ON THE PART OF ENVIRONMENTAL DATA RESOURCES, INC. IS STRICTLY LIMITED TO A REFUND OF THE AMOUNT PAID FOR THIS REPORT. Purchaser accepts this Report "AS IS". Any analyses, estimates, ratings, environmental risk levels or risk codes provided in this Report are provided for illustrative purposes only, and are not intended to provide, nor should they be interpreted as providing any facts regarding, or prediction orforecast of, any environmental risk for any property. Only a Phase I Environmental Site Assessment performed by an environmental professional can provide information regarding the environmental risk for any property. Additionally, the information provided in this Report is not to be construed as legal advice.

Copyright 2017 by Environmental Data Resources, Inc. All rights reserved. Reproduction in any media or format, in whole or in part, of any report or map of Environmental Data Resources, Inc. or its affiliates is prohibited without prior written permission.

EDR and its logos (including Sanborn and Sanborn Map) are trademarks of Environmental Data Resources, Inc. or its affiliates. All other trademarks used herein are the property of their respective owners.

EXECUTIVE SUMMARY

DESCRIPTION

Environmental Data Resources, Inc.'s (EDR) City Directory Abstract is a screening tool designed to assist environmental professionals in evaluating potential liability on a target property resulting from past activities. EDR's City Directory Abstract includes a search and abstract of available city directory data. For each address, the directory lists the name of the corresponding occupant at five year intervals.

Business directories including city, cross reference and telephone directories were reviewed, if available, at approximately five year intervals for the years spanning 1903 through 2014. This report compiles information gathered in this review by geocoding the latitude and longitude of properties identified and gathering information about properties within 660 feet of the target property.

A summary of the information obtained is provided in the text of this report.

RECORD SOURCES

EDR's Digital Archive combines historical directory listings from sources such as Cole Information and Dun & Bradstreet. These standard sources of property information complement and enhance each other to provide a more comprehensive report.

EDR is licensed to reproduce certain City Directory works by the copyright holders of those works. The purchaser of this EDR City Directory Report may include it in report(s) delivered to a customer. Reproduction of City Directories without permission of the publisher or licensed vendor may be a violation of copyright.



RESEARCH SUMMARY

The following research sources were consulted in the preparation of this report. An "X" indicates where information was identified in the source and provided in this report.

<u>Year</u>	<u>Source</u>	<u>TP</u>	<u>Adjoining</u>	Text Abstract	Source Image
2014	EDR Digital Archive	-	Χ	X	-
2010	EDR Digital Archive	-	X	X	-
2006	Haines Company, Inc.	-	X	X	-
	Haines Company, Inc.	-	X	X	X
	Haines Company, Inc.	Χ	X	X	X
2000	Haines Company, Inc.	-	X	X	-
	Haines Company, Inc.	Χ	X	X	-
1995	PACIFIC BELL WHITE PAGES	-	X	X	-
1992	PACIFIC BELL WHITE PAGES	-	X	X	-
1991	PACIFIC BELL WHITE PAGES	-	X	X	-
1989	Pacific Bell	-	-	-	-
1985	PACIFIC BELL WHITE PAGES	-	X	X	-

EXECUTIVE SUMMARY

<u>Year</u>	Source	<u>TP</u>	<u>Adjoining</u>	Text Abstract	Source Image
1985	PACIFIC BELL WHITE PAGES	X	X	X	-
1984	R. L. Polk & Co.	-	-	-	-
1980	Pacific Telephone	=	X	Χ	-
	Pacific Telephone	Χ	X	X	-
1976	Luskey Blue Book	-	X	Χ	-
1975	R. L. Polk Co.	-	-	-	-
1971	Community Directory Co.	-	X	X	-
1970	John M. Ducy	-	-	-	-
1966	R. L. Polk Co.	-	-	-	-
1965	Community Directory Co.	-	X	X	-
1962	Community Directory Co.	-	X	X	-
1961	R. L. Polk & Co.	-	-	-	-
1960	The Pacific Telephone Telegraph Co.	-	-	-	-
1956	R. L. Polk & Co.	-	-	-	-
1955	R. L. Polk & Co.	-	-	-	-
1952	R. L. Polk & Co. of California	-	-	-	-
1950	The Pacific Telephone & Telegraph Co.	-	-	-	-
1948	San Diego Directory Co.	-	-	-	-
1945	San Diego Directory Co.	-	-	-	-
1943	San Diego Directory Co.	-	-	-	-
1940	San Diego Directory Co.	-	-	-	-
1938	San Diego Directory Co.	-	-	-	-
1933	San Diego Directory Co.	-	-	-	-
1927	San Diego Directory Co.	-	-	-	-
1921	San Diego Directory Co. Inc.	-	-	-	-
1907	San Diego Directory Co.	-	-	-	-
1903	San Diego Directory Co.	-	-	-	-

EXECUTIVE SUMMARY

SELECTED ADDRESSES

The following addresses were selected by the client, for EDR to research. An "X" indicates where information was identified.

<u>Address</u>	<u>Type</u>	<u>Findings</u>
2234 S Escondido Blvd	Client Entered	X

TARGET PROPERTY INFORMATION

ADDRESS

2222 S. Escondido Blvd Escondido, CA 92025

FINDINGS DETAIL

Target Property research detail.

ESCONDIDO BL S

2222 ESCONDIDO BL S

<u>Year</u> <u>Uses</u> <u>Source</u>

1980 Morgan Jim Pacific Telephone

ESCONDIDO BLVD S

2222 ESCONDIDO BLVD S

<u>Year</u> <u>Uses</u> <u>Source</u>

2000 XXXX Haines Company, Inc.

S ESCONDIDO BLVD

2222 S ESCONDIDO BLVD

<u>Year</u>	<u>Uses</u>	<u>Source</u>	
2006	JAGO Robert	Haines Company, Inc.	Image pg. A1
1985	RIPPERGER ANTHONY JAY & BARBARA	PACIFIC BELL WHITE PAGES	

ADJOINING PROPERTY DETAIL

The following Adjoining Property addresses were researched for this report. Detailed findings are provided for each address.

5ACACIA AVE

4 5ACACIA AVE

1992 Bonhag S PACIFIC BELL WHITE PAGES

ACACIA AVE

2 ACACIA AVE

<u>Year</u>	<u>Uses</u>	Source
1995	TELLEZ A	PACIFIC BELL WHITE PAGES
1991	Wildow Ernest O CS chr sci pr	PACIFIC BELL WHITE PAGES

ACACIA LN

1 ACACIA LN

<u>Year</u>	<u>Uses</u>	<u>Source</u>
2000	XXXX	Haines Company, Inc.
1985	RICE LAIRD & BARBARA	PACIFIC BELL WHITE PAGES
	BELL FRIEDA	PACIFIC BELL WHITE PAGES
1965	LIMA FRANK (CARYL G) H	Community Directory Co.

2 ACACIA LN

<u>Year</u>	<u>Uses</u>	<u>Source</u>	
2006	XXXX	Haines Company, Inc.	Image pg. A2
2000	MEJIA Jaime	Haines Company, Inc.	
1980	Brown Hoyt M	Pacific Telephone	
1976	Brown Hoyt M Florence	Luskey Blue Book	
1971	Brown Hoyt M Florence h	Community Directory Co.	

3 ACACIA LN

<u>Year</u>	<u>Uses</u>	Source	
2006	RATEGH Ahmad	Haines Company, Inc.	Image pg. A2
2000	LIVASY Bernard L	Haines Company, Inc.	
1995	LIVASY BERNARD L	PACIFIC BELL WHITE PAGES	
1991	Livasy Bernard L	PACIFIC BELL WHITE PAGES	

1991 Live In Maids Agency			_
1980 Bernard D J Luskey Blue Book 1971 Bernard Delore J Lola A h Community Directory Co. 4 ACACIA LN Year Uses 2000 DEJONG Glenn Haines Company, Inc. 1985 LEWIS B W PACIFIC BELL WHITE PAGE 1980 Lewis B W Pacific Telephone 1971 Harshbarger Earle L Hazel h Community Directory Co. 5 ACACIA LN Year Uses 1985 BINFORD KEITH PACIFIC BELL WHITE PAGE 1976 Brown Melvin W Charlotte Luskey Blue Book 1971 Clark Chester A Iona M h Community Directory Co. 6 ACACIA LN Year Uses 2000 XXXX Haines Company, Inc. 1980 Worret Edw Sr 1976 Chambers Edward H Luskey Blue Book 1971 Chambers Edw H Florence h Community Directory Co. 7 ACACIA LN Year Uses 2000 LANGSTON James H Haines Company, Inc. 1971 Trisler Frank K Goldie h Community Directory Co. 8 ACACIA LN Year Uses 2000 XXXX Haines Company, Inc. 2000 CANGSTON James H Haines Company, Inc. 2001 COmmunity Directory Co. 8 ACACIA LN Year Uses 2000 XXXX Haines Company, Inc. 2001 COmmunity Directory Co. 2002 COMMUNITY Directory Co. 2003 COMMUNITY Directory Co. 2004 COMMUNITY Directory Co. 2006 Community Directory Co. 2007 COMMUNITY Directory Co. 2008 COMMUNITY Directory Co. 2009 COMMUNITY Directory Co.	<u>Year</u>	<u>Uses</u>	<u>Source</u>
1976 Bernard DJ 1971 Bernard Delore J Lola A h ACACIA LN Year Uses Source 2000 DEJONG Glenn Haines Company, Inc. 1985 LEWIS B W PACIFIC BELL WHITE PAGE 1980 Lewis B W Pacific Telephone 1971 Harshbarger Earle L Hazel h Community Directory Co. 5 ACACIA LN Year Uses Source 1985 BINFORD KEITH PACIFIC BELL WHITE PAGE 1976 Brown Melvin W Charlotte Luskey Blue Book 1971 Clark Chester A Iona M h Community Directory Co. 6 ACACIA LN Year Uses Source 2000 XXXX Haines Company, Inc. 1980 Worret Edw Sr Pacific Telephone 1976 Chambers Edward H Luskey Blue Book 1971 Chambers Edward H Luskey Blue Book 1971 Chambers Edward H Community Directory Co. 7 ACACIA LN Year Uses Source 2000 LANGSTON James H Haines Company, Inc. 1971 Trisler Frank K Goldie h Community Directory Co. 8 ACACIA LN Year Uses Source 2000 XXXX Haines Company, Inc. 2001 Community Directory Co. 9 ACACIA LN Year Uses Source 2000 XXXX Haines Company, Inc. 2001 Community Directory Co. 9 ACACIA LN Year Uses Source 2000 XXXX Haines Company, Inc. 2001 Community Directory Co. 9 ACACIA LN Year Uses Source 2000 XXXX Haines Company, Inc. 2001 Community Directory Co. 9 ACACIA LN Year Uses Source 2000 XXXX Haines Company, Inc. 2001 Community Directory Co. 2002 Community Directory Co. 2003 Community Directory Co. 2004 Community Directory Co. 2005 Community Directory Co. 2006 Community Directory Co. 2007 Community Directory Co. 2008 Community Directory Co. 2009 Community Directory Co.	1991	Live In Maids Agency	PACIFIC BELL WHITE PAGES
1971 Bernard Delore J Lola A h 4 ACACIA LN Year Uses 2000 DEJONG Glenn 1985 LEWIS B W 1980 Lewis B W 1971 Harshbarger Earle L Hazel h 5 ACACIA LN Year Uses 1985 BINFORD KEITH 1976 Brown Melvin W Charlotte 1971 Clark Chester A Iona M h 6 ACACIA LN Year Uses 2000 XXXX 1980 Worret Edw Sr 1971 Chambers Edward H 1971 Trisler Frank K Goldie h 1971 Community Directory Co. 8 ACACIA LN Year Uses 2000 XXXX 1991 Van Over Clara W 19 ACACIA LN Year Uses 2000 XXXX 1991 Van Over Clara W 2001 PACIFIC BELL WHITE PAGE 2000 XXXX 2000 X	1980	Bernard D J	Pacific Telephone
4 ACACIA LN Year Uses 2000 DEJONG Glenn Haines Company, Inc. 1985 LEWIS B W PACIFIC BELL WHITE PAGE 1980 Lewis B W Pacific Telephone 1971 Harshbarger Earle L Hazel h Community Directory Co. 5 ACACIA LN Year Uses 1985 BINFORD KEITH PACIFIC BELL WHITE PAGE 1976 Brown Melvin W Charlotte Luskey Blue Book 1971 Clark Chester A Iona M h Community Directory Co. 6 ACACIA LN Year Uses 2000 XXXX Haines Company, Inc. 1980 Worret Edw Sr Pacific Telephone 1976 Chambers Edward H Luskey Blue Book 1971 Chambers Edward H Luskey Blue Book 1971 Chambers Edw H Florence h Community Directory Co. 7 ACACIA LN Year Uses 2000 LANGSTON James H Haines Company, Inc. 1971 Trisler Frank K Goldie h Community Directory Co. 8 ACACIA LN Year Uses 2000 XXXX Haines Company, Inc. 2000 CANGSTON James H Community Directory Co. 8 ACACIA LN Year Uses 2000 XXXX Haines Company, Inc. 2000 XXXX Haines Company, Inc. 2000 CANGSTON James H Community Directory Co. 8 ACACIA LN Year Uses 2000 XXXX Haines Company, Inc. 2001 XXXX Haines Company, Inc. 2000 XXXX Haines Company, Inc. 2001 XXXX Haines Company, Inc. 2001 XXXX Haines Company, Inc. 2002 XXXX Haines Company, Inc. 2003 XXXX Haines Company, Inc. 2004 XXXX Haines Company, Inc. 2006 XXXX Haines Company, Inc. 2007 XXXX Haines Company, Inc. 2008 XXXX Haines Company, Inc. 2009 XXXX Haines Company, Inc. 2000 XXXX Haines Company, In	1976	Bernard DJ	Luskey Blue Book
Year Uses Source 2000 DEJONG Glenn Haines Company, Inc. 1985 LEWIS B W PACIFIC BELL WHITE PAGE 1980 Lewis B W Pacific Telephone 1971 Harshbarger Earle L Hazel h Community Directory Co. 5 ACACIA LN Year Uses 1985 BINFORD KEITH PACIFIC BELL WHITE PAGE 1976 Brown Melvin W Charlotte Luskey Blue Book 1971 Clark Chester A Iona M h Community Directory Co. 6 ACACIA LN Year Uses 2000 XXXX Haines Company, Inc. 1976 Chambers Edward H Luskey Blue Book 1971 Chambers Edw H Florence h Community Directory Co. 7 ACACIA LN Year Uses 2000 LANGSTON James H Haines Company, Inc. 1971 Trisler Frank K Goldie h Community Directory Co. 8 ACACIA LN Year Uses 2000 XXXX Haines Company, Inc. 1991 Van Over Clara W PACIFIC BELL WHITE PAGE <td>1971</td> <td>Bernard Delore J Lola A h</td> <td>Community Directory Co.</td>	1971	Bernard Delore J Lola A h	Community Directory Co.
2000 DEJONG Glenn Haines Company, Inc. 1985 LEWIS B W PACIFIC BELL WHITE PAGE 1980 Lewis B W Pacific Telephone 1971 Harshbarger Earle L Hazel h Community Directory Co. 5 ACACIA LN Year Uses SOurce 1985 BINFORD KEITH PACIFIC BELL WHITE PAGE 1976 Brown Melvin W Charlotte Luskey Blue Book 1971 Clark Chester A Iona M h Community Directory Co. 6 ACACIA LN Year Uses Source 2000 XXXX Haines Company, Inc. 1980 Worret Edw Sr Pacific Telephone 1976 Chambers Edward H Luskey Blue Book 1971 Chambers Edw H Florence h Community Directory Co. 7 ACACIA LN Year Uses Source 2000 LANGSTON James H Haines Company, Inc. 1971 Trisler Frank K Goldie h Community Directory Co. 8 ACACIA LN Year Uses Source 2000 XXXX Haines Company, Inc. 2000 Community Directory Co. 9 ACACIA LN Year Uses Source 1991 Van Over Clara W PACIFIC BELL WHITE PAGE 1991 Van Over Clara W PACIFIC BELL WHITE PAGE 1971 Rartibaud Siimon J Francesca h Rt Community Directory Co.	4 ACACI	A LN	
1985 LEWIS B W 1980 Lewis B W 1971 Harshbarger Earle L Hazel h 5 ACACIA LN Year Uses 1985 BINFORD KEITH 1976 Brown Melvin W Charlotte 1971 Clark Chester A Iona M h 6 ACACIA LN Year Uses 2000 XXXX Haines Company, Inc. 1980 Worret Edw Sr 1971 Chambers Edward H 1971 Chambers Edw H Florence h 7 ACACIA LN Year Uses 2000 LANGSTON James H 1971 Trisler Frank K Goldie h 8 ACACIA LN Year Uses 2000 XXXX Haines Company, Inc. 2000 Community Directory Co. 8 ACACIA LN Year Uses 2000 LANGSTON James H 1971 Trisler Frank K Goldie h 8 ACACIA LN Year Uses 2000 XXXX Haines Company, Inc. 2000 Community Directory Co. 8 ACACIA LN Year Uses 2000 LANGSTON James H 1971 Trisler Frank K Goldie h 8 ACACIA LN Year Uses 2000 XXXX Haines Company, Inc.	<u>Year</u>	<u>Uses</u>	Source
1980 Lewis B W Pacific Telephone 1971 Harshbarger Earle L Hazel h Community Directory Co. 5 ACACIA LN Year Uses 1985 BINFORD KEITH PACIFIC BELL WHITE PAGE 1976 Brown Melvin W Charlotte Luskey Blue Book 1971 Clark Chester A Iona M h Community Directory Co. 6 ACACIA LN Year Uses 2000 XXXX Haines Company, Inc. 1980 Worret Edw Sr Pacific Telephone 1976 Chambers Edward H Luskey Blue Book 1971 Chambers Edw H Florence h Community Directory Co. 7 ACACIA LN Year Uses 2000 LANGSTON James H Haines Company, Inc. 1971 Trisler Frank K Goldie h Community Directory Co. 8 ACACIA LN Year Uses 2000 XXXX Haines Company, Inc. 1971 Trisler Frank K Goldie h Community Directory Co. 9 ACACIA LN Year Uses 2000 XXXX Haines Company, Inc. 2001 XXXX Haines Company, Inc. 2001 XXXX Haines Company, Inc. 2002 XXXX Haines Company, Inc. 2003 XXXX Haines Company, Inc. 2004 XXXX Haines Company, Inc. 2006 XXXX Haines Company, Inc. 2007 XXXX Haines Company, Inc. 2008 XXXX Haines Company, Inc. 2009 XXXX Haines Company, Inc. 2000 XXXX Hain	2000	DEJONG Glenn	Haines Company, Inc.
1971 Harshbarger Earle L Hazel h 5 ACACIA LN Year Uses 1985 BINFORD KEITH 1976 Brown Melvin W Charlotte 1971 Clark Chester A Iona M h 6 ACACIA LN Year Uses 2000 XXXX 1980 Worret Edw Sr 1971 Chambers Edward H 1971 Chambers Edw H Florence h 7 ACACIA LN Year Uses 2000 LANGSTON James H 1971 Trisler Frank K Goldie h 8 ACACIA LN Year Uses 2000 XXXX Haines Company, Inc. Community Directory Co. 7 ACACIA LN Year Uses 2000 LANGSTON James H 1971 Trisler Frank K Goldie h 8 ACACIA LN Year Uses 2000 XXXX Haines Company, Inc. Community Directory Co. 8 ACACIA LN Year Uses 2000 XXXX 1991 Van Over Clara W PACIFIC BELL WHITE PAGE Source 1971 Rartibaud Siimon J Francesca h Rt Riamclow Ma Ix Ma Nrip hi Community Directory Co.	1985	LEWIS B W	PACIFIC BELL WHITE PAGES
5 ACACIA LN Year Uses 1985 BINFORD KEITH PACIFIC BELL WHITE PAGE 1976 Brown Melvin W Charlotte Luskey Blue Book 1971 Clark Chester A Iona M h Community Directory Co. 6 ACACIA LN Year Uses 2000 XXXX Haines Company, Inc. 1980 Worret Edw Sr Pacific Telephone 1976 Chambers Edward H Luskey Blue Book 1971 Chambers Edw H Florence h Community Directory Co. 7 ACACIA LN Year Uses 2000 LANGSTON James H Haines Company, Inc. 1971 Trisler Frank K Goldie h Community Directory Co. 8 ACACIA LN Year Uses 2000 XXXX Haines Company, Inc. 2000 LANGSTON James H Haines Company, Inc. 2000 LANGSTON James H Haines Company, Inc. 2000 LANGSTON James H Page 2000 XXXX Haines Company, Inc. 2000 XXX Haines Company, Inc. 2000 XXXX	1980	Lewis B W	Pacific Telephone
Year Uses Source 1985 BINFORD KEITH PACIFIC BELL WHITE PAGE 1976 Brown Melvin W Charlotte Luskey Blue Book 1971 Clark Chester A Iona M h Community Directory Co. 6 ACACIA LN Year Uses Source 2000 XXXX Haines Company, Inc. 1980 Worret Edw Sr Pacific Telephone 1976 Chambers Edward H Luskey Blue Book 1971 Chambers Edw H Florence h Community Directory Co. 7 ACACIA LN Year Uses Source 2000 LANGSTON James H Haines Company, Inc. 1971 Trisler Frank K Goldie h Source 2000 XXXX Haines Company, Inc. 9 ACACIA LN Year Uses Source 1971 Rartibaud Siimon J Francesca h Rt Community Directory Co. 1971 Rartibaud Siimon J Francesca h Rt Communit	1971	Harshbarger Earle L Hazel h	Community Directory Co.
1985 BINFORD KEITH 1976 Brown Melvin W Charlotte 1971 Clark Chester A Iona M h Community Directory Co. 6 ACACIA LN Year Uses 2000 XXXX Haines Company, Inc. 1980 Worret Edw Sr 1976 Chambers Edward H 1971 Chambers Edw H Florence h Community Directory Co. 7 ACACIA LN Year Uses 2000 LANGSTON James H 1971 Trisler Frank K Goldie h ACACIA LN Year Uses 2000 XXXX Haines Company, Inc. 2000 CARCIA LN Year Uses 2000 LANGSTON James H 2000 COMMUNITY Directory Co. 8 ACACIA LN Year Uses 2000 XXXX Haines Company, Inc. 2000 COMMUNITY DIRECTORY CO. 8 ACACIA LN Year Uses 2000 XXXX Haines Company, Inc. 2000 XXXX Haines C	5 ACACI	A LN	
1976 Brown Melvin W Charlotte 1971 Clark Chester A Iona M h Community Directory Co. 6 ACACIA LN Year Uses 2000 XXXX Haines Company, Inc. 1980 Worret Edw Sr 1976 Chambers Edward H Luskey Blue Book 1971 Chambers Edw H Florence h Community Directory Co. 7 ACACIA LN Year Uses 2000 LANGSTON James H Haines Company, Inc. 1971 Trisler Frank K Goldie h Community Directory Co. 8 ACACIA LN Year Uses 2000 XXXX Haines Company, Inc. Community Directory Co. 8 ACACIA LN Year Uses 2000 XXXX Haines Company, Inc. PACIFIC BELL WHITE PAGE 9 ACACIA LN Year Uses 1971 Rartibaud Siimon J Francesca h Rt Riamclow Ma Ix Ma Nrip hi Community Directory Co.	<u>Year</u>	<u>Uses</u>	<u>Source</u>
1971 Clark Chester A Iona M h Community Directory Co. 6 ACACIA LN Year Uses 2000 XXXX Haines Company, Inc. 1980 Worret Edw Sr Pacific Telephone 1976 Chambers Edward H Luskey Blue Book 1971 Chambers Edw H Florence h Community Directory Co. 7 ACACIA LN Year Uses 2000 LANGSTON James H Haines Company, Inc. 1971 Trisler Frank K Goldie h Community Directory Co. 8 ACACIA LN Year Uses 2000 XXXX Haines Company, Inc. 2000 XXXX Haines Company, Inc. 1991 Van Over Clara W PACIFIC BELL WHITE PAGE 9 ACACIA LN Year Uses 1971 Rartibaud Siimon J Francesca h Rt Community Directory Co. 2000 Community Directory Co.	1985	BINFORD KEITH	PACIFIC BELL WHITE PAGES
Fear Uses 2000 XXXX Haines Company, Inc. 1980 Worret Edw Sr Pacific Telephone 1976 Chambers Edward H Luskey Blue Book 1971 Chambers Edw H Florence h Community Directory Co. 7 ACACIA LN Year Uses 2000 LANGSTON James H Haines Company, Inc. 1971 Trisler Frank K Goldie h Community Directory Co. 8 ACACIA LN Year Uses 2000 XXXX Haines Company, Inc. 2000 XXXX Haines Company, Inc. 1991 Van Over Clara W PACIFIC BELL WHITE PAGE 9 ACACIA LN Year Uses 1971 Rartibaud Siimon J Francesca h Rt Community Directory Co. 2000 Community Directory Co.	1976	Brown Melvin W Charlotte	Luskey Blue Book
YearUsesSource2000XXXXHaines Company, Inc.1980Worret Edw SrPacific Telephone1976Chambers Edward HLuskey Blue Book1971Chambers Edw H Florence hCommunity Directory Co.7 ACACIA LNYearUsesSource2000LANGSTON James HHaines Company, Inc.1971Trisler Frank K Goldie hCommunity Directory Co.8 ACACIA LNYearUsesSource2000XXXXHaines Company, Inc.1991Van Over Clara WPACIFIC BELL WHITE PAGE9 ACACIA LNYearUsesSource1971Rartibaud Siimon J Francesca h Rt Riamclow Ma Ix Ma Nrip hiCommunity Directory Co.	1971	Clark Chester A lona M h	Community Directory Co.
2000 XXXX Haines Company, Inc. 1980 Worret Edw Sr Pacific Telephone 1976 Chambers Edward H Luskey Blue Book 1971 Chambers Edw H Florence h Community Directory Co. 7 ACACIA LN Year Uses 2000 LANGSTON James H Haines Company, Inc. 1971 Trisler Frank K Goldie h Community Directory Co. 8 ACACIA LN Year Uses 2000 XXXX Haines Company, Inc. 1991 Van Over Clara W PACIFIC BELL WHITE PAGE 9 ACACIA LN Year Uses 1971 Rartibaud Siimon J Francesca h Rt Community Directory Co. Riamclow Ma Ix Ma Nrip hi Community Directory Co.	6 ACACI	A LN	
1980 Worret Edw Sr 1976 Chambers Edward H 1971 Chambers Edw H Florence h 7 ACACIA LN Year Uses 2000 LANGSTON James H 1971 Trisler Frank K Goldie h 8 ACACIA LN Year Uses 2000 XXXX Haines Company, Inc. 2000 XXXX Haines Company, Inc. 2000 PACIFIC BELL WHITE PAGE 9 ACACIA LN Year Uses 1971 Rartibaud Siimon J Francesca h Rt Riamclow Ma Ix Ma Nrip hi Pacific Telephone Luskey Blue Book Community Directory Co. Pacific Telephone Luskey Blue Book Community Directory Co.	<u>Year</u>	<u>Uses</u>	<u>Source</u>
1976 Chambers Edward H 1971 Chambers Edw H Florence h Community Directory Co. 7 ACACIA LN Year Uses 2000 LANGSTON James H 1971 Trisler Frank K Goldie h Community Directory Co. 8 ACACIA LN Year Uses 2000 XXXX Haines Company, Inc. 1971 Trisler Frank K Goldie h Pacific BELL WHITE PAGE 9 ACACIA LN Year Uses 1971 Rartibaud Siimon J Francesca h Rt Riamclow Ma Ix Ma Nrip hi Community Directory Co. Community Directory Co.	2000	XXXX	Haines Company, Inc.
1971 Chambers Edw H Florence h Community Directory Co. 7 ACACIA LN Year Uses 2000 LANGSTON James H 1971 Trisler Frank K Goldie h Community Directory Co. 8 ACACIA LN Year Uses 2000 XXXX Haines Company, Inc. 1991 Van Over Clara W PACIFIC BELL WHITE PAGE 9 ACACIA LN Year Uses 1971 Rartibaud Siimon J Francesca h Rt Riamclow Ma Ix Ma Nrip hi Community Directory Co.	1980	Worret Edw Sr	Pacific Telephone
7 ACACIA LN Year Uses 2000 LANGSTON James H 1971 Trisler Frank K Goldie h Community Directory Co. 8 ACACIA LN Year Uses 2000 XXXX Haines Company, Inc. 1991 Van Over Clara W PACIFIC BELL WHITE PAGE 9 ACACIA LN Year Uses 1971 Rartibaud Siimon J Francesca h Rt Riamclow Ma Ix Ma Nrip hi Community Directory Co. Community Directory Co.	1976	Chambers Edward H	Luskey Blue Book
YearUsesSource2000LANGSTON James HHaines Company, Inc.1971Trisler Frank K Goldie hCommunity Directory Co.8 ACACIA LNYearUsesSource2000XXXXHaines Company, Inc.1991Van Over Clara WPACIFIC BELL WHITE PAGE9 ACACIA LNYearUsesSource1971Rartibaud Siimon J Francesca h RtCommunity Directory Co.Riamclow Ma Ix Ma Nrip hiCommunity Directory Co.	1971	Chambers Edw H Florence h	Community Directory Co.
2000 LANGSTON James H 1971 Trisler Frank K Goldie h Community Directory Co. 8 ACACIA LN Year Uses 2000 XXXX Haines Company, Inc. 1991 Van Over Clara W PACIFIC BELL WHITE PAGE 9 ACACIA LN Year Uses 1971 Rartibaud Siimon J Francesca h Rt Community Directory Co. Riamclow Ma Ix Ma Nrip hi Community Directory Co.	7 ACACI	A LN	
1971 Trisler Frank K Goldie h Community Directory Co. 8 ACACIA LN Year Uses 2000 XXXX Haines Company, Inc. 1991 Van Over Clara W PACIFIC BELL WHITE PAGE 9 ACACIA LN Year Uses 1971 Rartibaud Siimon J Francesca h Rt Community Directory Co. Riamclow Ma Ix Ma Nrip hi Community Directory Co.	<u>Year</u>	<u>Uses</u>	<u>Source</u>
8 ACACIA LN Year Uses 2000 XXXX Haines Company, Inc. 1991 Van Over Clara W PACIFIC BELL WHITE PAGE 9 ACACIA LN Year Uses 1971 Rartibaud Siimon J Francesca h Rt Community Directory Co. Riamclow Ma Ix Ma Nrip hi Community Directory Co.	2000	LANGSTON James H	Haines Company, Inc.
Year Uses Source 2000 XXXX Haines Company, Inc. 1991 Van Over Clara W PACIFIC BELL WHITE PAGE 9 ACACIA LN Year Uses 1971 Rartibaud Siimon J Francesca h Rt Community Directory Co. Riamclow Ma Ix Ma Nrip hi Community Directory Co.	1971	Trisler Frank K Goldie h	Community Directory Co.
2000 XXXX Haines Company, Inc. 1991 Van Over Clara W PACIFIC BELL WHITE PAGE 9 ACACIA LN Year Uses 1971 Rartibaud Siimon J Francesca h Rt Community Directory Co. Riamclow Ma Ix Ma Nrip hi Community Directory Co.	8 ACACI	A LN	
1991 Van Over Clara W PACIFIC BELL WHITE PAGE 9 ACACIA LN Year Uses 1971 Rartibaud Siimon J Francesca h Rt Community Directory Co. Riamclow Ma Ix Ma Nrip hi Community Directory Co.	<u>Year</u>	<u>Uses</u>	<u>Source</u>
9 ACACIA LN Year Uses 1971 Rartibaud Siimon J Francesca h Rt Community Directory Co. Riamclow Ma Ix Ma Nrip hi Community Directory Co.	2000	XXXX	Haines Company, Inc.
YearUsesSource1971Rartibaud Siimon J Francesca h Rt Riamclow Ma Ix Ma Nrip hiCommunity Directory Co.Community Directory Co.	1991	Van Over Clara W	PACIFIC BELL WHITE PAGES
1971 Rartibaud Siimon J Francesca h Rt Community Directory Co. Riamclow Ma Ix Ma Nrip hi Community Directory Co.	9 ACACI	A LN	
Riamclow Ma Ix Ma Nrip hi Community Directory Co.	<u>Year</u>	<u>Uses</u>	<u>Source</u>
·	1971	Rartibaud Siimon J Francesca h Rt	Community Directory Co.
1965 HANNEMAN ABE L (ANNA L) H Community Directory Co.		Riamclow Ma Ix Ma Nrip hi	Community Directory Co.
, ,	1965	HANNEMAN ABE L (ANNA L) H	Community Directory Co.

10 ACACIA LN

<u>Year</u>	<u>Uses</u>	<u>Source</u>
2000	LEYLAND Raymond	Haines Company, Inc.
1980	Aney Russell R	Pacific Telephone
1976	Aney Russell R Dorothy	Luskey Blue Book
1971	Aney Russell R Dorothy real est h	Community Directory Co.

11 ACACIA LN

<u>Year</u>	<u>Uses</u>	<u>Source</u>
1991	Reiter Fred H	PACIFIC BELL WHITE PAGES
1985	HOLLIS DONALD E	PACIFIC BELL WHITE PAGES
1980	Hollis Florence I Mrs	Pacific Telephone
1976	Hollis Florence Mrs	Luskey Blue Book
1971	Hollis Florence I h	Community Directory Co.

Acacia Ln

12 Acacia Ln

<u>Year</u>	<u>Uses</u>	Source
2014	BLUESTONEAUCTION	EDR Digital Archive
	BLUESTONEAUCTION	EDR Digital Archive

ACACIA LN

12 ACACIA LN

<u>Year</u>	<u>Uses</u>	<u>Source</u>
2000	XXXX	Haines Company, Inc.
1991	Brandes Anna	PACIFIC BELL WHITE PAGES
1985	BRANDES ANNA	PACIFIC BELL WHITE PAGES
1976	Hatun Jacob	Luskey Blue Book
1971	Haun Jacob Elfreda h	Community Directory Co.

13 ACACIA LN

<u>Year</u>	<u>Uses</u>	<u>Source</u>	
2006	CONDON John	Haines Company, Inc.	Image pg. A2
2000	WOOD O S	Haines Company, Inc.	
1965	LUND HARRIETT M MRS (WESTSIDE CAFE) H	Community Directory Co.	

14 ACACIA LN

<u>Year</u>	<u>Uses</u>	<u>Source</u>	
2006	xxxx	Haines Company, Inc.	Image pg. A2
2000	CASCIOPPO F	Haines Company, Inc.	
1995	CASCIOPPO ANTHONY	PACIFIC BELL WHITE PAGES	
1971	Lusk Ward W Constance G h	Community Directory Co.	
1965	HUFNAGEL LEO C (SADIE) EMP ASTRONAUTICS H	Community Directory Co.	

ACACIA WAY

2 ACACIA WAY

<u>Year</u>	<u>Uses</u>	Source
1965	BROWN HOYT M (FLORENCE E) EMP ASTRONAUTICS H	Community Directory Co.

Brotherton GIn

387 Brotherton Gln

<u>Year</u>	<u>Uses</u>	<u>Source</u>
2014	KOHLENBECK INSUR CLAIM SVCS	EDR Digital Archive
	KOHLENBECK INSUR CLAIM SVCS	EDR Digital Archive

397 Brotherton Gln

<u>Year</u>	<u>Uses</u>	<u>Source</u>
2014	AM FINE WOODWORKING	EDR Digital Archive
	MCFINN DESIGNS	EDR Digital Archive
	MCFINN DESIGNS	EDR Digital Archive
	AM FINE WOODWORKING	EDR Digital Archive

BROTHERTON RD

310 BROTHERTON RD

<u>Year</u>	<u>Uses</u>	<u>Source</u>	
2006	LOPEZMADRIGAL Juana	Haines Company, Inc.	Image pg. A3
	HARDIN Ronald	Haines Company, Inc.	Image pg. A3
2000	HARDIN Ronald	Haines Company, Inc.	
1985	WINKLER ROY G	PACIFIC BELL WHITE PAGES	
1980	Winkler Roy G	Pacific Telephone	
1976	Winkler Roy 3	Luskey Blue Book	
1971	Winkler Roy G Marian F pltry equip h	Community Directory Co.	

<u>Year</u>	<u>Uses</u>	<u>Source</u>
1965	WINKLER ROY G (MARIAN F) PLTRY EQUIP H	Community Directory Co.
1962	h	Community Directory Co.
	Winkler Roy G Marian pltry equipt	Community Directory Co.

Brotherton Rd

318 Brotherton Rd

<u>Year</u>	<u>Uses</u>	<u>Source</u>
2014	LYDIA HIBY	EDR Digital Archive
	LYDIA HIBY	EDR Digital Archive

BROTHERTON RD

318 BROTHERTON RD

<u>Year</u>	<u>Uses</u>	Source	
2006	DIXON Christine	Haines Company, Inc.	Image pg. A3
2000	VOLLMER Christine	Haines Company, Inc.	
1991	Vollmer C	PACIFIC BELL WHITE PAGES	
1980	Menand Mina T	Pacific Telephone	
1971	Menand Mina T r	Community Directory Co.	
	Lyndon Margt E h	Community Directory Co.	
1965	MENAND MINA T MRS R	Community Directory Co.	
	LYNDON MARGT E MRS H	Community Directory Co.	
1962	Starin Frances A r	Community Directory Co.	
	Lyndon Margt E Mrs h	Community Directory Co.	

Brotherton Rd

338 Brotherton Rd

<u>Year</u>	<u>Uses</u>	<u>Source</u>
2010	INVER BRASS CONSULTING	EDR Digital Archive
	INVER BRASS CONSULTING	EDR Digital Archive

BROTHERTON RD

338 BROTHERTON RD

<u>Year</u>	<u>Uses</u>	<u>Source</u>
2000	KOTHARI Shirish	Haines Company, Inc.
	PENNY LODGE MOTEL	Haines Company, Inc.
1995	Pennylodge Of Escondido	PACIFIC BELL WHITE PAGES

<u>Year</u>	<u>Uses</u>	<u>Source</u>
1995	Pennys Concrete Pumping	PACIFIC BELL WHITE PAGES
	Pennysaver	PACIFIC BELL WHITE PAGES
	North County Inland	PACIFIC BELL WHITE PAGES
	North County Inland	PACIFIC BELL WHITE PAGES
	North County Inland	PACIFIC BELL WHITE PAGES
	No Charge To Calling Party	PACIFIC BELL WHITE PAGES
1985	PENNYLODGE MOTEL	PACIFIC BELL WHITE PAGES
1980	Pennylodge Of Escondido North	Pacific Telephone
1976	E Z28 MOTEL OF ESGONDDOO	Luskey Blue Book
	Escondido E Z8 Motel	Luskey Blue Book
1971	Edgington Gary L Jeanne emp floor covering h	Community Directory Co.
1965	WRIGHT ALICE J MRS H	Community Directory Co.
1962	Eaton Richd R Nieta Dicks Union Service h	Community Directory Co.

350 BROTHERTON RD

<u>Year</u>	<u>Uses</u>	<u>Source</u>
2000	XXXX	Haines Company, Inc.
1971	Ehlert Sylvan D Clarice L constr h	Community Directory Co.
1965	HAMMER PAUL L (OLEETA) (CAMPBELL ESCONDIDO REFRIGERATION) H	Community Directory Co.
1962	Hammer Paul L Oleeta Campbell Esc Refrigeration h	Community Directory Co.
	Hammer Robt r	Community Directory Co.

Brotherton Rd

387 Brotherton Rd

<u>Year</u>	<u>Uses</u>	<u>Source</u>
2010	KOHLENBECK INSUR CLAIM SVCS	EDR Digital Archive
	KOHLENBECK INSUR CLAIM SVCS	EDR Digital Archive

BROTHERTON RD

433 BROTHERTON RD

<u>Year</u>	<u>Uses</u>	<u>Source</u>
1965	SCHUSTER DONALD W (YVONNE S) ELECTRONIC ENG H	Community Directory Co.
1962	Cunningham Lloyd S Jacqueline h	Community Directory Co.

449 BROTHERTON RD

<u>Year</u>	<u>Uses</u>	<u>Source</u>	
2006	MEYER Whitney	Haines Company, Inc.	Image pg. A3
2000	MEYERS Violet	Haines Company, Inc.	
1991	Meyers Violet	PACIFIC BELL WHITE PAGES	
1985	MEYERS VIOLET	PACIFIC BELL WHITE PAGES	
1980	Meyers Violet	Pacific Telephone	
1976	Meyers Violet	Luskey Blue Book	
1971	Meyers Violet F sec Esc Sand h	Community Directory Co.	
1965	MEYERS VIOLET F MRS SEC ESC SAND H	Community Directory Co.	
1962	Meyers Violet Mrs sec Esc Sand h	Community Directory Co.	

CANYON DR

10 CANYON DR

<u>Year</u>	<u>Uses</u>	<u>Source</u>
1991	Torres Amelia A S	PACIFIC BELL WHITE PAGES
	Mc Laughlin Jeffrey	PACIFIC BELL WHITE PAGES

66 CANYON DR

<u>Year</u>	<u>Uses</u>	Source
2006	0 LEPE Ulysses	Haines Company, Inc.

CANYON LN

8 CANYON LN

<u>Year</u>	<u>Uses</u>	<u>Source</u>
2000	FORESTER Kathy S	Haines Company, Inc.
1995	SMITH VIOLET M	PACIFIC BELL WHITE PAGES
1991	Krieg Hugh JRev	PACIFIC BELL WHITE PAGES
1985	KRLEG HUGH J REV	PACIFIC BELL WHITE PAGES

9 CANYON LN

<u>Year</u>	<u>Uses</u>	<u>Source</u>
2000	PENNINGTON Earl	Haines Company, Inc.

10 CANYON LN

<u>Year</u>	<u>Uses</u>	<u>Source</u>
2000	XXXX	Haines Company, Inc.

11 CANYON LN

<u>Year</u> <u>Uses</u> <u>Source</u>

2000 DEJONG Glenn Haines Company, Inc.

12 CANYON LN

<u>Year</u> <u>Uses</u> <u>Source</u>

2000 JAMES Kennth Haines Company, Inc.

JAMES Loraine Haines Company, Inc.

1991 Ashby Geo CJr & Dee
 1985 ASHBY GEO C JR & DEE
 PACIFIC BELL WHITE PAGES

13 CANYON LN

<u>Year</u> <u>Uses</u> <u>Source</u>

2006 SCHLEITH Robert P Haines Company, Inc. Image pg. A4

2000 XXXX Haines Company, Inc.

14 CANYON LN

<u>Year Uses</u> <u>Source</u>

2000 DEJONG Glenn Haines Company, Inc.
 1976 Schott Ray Luskey Blue Book

15 CANYON LN

<u>Year</u> <u>Uses</u> <u>Source</u>

2000 XXXX Haines Company, Inc.

1991 De La Pena Francisco
 1985 SULLIVAN CONNIE TERESA
 PACIFIC BELL WHITE PAGES

16 CANYON LN

<u>Year</u> <u>Uses</u> <u>Source</u>

1991 Shipe Charlotte B PACIFIC BELL WHITE PAGES

17 CANYON LN

<u>Year</u> <u>Uses</u> <u>Source</u>

2000 DEJONG Glenn Haines Company, Inc.

1991 Johnson Timothy J IOOCherry Ct Sn PACIFIC BELL WHITE PAGES

Marcos

Johnson Timothy F PACIFIC BELL WHITE PAGES

18 CANYON LN

<u>Year</u> <u>Uses</u> <u>Source</u>

2000 DEJONG Glenn Haines Company, Inc.

1991 Mink Earl M PACIFIC BELL WHITE PAGES

<u>Year</u> <u>Uses</u> **Source**

1991 PACIFIC BELL WHITE PAGES Minka George & Ruby

19 CANYON LN

<u>Year</u> <u>Uses</u> **Source**

2000 **FARHAT Dorothy** Haines Company, Inc.

1985 PACIFIC BELL WHITE PAGES FARHAT D

1976 Luskey Blue Book Mayer Robie J

20 CANYON LN

<u>Year</u> **Source** <u>Uses</u>

2000 Haines Company, Inc. XXXX

PACIFIC BELL WHITE PAGES 1991 Beckett Aubrey H

21 CANYON LN

<u>Year</u> Uses **Source**

2000 **DEJONG Glenn** Haines Company, Inc.

CANYON RD

15 CANYON RD

<u>Uses</u> <u>Year</u> **Source**

1992 PACIFIC BELL WHITE PAGES Ortega Guadalupe A

16 CANYON RD

<u>Year</u> <u>Uses</u> **Source**

1992 PACIFIC BELL WHITE PAGES Beasley M

> PACIFIC BELL WHITE PAGES Beasey M

> PACIFIC BELL WHITE PAGES Beasley Linda J

28 CANYON RD

<u>Year</u> **Source** <u>Uses</u>

1976 Luskey Blue Book Johnston Edwin Hugh

CARA

405 CARA

<u>Year</u> <u>Uses</u> **Source**

1991 PACIFIC BELL WHITE PAGES Chesebro Brian

> Page 13 5442079-5

445 CARA

<u>Year</u> <u>Uses</u> <u>Source</u>

1991 Thomas R W & C J PACIFIC BELL WHITE PAGES

455 CARA

<u>Year</u> <u>Uses</u> <u>Source</u>

1991 Bressi Jos R PACIFIC BELL WHITE PAGES

Cara St

405 Cara St

<u>Year</u> <u>Uses</u> <u>Source</u>

2010 SCREEN MAN EDR Digital Archive SCREEN MAN EDR Digital Archive

CARA ST

405 CARA ST

<u>Year</u>	<u>Uses</u>	<u>Source</u>	
2006	CHESEBRO Brian	Haines Company, Inc.	Image pg. A5
2000	CHESEBRO Brian	Haines Company, Inc.	
1995	HANING AMY& CHRISTOPHER	PACIFIC BELL WHITE PAGES	

415 CARA ST

<u>Year</u>	<u>Uses</u>	<u>Source</u>	
2006	ESCOBEDO Nora	Haines Company, Inc.	Image pg. A5
2000	RENTER Luis Hans	Haines Company, Inc.	

Cara St

425 Cara St

<u>Year</u>	<u>Uses</u>	<u>Source</u>
2014	PURE ROMANCE BY JENNIFER ALLEN	EDR Digital Archive
	PURE ROMANCE BY JENNIFER ALLEN	EDR Digital Archive

CARA ST

425 CARA ST

<u>Year</u>	<u>Uses</u>	<u>Source</u>	
2006	LEBEDDA Martin	Haines Company, Inc.	Image pg. A5
2000	LEBEDA Martin	Haines Company, Inc.	

435 CARA ST

<u>Year</u> <u>Uses</u> <u>Source</u>

2006 WICKERSHAM Chris Haines Company, Inc. Image pg. A5

2000 WICKERSHAM Chris Haines Company, Inc.

445 CARA ST

<u>Year</u> <u>Uses</u> <u>Source</u>

2006 MCDONALD Michael Haines Company, Inc. Image pg. A5

2000 APPLE David Haines Company, Inc.

455 CARA ST

<u>Year</u> <u>Uses</u> <u>Source</u>

2006 HARMAN Scott Haines Company, Inc. Image pg. A5

2000 ULEMAN Janet Haines Company, Inc.

CENTRE CITY PKY S

2329 CENTRE CITY PKY S

<u>Year</u> <u>Uses</u> <u>Source</u>

2000 WOODYS SPORTSBAR & GRILL Haines Company, Inc.

CHARISE CT

2252 CHARISE CT

<u>Year</u> <u>Uses</u> <u>Source</u>

1995 MAJOR BARBARA PACIFIC BELL WHITE PAGES

CHARISE ST

2145 CHARISE ST

<u>Year</u> <u>Uses</u> <u>Source</u>

2006 XXXX Haines Company, Inc. Image pg. A6

2000 CARDIN Glenn Haines Company, Inc.

1985 LYONS S PACIFIC BELL WHITE PAGES

2151 CHARISE ST

<u>Year</u> <u>Uses</u> <u>Source</u>

2006 KELLEY Patrick Haines Company, Inc. Image pg. A6

2000 SHELDON Jennifer Haines Company, Inc.

2157 CHARISE ST

<u>Year</u>	<u>Uses</u>	<u>Source</u>	
2006	ZIAEE Soheyla	Haines Company, Inc.	Image pg. A6
2000	CLOWNEY E P	Haines Company, Inc.	
	CLOWNEY E P	Haines Company, Inc.	
1985	PISTOTTI GARY & DONNA	PACIFIC BELL WHITE PAGES	
2163 CH	ARISE ST		
<u>Year</u>	<u>Uses</u>	Source	
2006	LITTLE Rex	Haines Company, Inc.	Image pg. A6
2000	MEYER David	Haines Company, Inc.	
1991	Roecker James A	PACIFIC BELL WHITE PAGES	
2169 CH	ARISE ST		
<u>Year</u>	<u>Uses</u>	<u>Source</u>	
2006	LAM Due T	Haines Company, Inc.	Image pg. A6
2000	LENTZ Frederick	Haines Company, Inc.	
1995	DIGIOVANNI J	PACIFIC BELL WHITE PAGES	
2175 CH	ARISE ST		
<u>Year</u>	<u>Uses</u>	<u>Source</u>	
2006	NEWELL Kelli	Haines Company, Inc.	Image pg. A6
2000	ATHERTON Stephen	Haines Company, Inc.	
1991	: Williams Bill	PACIFIC BELL WHITE PAGES	
2181 CH	ARISE ST		
<u>Year</u>	<u>Uses</u>	<u>Source</u>	
2006	SAPIA Sam	Haines Company, Inc.	Image pg. A6
2000	SAPIA Sam	Haines Company, Inc.	
2205 CH	ARISE ST		
<u>Year</u>	<u>Uses</u>	<u>Source</u>	
2006	WOLFKIND Arthur	Haines Company, Inc.	Image pg. A6
	HERNANDEZ T	Haines Company, Inc.	Image pg. A6
	HERNANDEZ C	Haines Company, Inc.	Image pg. A6
2000	HOWARD Robert	Haines Company, Inc.	
2211 CH	ARISE ST		
<u>Year</u>	<u>Uses</u>	<u>Source</u>	
2006	ECKERT Herbert C	Haines Company, Inc.	Image pg. A6
	ECKERT Herbert C	Haines Company, Inc.	Image pg. A6

<u>Year</u>	<u>Uses</u>	<u>Source</u>	
1991	Eckert Sally	PACIFIC BELL WHITE PAGES	
	Eckert Jeff	PACIFIC BELL WHITE PAGES	
	E CKE RT HOME BUILDE RS IN C	PACIFIC BELL WHITE PAGES	
	Eckert Herbert C	PACIFIC BELL WHITE PAGES	
2217 CH	ARISE ST		
<u>Year</u>	<u>Uses</u>	<u>Source</u>	
2006	BOURNE Richard	Haines Company, Inc.	Image pg. A6
2000	APPLE Charlene	Haines Company, Inc.	
2223 CH	ARISE ST		
<u>Year</u>	<u>Uses</u>	<u>Source</u>	
1985	MAKOHON ZENON P	PACIFIC BELL WHITE PAGES	
2229 CH	ARISE ST		
<u>Year</u>	<u>Uses</u>	<u>Source</u>	
2006	FANNIN Roger	Haines Company, Inc.	Image pg. A6
2000	FANNIN Roberta	Haines Company, Inc.	
	FANNIN R	Haines Company, Inc.	
1995	FANG GRACE L	PACIFIC BELL WHITE PAGES	
1991	Brown Roberta	PACIFIC BELL WHITE PAGES	
1985	NEAL ROBT	PACIFIC BELL WHITE PAGES	
2235 CH	ARISE ST		
<u>Year</u>	<u>Uses</u>	<u>Source</u>	
2006	VO Quan	Haines Company, Inc.	Image pg. A6
2000	VO Quan	Haines Company, Inc.	
1991	Vo Sum	PACIFIC BELL WHITE PAGES	
	Vo Quan	PACIFIC BELL WHITE PAGES	
1985	VO QUAN	PACIFIC BELL WHITE PAGES	
2241 CH	ARISE ST		
<u>Year</u>	<u>Uses</u>	<u>Source</u>	
2006	VILLALPANDO Mitchell	Haines Company, Inc.	Image pg. A6
2000	VILLALPANDO M	Haines Company, Inc.	
2246 CH	ARISE ST		
<u>Year</u>	<u>Uses</u>	<u>Source</u>	
2006	WILLENBRING Cyril	Haines Company, Inc.	Image pg. A6
2000	MARTIN Randy	Haines Company, Inc.	

<u>Year</u>	<u>Uses</u>	Source		
1985	FLETES LEONARD JR	PACIFIC BELL WHITE PAGES		
2247 CHARISE ST				
<u>Year</u>	<u>Uses</u>	Source		
2006	KATOGIR Nathan	Haines Company, Inc.	Image pg. A6	
2000	GALLMAN Randy	Haines Company, Inc.		
2252 CHA	ARISE ST			
<u>Year</u>	<u>Uses</u>	Source		
2006	GENOVES Bladimir	Haines Company, Inc.	Image pg. A6	
2000	KRANTZ Kurt	Haines Company, Inc.		
1991	Raack RC	PACIFIC BELL WHITE PAGES		
	Raab John R	PACIFIC BELL WHITE PAGES		
1985	RAEB JOHN R	PACIFIC BELL WHITE PAGES		
2253 CHA	ARISE ST			
<u>Year</u>	<u>Uses</u>	Source		
2006	RAVARRA Rey	Haines Company, Inc.	Image pg. A6	
2000	KUSBEL Patrick	Haines Company, Inc.		
2258 CHA	ARISE ST			
<u>Year</u>	<u>Uses</u>	Source		
2006	LEVIN Tracey	Haines Company, Inc.	Image pg. A6	
1995	MIGUEL	PACIFIC BELL WHITE PAGES		
1991	Naranjo Robt L	PACIFIC BELL WHITE PAGES		
1985	NARANJO ROBT L	PACIFIC BELL WHITE PAGES		
2259 CHA	ARISE ST			
<u>Year</u>	<u>Uses</u>	Source		
2006	MADRIZ Jose	Haines Company, Inc.	Image pg. A6	
2000	FORBES Jeff	Haines Company, Inc.		
2264 CHA	ARISE ST			
<u>Year</u>	<u>Uses</u>	Source		
2006	ALLISON Paul	Haines Company, Inc.	Image pg. A6	
2000	FAYAZFAR Ellie	Haines Company, Inc.		
1991	Veri Richard E	PACIFIC BELL WHITE PAGES		
2265 CHA	ARISE ST			
<u>Year</u>	<u>Uses</u>	Source		
2006	KIDDY Duane	Haines Company, Inc.	Image pg. A6	

<u>Year</u>	<u>Uses</u>	<u>Source</u>
2000	BAUER Stanley	Haines Company, Inc.
1995	GLOWNIAK THOS P	PACIFIC BELL WHITE PAGES
1991	Glozack Wally	PACIFIC BELL WHITE PAGES
	Glowniak Thos P	PACIFIC BELL WHITE PAGES
1985	GLOWNIAK THOS P	PACIFIC BELL WHITE PAGES

2270 CHARISE ST

<u>Year</u>	<u>Uses</u>	<u>Source</u>	
2006	GRAZIANO Joseph	Haines Company, Inc.	Image pg. A6
2000	ANDUHA David	Haines Company, Inc.	

2271 CHARISE ST

<u>Year</u>	<u>Uses</u>	Source	
2006	TAFT James R	Haines Company, Inc.	Image pg. A6
2000	TAFT James R	Haines Company, Inc.	
1991	Taft James R	PACIFIC BELL WHITE PAGES	
1985	NEW TRADITION HOMES	PACIFIC BELL WHITE PAGES	

Cranston Dr

2210 Cranston Dr

<u>Year</u>	<u>Uses</u>	<u>Source</u>
2010	ARVIZU DRYWALL CONSTRUCTIO	EDR Digital Archive
	ARVIZU DRYWALL CONSTRUCTIO	EDR Digital Archive

CRANSTON DR

2215 CRANSTON DR

<u>Year</u>	<u>Uses</u>	Source	
2006	ESPARZA Cynthia	Haines Company, Inc.	Image pg. A7
2000	NGUYEN Khanh	Haines Company, Inc.	
1991	L Hell Arthur J	PACIFIC BELL WHITE PAGES	
1985	HEIL ARTHUR J	PACIFIC BELL WHITE PAGES	
1976	Heil Arthur J	Luskey Blue Book	
1971	Heil Arth J Dolores K carrier PO h	Community Directory Co.	
1965	KELLING KENNETH J (MYRTLE) SWIM POOL SLSMN WEBB PUMP H	Community Directory Co.	
1962	KELLING KENNETH J Myrtle slsmgr Panorama Pools Inc	Community Directory Co.	
	h	Community Directory Co.	

Cranston Dr

2216 Cranston Dr

<u>Year</u>	<u>Uses</u>	<u>Source</u>
2010	P & M AIRCRAFT LLC	EDR Digital Archive
	P & M AIRCRAFT LLC	EDR Digital Archive

2222 Cranston Dr

<u>Year</u>	<u>Uses</u>	<u>Source</u>
2014	HAWKINS MARKETING	EDR Digital Archive
	HAWKINS MARKETING	EDR Digital Archive
2010	HAWKINS MARKETING	EDR Digital Archive
	HAWKINS MARKETING	EDR Digital Archive

CRANSTON DR

2222 CRANSTON DR

<u>Year</u>	<u>Uses</u>	<u>Source</u>	
2006	HAWKINS Mike	Haines Company, Inc.	Image pg. A7
2000	HAWKINS John	Haines Company, Inc.	
	HAWKINS Mike	Haines Company, Inc.	
	PRUCNAL John	Haines Company, Inc.	
1995	HUBERT H ESCONDIDO 745 571	PACIFIC BELL WHITE PAGES	
	PRSHA JON	PACIFIC BELL WHITE PAGES	
1991	Hawkins Mike & Judie	PACIFIC BELL WHITE PAGES	

2223 CRANSTON DR

<u>Year</u>	<u>Uses</u>	Source	
2006	ETEM Frank J	Haines Company, Inc.	Image pg. A7
2000	ETEM Frank J	Haines Company, Inc.	
1995	ETEM FRANK J	PACIFIC BELL WHITE PAGES	
1991	Etem Frank J	PACIFIC BELL WHITE PAGES	
1980	Etem Frank J	Pacific Telephone	
1971	Etem Jas H wldr r	Community Directory Co.	
	Etem Frank J Dorothy Franks Welding Service h	Community Directory Co.	
1965	ETEM JAS H WLDR R	Community Directory Co.	
	ETEM FRANK J (DOROTHY) WLDR H	Community Directory Co.	
1962	Etem Frank J Dorothy L wldr	Community Directory Co.	
	h	Community Directory Co.	

2235 CRANSTON DR

<u>Year</u>	<u>Uses</u>	<u>Source</u>	
2006	LAUGHLIN Carl	Haines Company, Inc.	Image pg. A7
2000	LAUGHLIN Carl	Haines Company, Inc.	
1985	WELLS L S	PACIFIC BELL WHITE PAGES	
	WELLS L S	PACIFIC BELL WHITE PAGES	
1980	Wells LS	Pacific Telephone	
1976	Wells LS	Luskey Blue Book	
1971	Johnson Oliver D Opal M h	Community Directory Co.	
1965	RANDELS RALPH E (FLORENCE) TCHR H	Community Directory Co.	
1962	Randels Ralph E Florence tchr h	Community Directory Co.	

Cranston Dr

2243 Cranston Dr

<u>Year</u>	<u>Uses</u>	<u>Source</u>
2014	SONCREST US	EDR Digital Archive
	JENNINGS GEORGE	EDR Digital Archive
	SONCREST US	EDR Digital Archive
	JENNINGS GEORGE	EDR Digital Archive
2010	JENNINGS GEORGE	EDR Digital Archive
	SONCREST US	EDR Digital Archive
	SONCREST US	EDR Digital Archive
	JENNINGS GEORGE	EDR Digital Archive

CRANSTON DR

2243 CRANSTON DR

<u>Year</u>	<u>Uses</u>	<u>Source</u>	
2006	CONRAD Katherine	Haines Company, Inc.	Image pg. A7
	JENNINGS George	Haines Company, Inc.	Image pg. A7
2000	CONRAD Katherine	Haines Company, Inc.	
1995	CYRIL DR	PACIFIC BELL WHITE PAGES	
1991	Conrad Delmar & Katherine	PACIFIC BELL WHITE PAGES	
1985	CONRAD DELMAR & KATHERINE	PACIFIC BELL WHITE PAGES	
1980	Darling Fred E	Pacific Telephone	
1976	Darling Fred E	Luskey Blue Book	
1971	Darling Fred E Phoebe K h	Community Directory Co.	
1965	DARLING FRED E (PHOEBE K) H	Community Directory Co.	

<u>Year</u>	<u>Uses</u>	<u>Source</u>
1962	Darling Fred E Phoebe K h	Community Directory Co.

2251 CRANSTON DR

<u>Year</u>	<u>Uses</u>	Source	
2006	HAMMER Paul L	Haines Company, Inc.	Image pg. A7
2000	HAMMER Paul L	Haines Company, Inc.	
1995	HANS K	PACIFIC BELL WHITE PAGES	
1985	HAMMER PAUL L	PACIFIC BELL WHITE PAGES	
1980	Hammer Paul L	Pacific Telephone	
1976	Hammer Paul L Oleeta	Luskey Blue Book	
1971	Hammer Carl L r	Community Directory Co.	
	Hammer Paul L Oleeta Campbell Escondido Refrigeration h	Community Directory Co.	
1962	Maiwald Werner L Lois tchr h	Community Directory Co.	

Cranston Dr

2254 Cranston Dr

<u>Year</u>	<u>Uses</u>	<u>Source</u>
2014	FITNESS DIVA	EDR Digital Archive
	FITNESS DIVA	EDR Digital Archive
2010	FITNESS DIVA	EDR Digital Archive
	FITNESS DIVA	EDR Digital Archive

CRANSTON DR

2254 CRANSTON DR

<u>Year</u>	<u>Uses</u>	<u>Source</u>	
2006	FIERRO Bingo	Haines Company, Inc.	Image pg. A7
2000	FIERRO Laura	Haines Company, Inc.	
	FIERRO Bingo	Haines Company, Inc.	

Crest Dr

2 Crest Dr

<u>Year</u>	<u>Uses</u>	<u>Source</u>
2010	MERWARTH TRUCKING INC	EDR Digital Archive
	MERWARTH TRUCKING INC	EDR Digital Archive

CREST DR

2 CREST DR

<u>Year</u>	<u>Uses</u>	<u>Source</u>
2000	XXXX	Haines Company, Inc.
1985	BETT STANLEY E	PACIFIC BELL WHITE PAGES
1971	Hartzell Mark D Estelle R h	Community Directory Co.
1965	GILL CLAUDE A (MARGUERITE) MECH H	Community Directory Co.

Crest Dr

4 Crest Dr

<u>Year</u>	<u>Uses</u>	<u>Source</u>
2010	JENNS CRITTER SITTER	EDR Digital Archive
	JENNS CRITTER SITTER	EDR Digital Archive

CREST DR

4 CREST DR

<u>Year</u>	<u>Uses</u>	<u>Source</u>	
2006	XXXX	Haines Company, Inc.	Image pg. A8
2000	FULTON Jack	Haines Company, Inc.	
	FULTON Jack	Haines Company, Inc.	
1971	Phillips Stella h	Community Directory Co.	

6 CREST DR

<u>Year</u>	<u>Uses</u>	<u>Source</u>	
2006	XXXX	Haines Company, Inc.	Image pg. A8
2000	PAGE Elva	Haines Company, Inc.	
1971	Bouteiller Ernest Christina h	Community Directory Co.	

8 CREST DR

<u>Year</u>	<u>Uses</u>	<u>Source</u>
2000	xxxx	Haines Company, Inc.
1971	Stranahan Myrtle L h	Community Directory Co.

10 CREST DR

<u>Year</u>	<u>Uses</u>	<u>Source</u>	
2006	BRASCHLER James	Haines Company, Inc.	Image pg. A8
2000	BRASCHLER James	Haines Company, Inc.	
1995	DELANEY AA	PACIFIC BELL WHITE PAGES	

<u>Year</u>	<u>Uses</u>	<u>Source</u>	
1991	Delaney A A	PACIFIC BELL WHITE PAGES	
1985	MATHES CHARLIE	PACIFIC BELL WHITE PAGES	
1971	Grove Lyle J Bud Dora h	Community Directory Co.	
12 CRES	ST DR		
<u>Year</u>	<u>Uses</u>	Source	
2006	xxxx	Haines Company, Inc.	Image pg. A8
2000	XXXX	Haines Company, Inc.	
1971	Burleson Howard Maud h	Community Directory Co.	
14 CRES	ST DR		
<u>Year</u>	<u>Uses</u>	<u>Source</u>	
2006	xxxx	Haines Company, Inc.	Image pg. A8
2000	SKIFFINGTON Brian	Haines Company, Inc.	
1991	Moen Sanford	PACIFIC BELL WHITE PAGES	
1971	Amering Elva h	Community Directory Co.	
1965	PIPER HOWARD E (DIXIE) EMP GOLFCRAFT H	Community Directory Co.	
15 CRES	ST DR		
<u>Year</u>	<u>Uses</u>	Source	
2000	xxxx	Haines Company, Inc.	
1985	TREIBLE HAROLD & ETHEL	PACIFIC BELL WHITE PAGES	
1980	Hattendorf Edwin	Pacific Telephone	
1971	Mekemson Gladine h	Community Directory Co.	
1965	MEKEMSON GLADINE MRS H	Community Directory Co.	
16 CRES	ST DR		
<u>Year</u>	<u>Uses</u>	<u>Source</u>	
2000	XXXX	Haines Company, Inc.	
1991	Plate Chas Harold & Ruth	PACIFIC BELL WHITE PAGES	
1980	De Jong Chas	Pacific Telephone	
1971	De Jong Chas Tillie h	Community Directory Co.	
17 CRES	ST DR		
<u>Year</u>	<u>Uses</u>	<u>Source</u>	
2000	MALLORY Michael J	Haines Company, Inc.	
1991	Dryden Thomas W & Doris	PACIFIC BELL WHITE PAGES	
1980	Dryden T W	Pacific Telephone	
1976	Dryden TW	Luskey Blue Book	

<u>Year</u>	<u>Uses</u>	<u>Source</u>
1971	Gilbert Thelma I h	Community Directory Co.
	Dryden Tom W Doris E h	Community Directory Co.
1965	GILBERT EARLE A (THELMA I) H	Community Directory Co.
18 CRES	ST DR	
<u>Year</u>	<u>Uses</u>	<u>Source</u>
2000	QUANDT Ray	Haines Company, Inc.
	QUANDT Laura	Haines Company, Inc.
1971	Pfeil Alfd C Erna h	Community Directory Co.
1965	PFEIL ALF C (ERNA L) H	Community Directory Co.
19 CRES		
<u>Year</u>	<u>Uses</u>	<u>Source</u>
2000	BREMME John	Haines Company, Inc.
1980	Leonard Geo P	Pacific Telephone
1976	Leonard George P	Luskey Blue Book
1971	Leonard Ruth h	Community Directory Co.
1965	LEONARD GEO P (RUTH) H	Community Directory Co.
20 CRES	ST DR	
<u>Year</u>	<u>Uses</u>	<u>Source</u>
2000	GARRISON L	Haines Company, Inc.
1995	GRANT	PACIFIC BELL WHITE PAGES
1991	Garrison Geo M	PACIFIC BELL WHITE PAGES
1971	Hedgpeth Wm N Margt C h	Community Directory Co.
	Colmbs Blanche L r	Community Directory Co.
1965	PERRY IONA MRS H	Community Directory Co.
21 CRES	ST DR	
<u>Year</u>	<u>Uses</u>	<u>Source</u>
2000	xxxx	Haines Company, Inc.
1985	HARTZELL MARK B	PACIFIC BELL WHITE PAGES
1971	Bett Stanley E Mary Jane h	Community Directory Co.
1965	BOSS MALCOLM L (ESTELLE) H	Community Directory Co.
22 CRES	ST DR	
<u>Year</u>	<u>Uses</u>	<u>Source</u>
2000	STURDYVIN E	Haines Company, Inc.
1991	Sturdyvin E	PACIFIC BELL WHITE PAGES

1985

HARPER NEAL W & BERNICE

5442079-5 Page 25

PACIFIC BELL WHITE PAGES

<u>Year</u>	<u>Uses</u>	<u>Source</u>
1980	Harper Neal W & Bernice	Pacific Telephone
1976	Harper Neal W Bernice	Luskey Blue Book
1971	Bower Harold E Valda M mntce h	Community Directory Co.
1965	ADAMS RALPH (RUTH) H	Community Directory Co.

23 CREST DR

<u>Year</u>	<u>Uses</u>	<u>Source</u>
2000	XXXX	Haines Company, Inc.
1995	MITCHELL & DONNA	PACIFIC BELL WHITE PAGES
1991	Martin Raymond A & Helen M	PACIFIC BELL WHITE PAGES
	Martin Raymond	PACIFIC BELL WHITE PAGES
1985	MARTIN RAYMOND	PACIFIC BELL WHITE PAGES
1971	Martin Raymond S Leona h	Community Directory Co.
1965	MARTIN RAYMOND S (MYRTLE L) H	Community Directory Co.

24 CREST DR

<u>Year</u>	<u>Uses</u>	<u>Source</u>
1985	SHERMAN JOHN SR	PACIFIC BELL WHITE PAGES
1971	Sherman John Adah h	Community Directory Co.
1965	SHERMAN JOHN (ADAH V) H	Community Directory Co.

Crest Dr

25 Crest Dr

<u>Year</u>	<u>Uses</u>	<u>Source</u>
2010	REMMINGTON-ARMSTRONG-YOUNG LLD	EDR Digital Archive
	REMMINGTON-ARMSTRONG-YOUNG LLD	EDR Digital Archive

CREST DR

25 CREST DR

<u>Year</u>	<u>Uses</u>	<u>Source</u>
2000	xxxx	Haines Company, Inc.
1971	Whitehead Willard V Kath h	Community Directory Co.

26 CREST DR

<u>Year</u>	<u>Uses</u>	Source	
2006	TAKESHITA Ryoji	Haines Company, Inc.	Image pg. A8

<u>Year</u>	<u>Uses</u>	Source	
2000	KIRCHNER Robert J	Haines Company, Inc.	
1995	DUNN FRED& PAULINE	PACIFIC BELL WHITE PAGES	
1991	Dunn Jos E	PACIFIC BELL WHITE PAGES	
1985	DUNN JOS E	PACIFIC BELL WHITE PAGES	
1971	Dunn Joe E Inez h	Community Directory Co.	
1965	DUNN JOS E (INEZ K) H	Community Directory Co.	
27 CREST	DR		
<u>Year</u>	<u>Uses</u>	Source	
2006	SCHILLINGS Dale	Haines Company, Inc. Image pg. A8	3
2000	SCHILLINGS Melvin	Haines Company, Inc.	
1995	SCHILLINGS MI	PACIFIC BELL WHITE PAGES	
1985	DICKERSON ARTHUR J	PACIFIC BELL WHITE PAGES	
1971	Dickerson Olive h	Community Directory Co.	
28 CREST	DR		
<u>Year</u>	<u>Uses</u>	Source	
2000	DEJONG Glenn	Haines Company, Inc.	
	LABAHN P K	Haines Company, Inc.	
1995	RINTALA MARTIN	PACIFIC BELL WHITE PAGES	
1991	Rintala Martin	PACIFIC BELL WHITE PAGES	
1985	LAMBLE CARL J	PACIFIC BELL WHITE PAGES	
1980	Spear R W Mrs	Pacific Telephone	
1976	Spear RW Mrs	Luskey Blue Book	
1971	Spear Ray W Eva h	Community Directory Co.	
1965	SPEARS RAY (EVA) H	Community Directory Co.	
29 CREST	DR		
<u>Year</u>	<u>Uses</u>	Source	
2006	xxxx	Haines Company, Inc. Image pg. A8	3
2000	STANLEY Chuck	Haines Company, Inc.	
	HOGAN Mathew	Haines Company, Inc.	
30 CREST	DR		
<u>Year</u>	<u>Uses</u>	Source	
2006	MILLER Curtis	Haines Company, Inc. Image pg. A8	3
2000	FULTON Jack	Haines Company, Inc.	
1991	Musco Frank& Joann	PACIFIC BELL WHITE PAGES	
1980	Church Helen R	Pacific Telephone	
1965	FITZSIRORNS THEO D (NELLE H) H	Community Directory Co.	

32 CREST DR

<u>Year</u>	<u>Uses</u>	<u>Source</u>	
2006	xxxx	Haines Company, Inc.	Image pg. A8
2000	XXXX	Haines Company, Inc.	
1995	BUCHENAU JAS E	PACIFIC BELL WHITE PAGES	
1991	Buchenau Andy	PACIFIC BELL WHITE PAGES	
1985	BUCHENAU ANDY	PACIFIC BELL WHITE PAGES	
1980	Buchenau Andy	Pacific Telephone	
1971	Stobie Wm M Corinne h	Community Directory Co.	
1965	FITZGERALD E R (ADA) H	Community Directory Co.	

34 CREST DR

<u>Year</u>	<u>Uses</u>	Source	
2006	LABAHN P	Haines Company, Inc.	Image pg. A8
2000	XXXX	Haines Company, Inc.	
1985	DE JONG GLENN	PACIFIC BELL WHITE PAGES	
1980	De Jong Glenn	Pacific Telephone	
1976	DeJong Glenn Wanda	Luskey Blue Book	
1971	h	Community Directory Co.	
	De Jong Glenn Wanda mgr Canyon Crest Estates	Community Directory Co.	

Crest Dr

36 Crest Dr

<u>Year</u>	<u>Uses</u>	<u>Source</u>
2014	BRETT SLOAN	EDR Digital Archive
	BRETT SLOAN	EDR Digital Archive

42 Crest Dr

<u>Year</u>	<u>Uses</u>	<u>Source</u>
2010	EUROPEAN KNOW HOW MOVING	EDR Digital Archive
	EUROPEAN KNOW HOW MOVING	EDR Digital Archive

CREST DR E

4 CREST DR E

<u>Year</u>	<u>Uses</u>	<u>Source</u>
1995	S STUPPLEBEEN WILLIAM J	PACIFIC BELL WHITE PAGES

CREST DR S

30 CREST DR S

<u>Year</u> <u>Uses</u> <u>Source</u>

1971 Shannon Billie h Community Directory Co.

CREST DR W

2 CREST DR W

<u>Year</u> <u>Uses</u> <u>Source</u>

1995 ANDERSON SL PACIFIC BELL WHITE PAGES

CREST RD

01 CREST RD

YearUsesSource1992Atempa PaulinaPACIFIC BELL WHITE PAGESAten John & LoriPACIFIC BELL WHITE PAGES

Aten Michael PACIFIC BELL WHITE PAGES

94 CREST RD

<u>Year</u> <u>Uses</u> <u>Source</u>

1992 Rice Stephen E PACIFIC BELL WHITE PAGES

010 CREST RD

Year Uses Source

1991 Andrews John D W PACIFIC BELL WHITE PAGES

Andrews John PACIFIC BELL WHITE PAGES

DARBY ST

2156 DARBY ST

<u>Year</u> <u>Uses</u> <u>Source</u>

2006 EVERS Steven Haines Company, Inc. Image pg. A9

2000 EVERS Steven Haines Company, Inc.

1991 Evers S T PACIFIC BELL WHITE PAGES

2162 DARBY ST

<u>Year</u> <u>Uses</u> <u>Source</u>

2006 OKONSKI John Haines Company, Inc. Image pg. A9

2000 OKONSKI John Haines Company, Inc.

2168 DARBY ST

<u>Year</u>	<u>Uses</u>	<u>Source</u>	
2006	DORMAN Wirt H	Haines Company, Inc.	Image pg. A9
2000	DORMAN Wirt H	Haines Company, Inc.	
1991	Dorman Wirt H	PACIFIC BELL WHITE PAGES	
1985	CAM NANCY LE	PACIFIC BELL WHITE PAGES	

2174 DARBY ST

<u>Year</u>	<u>Uses</u>	<u>Source</u>	
2006	MANTHE Justin	Haines Company, Inc.	Image pg. A9
2000	PANGBORN Mark	Haines Company, Inc.	
1985	VARGAS GARY & KIMBERLY	PACIFIC BELL WHITE PAGES	

2180 DARBY ST

<u>Year</u>	<u>Uses</u>	<u>Source</u>	
2006	JONES Deborah	Haines Company, Inc.	Image pg. A9
2000	JONES Deborah	Haines Company, Inc.	

Darby St

2186 Darby St

<u>Year</u>	<u>Uses</u>	<u>Source</u>
2014	SECTOR 5 INC	EDR Digital Archive
	JB WEAR INC	EDR Digital Archive
	SECTOR 5 INC	EDR Digital Archive
	JB WEAR INC	EDR Digital Archive
2010	JB WEAR INC	EDR Digital Archive
	JB WEAR INC	EDR Digital Archive

DARBY ST

2186 DARBY ST

<u>Year</u>	<u>Uses</u>	<u>Source</u>	
2006	BACAL Marie	Haines Company, Inc.	Image pg. A9
2000	BACAL Marie	Haines Company, Inc.	
1991	Bacal Marie	PACIFIC BELL WHITE PAGES	

2204 DARBY ST

<u>Year</u>	<u>Uses</u>	Source	
2006	VORWITH Cary	Haines Company, Inc.	Image pg. A9
2000	CAMP Dwain	Haines Company, Inc.	

2210 DARBY ST

<u>Year</u>	<u>Uses</u>	<u>Source</u>
-------------	-------------	---------------

2006 RICHARDSON Edwina Haines Company, Inc. Image pg. A9

2216 DARBY ST

<u>Year</u>	<u>Uses</u>	<u>Source</u>	
2006	MELBO Wayne	Haines Company, Inc.	Image pg. A9
2000	MELBO Wayne	Haines Company, Inc.	
	MELBO Carole	Haines Company, Inc.	
1995	MEWO WAYNE& CAROLE	PACIFIC BELL WHITE PAGES	
1991	Melbo Wayne & Carole	PACIFIC BELL WHITE PAGES	
1985	MELBO WAYNE & CAROLE	PACIFIC BELL WHITE PAGES	

Darby St

2222 Darby St

<u>Year</u>	<u>Uses</u>	<u>Source</u>
2010	LIFE IS GOOD GREEN TECHNOLOGY	EDR Digital Archive
	LIFE IS GOOD GREEN TECHNOLOGY	EDR Digital Archive

DARBY ST

2222 DARBY ST

<u>Year</u>	<u>Uses</u>	<u>Source</u>	
2006	ONTIVEROS Lynne	Haines Company, Inc.	Image pg. A9
2000	KAIMULOA Cavin	Haines Company, Inc.	
1985	BATES GREGORY & KAREN	PACIFIC BELL WHITE PAGES	

2228 DARBY ST

<u>Year</u>	<u>Uses</u>	<u>Source</u>	
2006	CHITTAPHONG Steve	Haines Company, Inc.	Image pg. A9
2000	CHITTAPHONG Steve	Haines Company, Inc.	
1995	G	PACIFIC BELL WHITE PAGES	
1991	Haines K	PACIFIC BELL WHITE PAGES	
	Haines Kathy Csbd	PACIFIC BELL WHITE PAGES	
1985	HAINESI	PACIFIC BELL WHITE PAGES	

2234 DARBY ST

<u>Year</u>	<u>Uses</u>	Source	
2006	BUCHHOLZ Mark	Haines Company, Inc.	Image pg. A9
2000	BUCHHOLZ Mark	Haines Company, Inc.	

DERBY ST

2156 DERBY ST

<u>Year</u> <u>Uses</u> <u>Source</u>

1985 BROERSNMA J PACIFIC BELL WHITE PAGES

ESCONDIDO BL S

2162 ESCONDIDO BL S

<u>Year</u> <u>Uses</u> <u>Source</u>

1980 Lott WN Pacific Telephone

2200 ESCONDIDO BL S

<u>Year</u> <u>Uses</u> <u>Source</u>

1980 Creative Handcrafts Pacific Telephone

2210 ESCONDIDO BL S

<u>Year</u> <u>Uses</u> <u>Source</u>

1980 Jago RE Pacific Telephone

2224 ESCONDIDO BL S

<u>Year</u> <u>Uses</u> <u>Source</u>

1980 Franks Welding Service Pacific Telephone

2234 ESCONDIDO BL S

<u>Year</u> <u>Uses</u> <u>Source</u>

1980 Joslin Associates Realty Inc Pacific Telephone

2306 ESCONDIDO BL S

<u>Year</u> <u>Uses</u> <u>Source</u>

1980 Tollison David VArco Pacific Telephone

2320 ESCONDIDO BL S

<u>Year</u> <u>Uses</u> <u>Source</u>

1980 A 1 Liquors Pacific Telephone

2328 ESCONDIDO BL S

<u>Year</u> <u>Uses</u> <u>Source</u>

1980 Lions Share Pacific Telephone

2336 ESCONDIDO BL S

<u>Year</u> <u>Uses</u> <u>Source</u>

1980 Hillside Motel Pacific Telephone

ESCONDIDO BLVD S

2162 ESCONDIDO BLVD S

<u>Year</u> <u>Uses</u> <u>Source</u>

2000 LOTT Maxine Haines Company, Inc.

JARVIS J M Haines Company, Inc.

2200 ESCONDIDO BLVD S

<u>Year</u> <u>Uses</u> <u>Source</u>

2000 HARMON Jack Haines Company, Inc.

CREATIVE HANDCRAFTS Haines Company, Inc.

ANGEL ROOM Haines Company, Inc.

KITCHEN NOOK CONSIGNMENT Haines Company, Inc.

2208 ESCONDIDO BLVD S

<u>Year</u> <u>Uses</u> <u>Source</u>

2000 ANAYA Joel Haines Company, Inc.

2210 ESCONDIDO BLVD S

<u>Year</u> <u>Uses</u> <u>Source</u>

2000 XXXX Haines Company, Inc.

2224 ESCONDIDO BLVD S

<u>Year</u> <u>Uses</u> <u>Source</u>

2000 FRANKS WELDING SERVICE Haines Company, Inc.

2234 ESCONDIDO BLVD S

<u>Year</u> <u>Uses</u> <u>Source</u>

2000 RICKS TIRE Haines Company, Inc.

2246 ESCONDIDO BLVD S

<u>Year</u> <u>Uses</u> <u>Source</u>

2000 XXXX Haines Company, Inc.

2250 ESCONDIDO BLVD S

<u>Year</u> <u>Uses</u> <u>Source</u>

2000 ALL CARE HEALTH CARE MED CLNC Haines Company, Inc.

A 1 SUPER 7 LQR & MKT Haines Company, Inc.

<u>Year</u> <u>Uses</u> **Source**

2000 MICRODEX COMPUTERS Haines Company, Inc.

> **PAYLESS RADIATORS** Haines Company, Inc. Haines Company, Inc. TRANSAM LIFE INS CO MICRO DEX COMPUTERS Haines Company, Inc. **BASSS TRAFFIC SCHOOL** Haines Company, Inc. **CONTL CLEANERS** Haines Company, Inc. Haines Company, Inc. E & A INS MRKTG INC Haines Company, Inc. HAIR RAZOR

> Haines Company, Inc.

LOTTERY TICKET SLS

2258 ESCONDIDO BLVD S

<u>Year</u> <u>Uses</u> **Source**

2000 XXXX Haines Company, Inc.

2306 ESCONDIDO BLVD S

<u>Year</u> Source <u>Uses</u>

2000 Haines Company, Inc. JOHNS AM PM

2320 ESCONDIDO BLVD S

<u>Uses</u> **Source** <u>Year</u>

2000 PAC PANORAMA Haines Company, Inc.

2322 ESCONDIDO BLVD S

<u>Year</u> <u>Uses</u> **Source**

2000 Haines Company, Inc. ADULT VIDEO SPCLST

2328 ESCONDIDO BLVD S

<u>Year</u> <u>Uses</u> **Source**

2000 Haines Company, Inc. SUNSET LOUNGE

2336 ESCONDIDO BLVD S

<u>Year</u> <u>Uses</u> **Source**

2000 ZIVKU Jon Haines Company, Inc.

> Haines Company, Inc. MEDITERAN MOTEL MOTEL HEDITERAN Haines Company, Inc.

LA I IERRA LN

1 LA I IERRA LN

Year Uses Source

1976 Luskey Blue Book Wilson William M

> Page 34 5442079-5

LARRY LN

1 LARRY LN

<u>Year</u>	<u>Uses</u>	Source	
2006	BOURDEAU April	Haines Company, Inc.	Image pg. A10
2000	XXXX	Haines Company, Inc.	
1995	GRANGER ALFRED	PACIFIC BELL WHITE PAGES	
1971	Wilson H T Bill Cora E slsmn Palomar Mtrs h	Community Directory Co.	

2 LARRY LN

<u>Year</u>	<u>Uses</u>	<u>Source</u>	
2006	XXXX	Haines Company, Inc.	Image pg. A10
2000	XXXX	Haines Company, Inc.	
1985	KNIGHT EDW	PACIFIC BELL WHITE PAGES	
1971	Mathes Charlie Cleo h	Community Directory Co.	
1965	PHELAN WM E (LENORE R) H	Community Directory Co.	

3 LARRY LN

<u>Year</u>	<u>Uses</u>	<u>Source</u>	
2006	XXXX	Haines Company, Inc.	Image pg. A10
2000	XXXX	Haines Company, Inc.	
1991	Williams Randy & Alison	PACIFIC BELL WHITE PAGES	
	W illiams Randy	PACIFIC BELL WHITE PAGES	
	Williams Randall E	PACIFIC BELL WHITE PAGES	
	Williams Ralph S	PACIFIC BELL WHITE PAGES	
1980	Granes Clifford F	Pacific Telephone	
1976	Granes Clifford F	Luskey Blue Book	
1971	Granes Clifford F Rita h	Community Directory Co.	

4 LARRY LN

<u>Year</u>	<u>Uses</u>	<u>Source</u>	
2006	DION Daniel	Haines Company, Inc.	Image pg. A10
1985	ENNIS SAYLOR E	PACIFIC BELL WHITE PAGES	
1971	Ennis Saylor E Sy Luella L Orange Julius h	Community Directory Co.	
1965	KREPS RALPH E (EVELYN E) INSPR H	Community Directory Co.	

5 LARRY LN

<u>Year</u>	<u>Uses</u>	<u>Source</u>	
2006	PEET Melvin H	Haines Company, Inc.	Image pg. A10

<u>Year</u>	<u>Uses</u>	<u>Source</u>	
2000	PEET Melvin H	Haines Company, Inc.	
1995	PEET CLIFFORD H	PACIFIC BELL WHITE PAGES	
1991	Peet Melvin H	PACIFIC BELL WHITE PAGES	
1985	PEET MELVIN H	PACIFIC BELL WHITE PAGES	
1980	Peet Melvin H	Pacific Telephone	
1971	Peet Melvin H Florence emp Convair h	Community Directory Co.	
6 LARRY	'LN		
<u>Year</u>	<u>Uses</u>	<u>Source</u>	
1976	Stiles RD	Luskey Blue Book	
1971	Stiles Babe Mary h	Community Directory Co.	
	Stiles Ranson D Mary K h	Community Directory Co.	
1965	STILES RANSOM D (MARY K) H	Community Directory Co.	
7 LARRY	LN		
<u>Year</u>	<u>Uses</u>	<u>Source</u>	
2006	xxxx	Haines Company, Inc.	Image pg. A10
2000	xxxx	Haines Company, Inc.	
1995	DELAPENA ALBERT	PACIFIC BELL WHITE PAGES	
1991	Metzler B	PACIFIC BELL WHITE PAGES	
	Metzler Alwin J	PACIFIC BELL WHITE PAGES	
1985	CARLSON G I	PACIFIC BELL WHITE PAGES	
1976	Howard Jack	Luskey Blue Book	
1971	Howard Jack Marguerite h	Community Directory Co.	
8 LARRY	LN		
<u>Year</u>	<u>Uses</u>	Source	
2006	NOBLE William	Haines Company, Inc.	Image pg. A10
2000	XXXX	Haines Company, Inc.	
9 LARRY	LN		
<u>Year</u>	<u>Uses</u>	<u>Source</u>	
2006	XXXX	Haines Company, Inc.	Image pg. A10
2000	HRIN Steve J	Haines Company, Inc.	
1991	Hrin Steve J	PACIFIC BELL WHITE PAGES	
	Hrinsin Stephen & Lorna	PACIFIC BELL WHITE PAGES	
10 LARR	Y LN		
<u>Year</u>	<u>Uses</u>	Source	
2000	XXXX	Haines Company, Inc.	

<u>Year</u>	<u>Uses</u>	Source	
1971	Mc Tighe Clyde O Jeanette h	Community Directory Co.	
11 LARRY	' LN		
<u>Year</u>	<u>Uses</u>	Source	
2006	KRAUSE Robert	Haines Company, Inc. Image pg	. A10
2000	xxxx	Haines Company, Inc.	
1995	WEAVER A	PACIFIC BELL WHITE PAGES	
1991	Weaver H	PACIFIC BELL WHITE PAGES	
	Weaver Hank	PACIFIC BELL WHITE PAGES	
1985	WEAVER H	PACIFIC BELL WHITE PAGES	
1971	Clark Floyd Mary h	Community Directory Co.	
12 LARRY	'LN		
<u>Year</u>	<u>Uses</u>	Source	
2006	LOWRY Gary	Haines Company, Inc. Image pg	. A10
2000	XXXX	Haines Company, Inc.	
1985	ADAMS MARGARET J	PACIFIC BELL WHITE PAGES	
1980	Giles E	Pacific Telephone	
1976	Gi es Evalina	Luskey Blue Book	
1971	Giles Evalina h	Community Directory Co.	
13 LARRY	LN		
<u>Year</u>	<u>Uses</u>	Source	
2006	RODRIGUEZ Max J	Haines Company, Inc. Image pg	. A10
2000	BATES Jennifer A	Haines Company, Inc.	
1971	Pell Helen I h	Community Directory Co.	
14 LARRY	'LN		
<u>Year</u>	<u>Uses</u>	Source	
2000	XXXX	Haines Company, Inc.	
1995	SANCHEZ E&S	PACIFIC BELL WHITE PAGES	
1991	Hargrave Ken	PACIFIC BELL WHITE PAGES	
	Hargrave Jay	PACIFIC BELL WHITE PAGES	
1985	HARGRAVE JAY	PACIFIC BELL WHITE PAGES	
1971	Hargrave Jay h	Community Directory Co.	

LARRY ST

1 LARRY ST

<u>Year</u> <u>Uses</u> <u>Source</u>

1995 ETTINGHAUSEN G PACIFIC BELL WHITE PAGES

LAURIE LN

8 LAURIE LN

YearUsesSource1992From La Jolla Telephones CallPACIFIC BELL WHITE PAGESFrom Escondido CallPACIFIC BELL WHITE PAGES

Hoehn Honda PACIFIC BELL WHITE PAGES
Hoehn Curtis PACIFIC BELL WHITE PAGES

LORI LN

8 LORI LN

<u>Year</u> <u>Uses</u> <u>Source</u>

1995 DAVID C & NORMA E PACIFIC BELL WHITE PAGES

10 LORI LN

<u>Year</u> <u>Uses</u> <u>Source</u>

1992 Thompson Jas L PACIFIC BELL WHITE PAGES

LORRY LN

9 LORRY LN

<u>Year Uses</u> <u>Source</u>

1985 HRIN STEVE J PACIFIC BELL WHITE PAGES

N ESCONDIDO BLVD

2350 N ESCONDIDO BLVD

<u>Year</u> <u>Uses</u> <u>Source</u>

1991 Kelley JF PACIFIC BELL WHITE PAGES

S CENTRE CITY PKY

2329 S CENTRE CITY PKY

<u>Year</u> <u>Uses</u> <u>Source</u>

2006 WOODYS SPORTS BUNKER Haines Company, Inc. Image pg. A11

<u>Year</u>	<u>Uses</u>	Source
1995	II Palazzo	PACIFIC BELL WHITE PAGES
	Her Brooks L Shalfman Iler Palkowitz & Dolt attys	PACIFIC BELL WHITE PAGES
1991	Coach Bar & Grill	PACIFIC BELL WHITE PAGES
1985	CASK N CLEAVER	PACIFIC BELL WHITE PAGES

S ESCONDIDO BLVD

2162 S ESCONDIDO BLVD

<u>Year</u>	<u>Uses</u>	<u>Source</u>	
2006	PARREIRA Chad	Haines Company, Inc.	Image pg. A1
1995	J M	PACIFIC BELL WHITE PAGES	
1991	Lott W N	PACIFIC BELL WHITE PAGES	
1985	JARVIS J M	PACIFIC BELL WHITE PAGES	
	LOTT W N	PACIFIC BELL WHITE PAGES	
1965	GOULD HELEN W MRS (HILLTOP NURSERY SCHOOL) R	Community Directory Co.	
	HILLTOP NURSERY SCHOOL (HELEN W GOULD)	Community Directory Co.	
1962	Sherman Adah Mrs Shermans Hilltop Nursery School r	Community Directory Co.	
	Sherman John Adah V h	Community Directory Co.	
	SHERMANS HILLTOP NURSERY SCHOOL Adah Sherman	Community Directory Co.	

S Escondido Blvd

2200 S Escondido Blvd

<u>Year</u>	<u>Uses</u>	<u>Source</u>
2014	HARMON VIOLA P	EDR Digital Archive
	HARMON VIOLA P	EDR Digital Archive
2010	HARMON VIOLA P	EDR Digital Archive
	HARMON VIOLA P	EDR Digital Archive

S ESCONDIDO BLVD

2200 S ESCONDIDO BLVD

<u>Year</u>	<u>Uses</u>	<u>Source</u>	
2006	CREATIVE HANDCRAFTS	Haines Company, Inc.	Image pg. A1
	KITCHEN NOOK CONSIGNMENT	Haines Company, Inc.	Image pg. A1
	ANGEL ROOM	Haines Company, Inc.	Image pg. A1
1995	Kitchen Tune Un	PACIFIC BELL WHITE PAGES	

<u>Year</u>	<u>Uses</u>	<u>Source</u>
1995	No Charge To Calling Party	PACIFIC BELL WHITE PAGES
	Kitchen Tune Up PO Box 1387 Julian	PACIFIC BELL WHITE PAGES
	Kitchen Pottery The	PACIFIC BELL WHITE PAGES
	Kitchen Nook Consignment	PACIFIC BELL WHITE PAGES
	Creative Hydro Seed	PACIFIC BELL WHITE PAGES
	CRE ATIVE HAN DCRAFTS	PACIFIC BELL WHITE PAGES
1991	Creative Hydro Seed	PACIFIC BELL WHITE PAGES
	Creative Home Improvements	PACIFIC BELL WHITE PAGES
	CRE ATIVE HAN DCRAFTS	PACIFIC BELL WHITE PAGES
1985	CREATIVE HANDCRAFTS	PACIFIC BELL WHITE PAGES
1965	JOHN SHERMAN JR PRES	Community Directory Co.
1962	Sherman John jir Georgia A masonry	Community Directory Co.

2208 S ESCONDIDO BLVD

<u>Year</u>	<u>Uses</u>	<u>Source</u>	
2006	ROBERTS Janet	Haines Company, Inc.	Image pg. A1
1965	GUNDERSON HOWARD H (MARIA) H	Community Directory Co.	
1962	Bothe Adolph Jack Gwen aerowkr h	Community Directory Co.	
	Frost Marguerite Mrs r	Community Directory Co.	

2210 S ESCONDIDO BLVD

<u>Year</u>	<u>Uses</u>	<u>Source</u>	
2006	xxxx	Haines Company, Inc.	Image pg. A1
1995	JAGLO KIM A	PACIFIC BELL WHITE PAGES	
1991	Jago RE	PACIFIC BELL WHITE PAGES	
1985	JAGO R E	PACIFIC BELL WHITE PAGES	
1976	Jago RE Dorothy	Luskey Blue Book	
1971	Jago Robt E Dorothy M wldr h	Community Directory Co.	
1965	JAGO ROBT E (DOROTHY) WLDR H	Community Directory Co.	
1962	Jago Robt E Dorothy M wldr h	Community Directory Co.	

S Escondido Blvd

2224 S Escondido Blvd

<u>Year</u>	<u>Uses</u>	<u>Source</u>
2014	FRANKS WELDING SERVICE INC	EDR Digital Archive
	FRANKS WELDING SERVICE INC	EDR Digital Archive
2010	FRANKS WELDING SERVICE INC	EDR Digital Archive
	FRANKS WELDING SERVICE INC	EDR Digital Archive

S ESCONDIDO BLVD

2224 S ESCONDIDO BLVD

<u>Year</u>	<u>Uses</u>	<u>Source</u>	
2006	FRANKS WELDING SERVICE	Haines Company, Inc.	Image pg. A1
1991	FRANKS W E LDIN G S E RVICE	PACIFIC BELL WHITE PAGES	
1985	FRANK S WELDING SERVICE	PACIFIC BELL WHITE PAGES	
1976	Franks Welding Service	Luskey Blue Book	
1971	Franks Welding Service	Community Directory Co.	
1965	FRANK S WELDING SERVICE	Community Directory Co.	
1962	Etem Frank J Dorothy L wldr	Community Directory Co.	

S Escondido Blvd

2234 S Escondido Blvd

<u>Year</u>	<u>Uses</u>	<u>Source</u>
2014	CALTAGIRONE JR RICHARD	EDR Digital Archive
	CALTAGIRONE JR RICHARD	EDR Digital Archive
2010	CALTAGIRONE JR RICHARD	EDR Digital Archive
	LEVIS TIRES	EDR Digital Archive
	CALTAGIRONE JR RICHARD	EDR Digital Archive
	LEVIS TIRES	EDR Digital Archive

S ESCONDIDO BLVD

2234 S ESCONDIDO BLVD

<u>Year</u>	<u>Uses</u>	<u>Source</u>	
2006	LEVIS TIRES	Haines Company, Inc.	Image pg. A1
	RICKS TIRE	Haines Company, Inc.	Image pg. A1

S Escondido Blvd

2234 S Escondido Blvd

<u>Year</u>	<u>Uses</u>	<u>Source</u>	
2006	LEVIS TIRES	Haines Company, Inc.	Image pg. A1
	RICKS TIRE	Haines Company, Inc.	Image pg. A1
2000	RICKS TIRE	Haines Company, Inc.	
1985	ADVANCE TIRE SALES	PACIFIC BELL WHITE PAGES	

S ESCONDIDO BLVD

2234 S ESCONDIDO BLVD

<u>Year</u> <u>Uses</u>	<u>Source</u>
-------------------------	---------------

1985 ADVANCE TIRE SALES PACIFIC BELL WHITE PAGES

S Escondido Blvd

2234 S Escondido Blvd

<u>Year</u>	<u>Uses</u>	<u>Source</u>
1980	Joslin Associates Realty Inc	Pacific Telephone
1976	Campbell Escondido Refrigeration Inc air conditioning	Luskey Blue Book

S ESCONDIDO BLVD

2234 S ESCONDIDO BLVD

<u>Year</u>	<u>Uses</u>	<u>Source</u>
1976	Campbell Escondido Refrigeration Inc air conditioning	Luskey Blue Book
1971	Campbell Norris H Rosye P Campell Escondido Refrigeration r	Community Directory Co.
	CAMPBELL ESCONDIDO REFRIGERATION N H Campbell P L Hammer	Community Directory Co.

S Escondido Blvd

2234 S Escondido Blvd

<u>Year</u>	<u>Uses</u>	<u>Source</u>
1971	CAMPBELL ESCONDIDO REFRIGERATION N H Campbell P L Hammer	Community Directory Co.
	Campbell Norris H Rosye P Campell Escondido Refrigeration r	Community Directory Co.
1965	CAMPBELL ESCONDIDO REFRIGERATION (N H CAMPBELL P L HAMMER)	Community Directory Co.
	CAMPBELL NORRIS H (ROSYE) (CAMPBELL REFRIGERATION SERVICE) R	Community Directory Co.

S ESCONDIDO BLVD

2234 S ESCONDIDO BLVD

<u>Year</u>	<u>Uses</u>	<u>Source</u>
1965	CAMPBELL NORRIS H (ROSYE) (CAMPBELL REFRIGERATION SERVICE) R	Community Directory Co.
	CAMPBELL ESCONDIDO REFRIGERATION (N H CAMPBELL P L HAMMER)	Community Directory Co.
1962	CAMPBELL ESCONDIDO REFRIGERATION. N H Campbell P L Hammer	Community Directory Co.
	Campbell Norris H Rosye P Campbell Refrigeration Service r	Community Directory Co.

S Escondido Blvd

2234 S Escondido Blvd

<u>Year</u>	<u>Uses</u>	<u>Source</u>
1962	CAMPBELL ESCONDIDO REFRIGERATION. N H Campbell P L Hammer	Community Directory Co.
	Campbell Norris H Rosye P Campbell Refrigeration Service r	Community Directory Co.

S ESCONDIDO BLVD

2242 S ESCONDIDO BLVD

<u>Year</u>	<u>Uses</u>	<u>Source</u>
1965	ROGERS ROBT W (ERNESTINE) CONTR	Community Directory Co.

2246 S ESCONDIDO BLVD

<u>Year</u>	<u>Uses</u>	<u>Source</u>
1985	FOREMOST INS AGCY	PACIFIC BELL WHITE PAGES
	TRANSAMERICA OCCIDENTAL LIFE INSURANCE COMPANY SAN DIEGO BRANCH OFFICE	PACIFIC BELL WHITE PAGES
	TRANSAMERICA LIFE INSURANCE CO	PACIFIC BELL WHITE PAGES
	ELTIOTT THOMAS F CLU TRANSAMERICA OCCIDENTAL LIFE INSURANCE COMPANY	PACIFIC BELL WHITE PAGES
	E & A INSURANCE WORLD	PACIFIC BELL WHITE PAGES
1976	Joslin & Assoc Rity Inc	Luskey Blue Book
1971	Discount House of Imports	Community Directory Co.

<u>Year</u> <u>Uses</u> <u>Source</u>

1962 Beyerle Robt A plmbr Community Directory Co.

S Escondido Blvd

2250 S Escondido Blvd

<u>Year</u>	<u>Uses</u>	<u>Source</u>
2014	ANNY NAILS	EDR Digital Archive
	RAFOU ENTERPRISES INC	EDR Digital Archive
	CONTINENTAL CLEANERS	EDR Digital Archive
	GLUTEN NOT INCLUDED INC	EDR Digital Archive
	MOHNACKY ANIMAL HOSP OF ESCOND	EDR Digital Archive
	A1 LIQUOR	EDR Digital Archive
	1ST KLASS PET SALON	EDR Digital Archive
	RAFOU ENTERPRISES INC	EDR Digital Archive
	ANNY NAILS	EDR Digital Archive
	GLUTEN NOT INCLUDED INC	EDR Digital Archive
	CONTINENTAL CLEANERS	EDR Digital Archive
	MOHNACKY ANIMAL HOSP OF ESCOND	EDR Digital Archive
	A1 LIQUOR	EDR Digital Archive
	1ST KLASS PET SALON	EDR Digital Archive
2010	1ST KLASS PET SALON	EDR Digital Archive
	PAYLESS RADIATORS	EDR Digital Archive
	MOHNACKY ANIMAL HOSP OF ESCOND	EDR Digital Archive
	PARTY ONU INC	EDR Digital Archive
	GLUTEN NOT INCLUDED INC	EDR Digital Archive
	HELP U SELL BALDWIN REALTY	EDR Digital Archive
	LOTTERY TICKET SALES	EDR Digital Archive
	CONTINENTAL CLEANERS	EDR Digital Archive
	FUTURE TECH ENTERPRISE INC	EDR Digital Archive
	ANNY NAILS	EDR Digital Archive
	GALAXY SPORTS DINER	EDR Digital Archive
	RAFOU ENTERPRISES INC	EDR Digital Archive
	1ST KLASS PET SALON	EDR Digital Archive
	PAYLESS RADIATORS	EDR Digital Archive
	MOHNACKY ANIMAL HOSP OF ESCOND	EDR Digital Archive
	PARTY ONU INC	EDR Digital Archive

<u>Year</u>	<u>Uses</u>	<u>Source</u>
2010	GLUTEN NOT INCLUDED INC	EDR Digital Archive
	HELP U SELL BALDWIN REALTY	EDR Digital Archive
	LOTTERY TICKET SALES	EDR Digital Archive
	CONTINENTAL CLEANERS	EDR Digital Archive
	GALAXY SPORTS DINER	EDR Digital Archive
	RAFOU ENTERPRISES INC	EDR Digital Archive
	ANNY NAILS	EDR Digital Archive
	FUTURE TECH ENTERPRISE INC	EDR Digital Archive

S ESCONDIDO BLVD

2250 S ESCONDIDO BLVD

<u>Year</u>	<u>Uses</u>	Source	
2006	MICRODEX COMPUTERS ESCONDO OFC	Haines Company, Inc.	Image pg. A1
	MOHNACKY ANIMAL HSPTL ESCONDO	Haines Company, Inc.	Image pg. A1
	1ST KLASS PET SALON	Haines Company, Inc.	Image pg. A1
	A 1 SUPER 7 LIQUOR & MARKET	Haines Company, Inc.	Image pg. A1
	ANNY NAILS	Haines Company, Inc.	Image pg. A1
	CONTL CLEANERS	Haines Company, Inc.	Image pg. A1
	HELP U SELL BALDWIN REALTY	Haines Company, Inc.	Image pg. A1
	HOTSHOT BURGERS	Haines Company, Inc.	Image pg. A1
	LOTTERY TCKT SLS A 1 SPR 7	Haines Company, Inc.	Image pg. A1
	MICRO DEX COMPUTERS ESCNDO OFC	Haines Company, Inc.	Image pg. A1
1995	BROOKS BOOKKE E PIN G & TAX S E RVICE	PACIFIC BELL WHITE PAGES	
	Escandido Ofc	PACIFIC BELL WHITE PAGES	
	Micro Dex Computers Escondido Ofc	PACIFIC BELL WHITE PAGES	
	OB Js Levl Recycling Center	PACIFIC BELL WHITE PAGES	
1992	Ell lott Thomas F CLU Transamerica Occidental Life Insurance Company	PACIFIC BELL WHITE PAGES	
1991	Curtis Mathes Rentals	PACIFIC BELL WHITE PAGES	
	Hi Tech Auto Parts Performance & Stoclc Accessories	PACIFIC BELL WHITE PAGES	
	Video Dollar Day	PACIFIC BELL WHITE PAGES	

2258 S ESCONDIDO BLVD

<u>Year</u>	<u>Uses</u>	<u>Source</u>
1965	WALLY S UNION SERVICE	Community Directory Co.
1962	Dicks Union Service	Community Directory Co.

S Escondido Blvd

2306 S Escondido Blvd

<u>Year</u>	<u>Uses</u>	<u>Source</u>
2014	AM PM 1948	EDR Digital Archive
	DANIEL AND MATTHEW PARTNERSHIP	EDR Digital Archive
	SALAM AUDESH ZORA	EDR Digital Archive
	AM PM 1948	EDR Digital Archive
	DANIEL AND MATTHEW PARTNERSHIP	EDR Digital Archive
	SALAM AUDESH ZORA	EDR Digital Archive
2010	DANIEL AND MATTHEW PARTNERSHIP	EDR Digital Archive
	3SW LLC	EDR Digital Archive
	SALAM AUDESH ZORA	EDR Digital Archive
	DANIEL AND MATTHEW PARTNERSHIP	EDR Digital Archive
	3SW LLC	EDR Digital Archive
	SALAM AUDESH ZORA	EDR Digital Archive

S ESCONDIDO BLVD

2306 S ESCONDIDO BLVD

<u>Year</u>	<u>Uses</u>	<u>Source</u>	
2006	DANIEL & MATHEW AM PM	Haines Company, Inc.	Image pg. A1
1995	Johns AM PM	PACIFIC BELL WHITE PAGES	
1991	Johns Anita	PACIFIC BELL WHITE PAGES	
	Johns AMPM	PACIFIC BELL WHITE PAGES	
1985	TOLLISON DAVID V ARCO	PACIFIC BELL WHITE PAGES	
	DAVE S ARCO	PACIFIC BELL WHITE PAGES	
1976	Bills Arco	Luskey Blue Book	
1971	JEFFS ARCO SERVICE Jeff Mitchell	Community Directory Co.	
1965	TOM S RICHFIELD SERVICE (T L TOM BRITTAIN)	Community Directory Co.	

2320 S ESCONDIDO BLVD

<u>Year</u>	<u>Uses</u>	<u>Source</u>
1995	Pacific Panorama	PACIFIC BELL WHITE PAGES
1985	A-L LIQUORS & JR MARKET	PACIFIC BELL WHITE PAGES
1976	A 1 Liquors	Luskey Blue Book

2322 S ESCONDIDO BLVD

<u>Year</u>	<u>Uses</u>	Source	
2006	ADULT VIDEO SPCLST	Haines Company, Inc.	Image pg. A1

2328 S ESCONDIDO BLVD

<u>Year</u>	<u>Uses</u>	Source	
2006	SUNSET LOUNGE	Haines Company, Inc.	Image pg. A1
1991	Sunset Mobile Music	PACIFIC BELL WHITE PAGES	
	Sunset Lounge	PACIFIC BELL WHITE PAGES	
1985	SUNSET LOUNGE	PACIFIC BELL WHITE PAGES	
1976	Mr Pauls	Luskey Blue Book	
	Mississippi Room The cocktail lounge	Luskey Blue Book	
1971	Pink Pig Barbeque	Community Directory Co.	
	Hut Restaurant	Community Directory Co.	

2330 S ESCONDIDO BLVD

<u>Year</u>	<u>Uses</u>	<u>Source</u>
1971	Wooden Shoe	Community Directory Co.
1965	WOODEN SHOE	Community Directory Co.

2336 S ESCONDIDO BLVD

<u>Year</u>	<u>Uses</u>	<u>Source</u>	
2006	MEDITERAN MOTEL	Haines Company, Inc.	Image pg. A1
	PATEL Jatin B	Haines Company, Inc.	Image pg. A1
	MOTEL MEDITERAN	Haines Company, Inc.	Image pg. A1
1991	Mediteran Motel	PACIFIC BELL WHITE PAGES	
	Mediterranean Pool & Spa Service Ocnsd	PACIFIC BELL WHITE PAGES	
	Zivku Jon	PACIFIC BELL WHITE PAGES	
1971	ORANGE GROVE MOTEL Wm F and Elizabeth J Morris	Community Directory Co.	

TARGET PROPERTY: ADDRESS NOT IDENTIFIED IN RESEARCH SOURCE

The following Target Property addresses were researched for this report, and the addresses were not identified in the research source.

Address Researched	Address Not Identified in Research Source
2222 S. Escondido Blvd	2014, 2010, 1995, 1992, 1991, 1989, 1984, 1976, 1975, 1971, 1970, 1966, 1965, 1962, 1961, 1960, 1956, 1955, 1952, 1950, 1948, 1945, 1943, 1940, 1938, 1933, 1927, 1921, 1907, 1903

ADJOINING PROPERTY: ADDRESSES NOT IDENTIFIED IN RESEARCH SOURCE

The following Adjoining Property addresses were researched for this report, and the addresses were not identified in research source.

Address Researched	Address Not Identified in Research Source
01 CREST RD	2014, 2010, 2006, 2000, 1995, 1991, 1989, 1985, 1984, 1980, 1976, 1975, 1971, 1970, 1966, 1965, 1962, 1961, 1960, 1956, 1955, 1952, 1950, 1948, 1945, 1943, 1940, 1938, 1933, 1927, 1921, 1907, 1903
010 CREST RD	2014, 2010, 2006, 2000, 1995, 1992, 1989, 1985, 1984, 1980, 1976, 1975, 1971, 1970, 1966, 1965, 1962, 1961, 1960, 1956, 1955, 1952, 1950, 1948, 1945, 1943, 1940, 1938, 1933, 1927, 1921, 1907, 1903
1 ACACIA LN	2014, 2010, 2006, 1995, 1992, 1991, 1989, 1984, 1980, 1976, 1975, 1971, 1970, 1966, 1962, 1961, 1960, 1956, 1955, 1952, 1950, 1948, 1945, 1943, 1940, 1938, 1933, 1927, 1921, 1907, 1903
1 LA I IERRA LN	2014, 2010, 2006, 2000, 1995, 1992, 1991, 1989, 1985, 1984, 1980, 1975, 1971, 1970, 1966, 1965, 1962, 1961, 1960, 1956, 1955, 1952, 1950, 1948, 1945, 1943, 1940, 1938, 1933, 1927, 1921, 1907, 1903
1 LARRY LN	2014, 2010, 1992, 1991, 1989, 1985, 1984, 1980, 1976, 1975, 1970, 1966, 1965, 1962, 1961, 1960, 1956, 1955, 1952, 1950, 1948, 1945, 1943, 1940, 1938, 1933, 1927, 1921, 1907, 1903
1 LARRY ST	2014, 2010, 2006, 2000, 1992, 1991, 1989, 1985, 1984, 1980, 1976, 1975, 1971, 1970, 1966, 1965, 1962, 1961, 1960, 1956, 1955, 1952, 1950, 1948, 1945, 1943, 1940, 1938, 1933, 1927, 1921, 1907, 1903
10 ACACIA LN	2014, 2010, 2006, 1995, 1992, 1991, 1989, 1985, 1984, 1975, 1970, 1966, 1965, 1962, 1961, 1960, 1956, 1955, 1952, 1950, 1948, 1945, 1943, 1940, 1938, 1933, 1927, 1921, 1907, 1903
10 CANYON DR	2014, 2010, 2006, 2000, 1995, 1992, 1989, 1985, 1984, 1980, 1976, 1975, 1971, 1970, 1966, 1965, 1962, 1961, 1960, 1956, 1955, 1952, 1950, 1948, 1945, 1943, 1940, 1938, 1933, 1927, 1921, 1907, 1903
10 CANYON LN	2014, 2010, 2006, 1995, 1992, 1991, 1989, 1985, 1984, 1980, 1976, 1975, 1971, 1970, 1966, 1965, 1962, 1961, 1960, 1956, 1955, 1952, 1950, 1948, 1945, 1943, 1940, 1938, 1933, 1927, 1921, 1907, 1903
10 CREST DR	2014, 2010, 1992, 1989, 1984, 1980, 1976, 1975, 1970, 1966, 1965, 1962, 1961, 1960, 1956, 1955, 1952, 1950, 1948, 1945, 1943, 1940, 1938, 1933, 1927, 1921, 1907, 1903
10 LARRY LN	2014, 2010, 2006, 1995, 1992, 1991, 1989, 1985, 1984, 1980, 1976, 1975, 1970, 1966, 1965, 1962, 1961, 1960, 1956, 1955, 1952, 1950, 1948, 1945, 1943, 1940, 1938, 1933, 1927, 1921, 1907, 1903

Address Researched	Address Not Identified in Research Source
10 LORI LN	2014, 2010, 2006, 2000, 1995, 1991, 1989, 1985, 1984, 1980, 1976, 1975, 1971, 1970, 1966, 1965, 1962, 1961, 1960, 1956, 1955, 1952, 1950, 1948, 1945, 1943, 1940, 1938, 1933, 1927, 1921, 1907, 1903
11 ACACIA LN	2014, 2010, 2006, 2000, 1995, 1992, 1989, 1984, 1975, 1970, 1966, 1965, 1962, 1961, 1960, 1956, 1955, 1952, 1950, 1948, 1945, 1943, 1940, 1938, 1933, 1927, 1921, 1907, 1903
11 CANYON LN	2014, 2010, 2006, 1995, 1992, 1991, 1989, 1985, 1984, 1980, 1976, 1975, 1971, 1970, 1966, 1965, 1962, 1961, 1960, 1956, 1955, 1952, 1950, 1948, 1945, 1943, 1940, 1938, 1933, 1927, 1921, 1907, 1903
11 LARRY LN	2014, 2010, 1992, 1989, 1984, 1980, 1976, 1975, 1970, 1966, 1965, 1962, 1961, 1960, 1956, 1955, 1952, 1950, 1948, 1945, 1943, 1940, 1938, 1933, 1927, 1921, 1907, 1903
12 ACACIA LN	2014, 2010, 2006, 1995, 1992, 1989, 1984, 1980, 1975, 1970, 1966, 1965, 1962, 1961, 1960, 1956, 1955, 1952, 1950, 1948, 1945, 1943, 1940, 1938, 1933, 1927, 1921, 1907, 1903
12 Acacia Ln	2010, 2006, 2000, 1995, 1992, 1991, 1989, 1985, 1984, 1980, 1976, 1975, 1971, 1970, 1966, 1965, 1962, 1961, 1960, 1956, 1955, 1952, 1950, 1948, 1945, 1943, 1940, 1938, 1933, 1927, 1921, 1907, 1903
12 Acacia Ln	2010, 2006, 2000, 1995, 1992, 1991, 1989, 1985, 1984, 1980, 1976, 1975, 1971, 1970, 1966, 1965, 1962, 1961, 1960, 1956, 1955, 1952, 1950, 1948, 1945, 1943, 1940, 1938, 1933, 1927, 1921, 1907, 1903
12 CANYON LN	2014, 2010, 2006, 1995, 1992, 1989, 1984, 1980, 1976, 1975, 1971, 1970, 1966, 1965, 1962, 1961, 1960, 1956, 1955, 1952, 1950, 1948, 1945, 1943, 1940, 1938, 1933, 1927, 1921, 1907, 1903
12 CREST DR	2014, 2010, 1995, 1992, 1991, 1989, 1985, 1984, 1980, 1976, 1975, 1970, 1966, 1965, 1962, 1961, 1960, 1956, 1955, 1952, 1950, 1948, 1945, 1943, 1940, 1938, 1933, 1927, 1921, 1907, 1903
12 LARRY LN	2014, 2010, 1995, 1992, 1991, 1989, 1984, 1975, 1970, 1966, 1965, 1962, 1961, 1960, 1956, 1955, 1952, 1950, 1948, 1945, 1943, 1940, 1938, 1933, 1927, 1921, 1907, 1903
13 ACACIA LN	2014, 2010, 1995, 1992, 1991, 1989, 1985, 1984, 1980, 1976, 1975, 1971, 1970, 1966, 1962, 1961, 1960, 1956, 1955, 1952, 1950, 1948, 1945, 1943, 1940, 1938, 1933, 1927, 1921, 1907, 1903
13 CANYON LN	2014, 2010, 1995, 1992, 1991, 1989, 1985, 1984, 1980, 1976, 1975, 1971, 1970, 1966, 1965, 1962, 1961, 1960, 1956, 1955, 1952, 1950, 1948, 1945, 1943, 1940, 1938, 1933, 1927, 1921, 1907, 1903
13 LARRY LN	2014, 2010, 1995, 1992, 1991, 1989, 1985, 1984, 1980, 1976, 1975, 1970, 1966, 1965, 1962, 1961, 1960, 1956, 1955, 1952, 1950, 1948, 1945, 1943, 1940, 1938, 1933, 1927, 1921, 1907, 1903
14 ACACIA LN	2014, 2010, 1992, 1991, 1989, 1985, 1984, 1980, 1976, 1975, 1970, 1966, 1962, 1961, 1960, 1956, 1955, 1952, 1950, 1948, 1945, 1943, 1940, 1938, 1933, 1927, 1921, 1907, 1903
14 CANYON LN	2014, 2010, 2006, 1995, 1992, 1991, 1989, 1985, 1984, 1980, 1975, 1971, 1970, 1966, 1965, 1962, 1961, 1960, 1956, 1955, 1952, 1950, 1948, 1945, 1943, 1940, 1938, 1933, 1927, 1921, 1907, 1903
14 CREST DR	2014, 2010, 1995, 1992, 1989, 1985, 1984, 1980, 1976, 1975, 1970, 1966, 1962, 1961, 1960, 1956, 1955, 1952, 1950, 1948, 1945, 1943, 1940, 1938, 1933, 1927, 1921, 1907, 1903
14 LARRY LN	2014, 2010, 2006, 1992, 1989, 1984, 1980, 1976, 1975, 1970, 1966, 1965, 1962, 1961, 1960, 1956, 1955, 1952, 1950, 1948, 1945, 1943, 1940, 1938, 1933, 1927, 1921, 1907, 1903

Address Researched	Address Not Identified in Research Source
15 CANYON LN	2014, 2010, 2006, 1995, 1992, 1989, 1984, 1980, 1976, 1975, 1971, 1970, 1966, 1965, 1962, 1961, 1960, 1956, 1955, 1952, 1950, 1948, 1945, 1943, 1940, 1938, 1933, 1927, 1921, 1907, 1903
15 CANYON RD	2014, 2010, 2006, 2000, 1995, 1991, 1989, 1985, 1984, 1980, 1976, 1975, 1971, 1970, 1966, 1965, 1962, 1961, 1960, 1956, 1955, 1952, 1950, 1948, 1945, 1943, 1940, 1938, 1933, 1927, 1921, 1907, 1903
15 CREST DR	2014, 2010, 2006, 1995, 1992, 1991, 1989, 1984, 1976, 1975, 1970, 1966, 1962, 1961, 1960, 1956, 1955, 1952, 1950, 1948, 1945, 1943, 1940, 1938, 1933, 1927, 1921, 1907, 1903
16 CANYON LN	2014, 2010, 2006, 2000, 1995, 1992, 1989, 1985, 1984, 1980, 1976, 1975, 1971, 1970, 1966, 1965, 1962, 1961, 1960, 1956, 1955, 1952, 1950, 1948, 1945, 1943, 1940, 1938, 1933, 1927, 1921, 1907, 1903
16 CANYON RD	2014, 2010, 2006, 2000, 1995, 1991, 1989, 1985, 1984, 1980, 1976, 1975, 1971, 1970, 1966, 1965, 1962, 1961, 1960, 1956, 1955, 1952, 1950, 1948, 1945, 1943, 1940, 1938, 1933, 1927, 1921, 1907, 1903
16 CREST DR	2014, 2010, 2006, 1995, 1992, 1989, 1985, 1984, 1976, 1975, 1970, 1966, 1965, 1962, 1961, 1960, 1956, 1955, 1952, 1950, 1948, 1945, 1943, 1940, 1938, 1933, 1927, 1921, 1907, 1903
17 CANYON LN	2014, 2010, 2006, 1995, 1992, 1989, 1985, 1984, 1980, 1976, 1975, 1971, 1970, 1966, 1965, 1962, 1961, 1960, 1956, 1955, 1952, 1950, 1948, 1945, 1943, 1940, 1938, 1933, 1927, 1921, 1907, 1903
17 CREST DR	2014, 2010, 2006, 1995, 1992, 1989, 1985, 1984, 1975, 1970, 1966, 1962, 1961, 1960, 1956, 1955, 1952, 1950, 1948, 1945, 1943, 1940, 1938, 1933, 1927, 1921, 1907, 1903
18 CANYON LN	2014, 2010, 2006, 1995, 1992, 1989, 1985, 1984, 1980, 1976, 1975, 1971, 1970, 1966, 1965, 1962, 1961, 1960, 1956, 1955, 1952, 1950, 1948, 1945, 1943, 1940, 1938, 1933, 1927, 1921, 1907, 1903
18 CREST DR	2014, 2010, 2006, 1995, 1992, 1991, 1989, 1985, 1984, 1980, 1976, 1975, 1970, 1966, 1962, 1961, 1960, 1956, 1955, 1952, 1950, 1948, 1945, 1943, 1940, 1938, 1933, 1927, 1921, 1907, 1903
19 CANYON LN	2014, 2010, 2006, 1995, 1992, 1991, 1989, 1984, 1980, 1975, 1971, 1970, 1966, 1965, 1962, 1961, 1960, 1956, 1955, 1952, 1950, 1948, 1945, 1943, 1940, 1938, 1933, 1927, 1921, 1907, 1903
19 CREST DR	2014, 2010, 2006, 1995, 1992, 1991, 1989, 1985, 1984, 1975, 1970, 1966, 1962, 1961, 1960, 1956, 1955, 1952, 1950, 1948, 1945, 1943, 1940, 1938, 1933, 1927, 1921, 1907, 1903
2 ACACIA AVE	2014, 2010, 2006, 2000, 1992, 1989, 1985, 1984, 1980, 1976, 1975, 1971, 1970, 1966, 1965, 1962, 1961, 1960, 1956, 1955, 1952, 1950, 1948, 1945, 1943, 1940, 1938, 1933, 1927, 1921, 1907, 1903
2 ACACIA LN	2014, 2010, 1995, 1992, 1991, 1989, 1985, 1984, 1975, 1970, 1966, 1965, 1962, 1961, 1960, 1956, 1955, 1952, 1950, 1948, 1945, 1943, 1940, 1938, 1933, 1927, 1921, 1907, 1903
2 ACACIA WAY	2014, 2010, 2006, 2000, 1995, 1992, 1991, 1989, 1985, 1984, 1980, 1976, 1975, 1971, 1970, 1966, 1962, 1961, 1960, 1956, 1955, 1952, 1950, 1948, 1945, 1943, 1940, 1938, 1933, 1927, 1921, 1907, 1903
2 CREST DR	2014, 2010, 2006, 1995, 1992, 1991, 1989, 1984, 1980, 1976, 1975, 1970, 1966, 1962, 1961, 1960, 1956, 1955, 1952, 1950, 1948, 1945, 1943, 1940, 1938, 1933, 1927, 1921, 1907, 1903
2 Crest Dr	2014, 2006, 2000, 1995, 1992, 1991, 1989, 1985, 1984, 1980, 1976, 1975, 1971, 1970, 1966, 1965, 1962, 1961, 1960, 1956, 1955, 1952, 1950, 1948, 1945, 1940, 1938, 1933, 1927, 1921, 1907, 1903

Address Researched	Address Not Identified in Research Source
2 Crest Dr	2014, 2006, 2000, 1995, 1992, 1991, 1989, 1985, 1984, 1980, 1976, 1975, 1971, 1970, 1966, 1965, 1962, 1961, 1960, 1956, 1955, 1952, 1950, 1948, 1945, 1943, 1940, 1938, 1933, 1927, 1921, 1907, 1903
2 CREST DR W	2014, 2010, 2006, 2000, 1992, 1991, 1989, 1985, 1984, 1980, 1976, 1975, 1971, 1970, 1966, 1965, 1962, 1961, 1960, 1956, 1955, 1952, 1950, 1948, 1945, 1943, 1940, 1938, 1933, 1927, 1921, 1907, 1903
2 LARRY LN	2014, 2010, 1995, 1992, 1991, 1989, 1984, 1980, 1976, 1975, 1970, 1966, 1962, 1961, 1960, 1956, 1955, 1952, 1950, 1948, 1945, 1943, 1940, 1938, 1933, 1927, 1921, 1907, 1903
20 CANYON LN	2014, 2010, 2006, 1995, 1992, 1989, 1985, 1984, 1980, 1976, 1975, 1971, 1970, 1966, 1965, 1962, 1961, 1960, 1956, 1955, 1952, 1950, 1948, 1945, 1943, 1940, 1938, 1933, 1927, 1921, 1907, 1903
20 CREST DR	2014, 2010, 2006, 1992, 1989, 1985, 1984, 1980, 1976, 1975, 1970, 1966, 1962, 1961, 1960, 1956, 1955, 1952, 1950, 1948, 1945, 1943, 1940, 1938, 1933, 1927, 1921, 1907, 1903
21 CANYON LN	2014, 2010, 2006, 1995, 1992, 1991, 1989, 1985, 1984, 1980, 1976, 1975, 1971, 1970, 1966, 1965, 1962, 1961, 1960, 1956, 1955, 1952, 1950, 1948, 1945, 1943, 1940, 1938, 1933, 1927, 1921, 1907, 1903
21 CREST DR	2014, 2010, 2006, 1995, 1992, 1991, 1989, 1984, 1980, 1976, 1975, 1970, 1966, 1962, 1961, 1960, 1956, 1955, 1952, 1950, 1948, 1945, 1943, 1940, 1938, 1933, 1927, 1921, 1907, 1903
2145 CHARISE ST	2014, 2010, 1995, 1992, 1991, 1989, 1984, 1980, 1976, 1975, 1971, 1970, 1966, 1965, 1962, 1961, 1960, 1956, 1955, 1952, 1950, 1948, 1945, 1943, 1940, 1938, 1933, 1927, 1921, 1907, 1903
2151 CHARISE ST	2014, 2010, 1995, 1992, 1991, 1989, 1985, 1984, 1980, 1976, 1975, 1971, 1970, 1966, 1965, 1962, 1961, 1960, 1956, 1955, 1952, 1950, 1948, 1945, 1943, 1940, 1938, 1933, 1927, 1921, 1907, 1903
2156 DARBY ST	2014, 2010, 1995, 1992, 1989, 1985, 1984, 1980, 1976, 1975, 1971, 1970, 1966, 1965, 1962, 1961, 1960, 1956, 1955, 1952, 1950, 1948, 1945, 1943, 1940, 1938, 1933, 1927, 1921, 1907, 1903
2156 DERBY ST	2014, 2010, 2006, 2000, 1995, 1992, 1991, 1989, 1984, 1980, 1976, 1975, 1971, 1970, 1966, 1965, 1962, 1961, 1960, 1956, 1955, 1952, 1950, 1948, 1945, 1943, 1940, 1938, 1933, 1927, 1921, 1907, 1903
2157 CHARISE ST	2014, 2010, 1995, 1992, 1991, 1989, 1984, 1980, 1976, 1975, 1971, 1970, 1966, 1965, 1962, 1961, 1960, 1956, 1955, 1952, 1950, 1948, 1945, 1943, 1940, 1938, 1933, 1927, 1921, 1907, 1903
2162 DARBY ST	2014, 2010, 1995, 1992, 1991, 1989, 1985, 1984, 1980, 1976, 1975, 1971, 1970, 1966, 1965, 1962, 1961, 1960, 1956, 1955, 1952, 1950, 1948, 1945, 1943, 1940, 1938, 1933, 1927, 1921, 1907, 1903
2162 ESCONDIDO BL S	2014, 2010, 2006, 2000, 1995, 1992, 1991, 1989, 1985, 1984, 1976, 1975, 1971, 1970, 1966, 1965, 1962, 1961, 1960, 1956, 1955, 1952, 1950, 1948, 1945, 1943, 1940, 1938, 1933, 1927, 1921, 1907, 1903
2162 ESCONDIDO BLVD S	2014, 2010, 2006, 1995, 1992, 1991, 1989, 1985, 1984, 1980, 1976, 1975, 1971, 1970, 1966, 1965, 1962, 1961, 1960, 1956, 1955, 1952, 1950, 1948, 1945, 1943, 1940, 1938, 1933, 1927, 1921, 1907, 1903
2162 S ESCONDIDO BLVD	2014, 2010, 2000, 1992, 1989, 1984, 1980, 1976, 1975, 1971, 1970, 1966, 1961, 1960, 1956, 1955, 1952, 1950, 1948, 1945, 1943, 1940, 1938, 1933, 1927, 1921, 1907, 1903
2163 CHARISE ST	2014, 2010, 1995, 1992, 1989, 1985, 1984, 1980, 1976, 1975, 1971, 1970, 1966, 1965, 1962, 1961, 1960, 1956, 1955, 1952, 1950, 1948, 1945, 1943, 1940, 1938, 1933, 1927, 1921, 1907, 1903

Address Researched	Address Not Identified in Research Source
2168 DARBY ST	2014, 2010, 1995, 1992, 1989, 1984, 1980, 1976, 1975, 1971, 1970, 1966, 1965, 1962, 1961, 1960, 1956, 1955, 1952, 1950, 1948, 1945, 1943, 1940, 1938, 1933, 1927, 1921, 1907, 1903
2169 CHARISE ST	2014, 2010, 1992, 1991, 1989, 1985, 1984, 1980, 1976, 1975, 1971, 1970, 1966, 1965, 1962, 1961, 1960, 1956, 1955, 1952, 1950, 1948, 1945, 1943, 1940, 1938, 1933, 1927, 1921, 1907, 1903
2174 DARBY ST	2014, 2010, 1995, 1992, 1991, 1989, 1984, 1980, 1976, 1975, 1971, 1970, 1966, 1965, 1962, 1961, 1960, 1956, 1955, 1952, 1950, 1948, 1945, 1943, 1940, 1938, 1933, 1927, 1921, 1907, 1903
2175 CHARISE ST	2014, 2010, 1995, 1992, 1989, 1985, 1984, 1980, 1976, 1975, 1971, 1970, 1966, 1965, 1962, 1961, 1960, 1956, 1955, 1952, 1950, 1948, 1945, 1943, 1940, 1938, 1933, 1927, 1921, 1907, 1903
2180 DARBY ST	2014, 2010, 1995, 1992, 1991, 1989, 1985, 1984, 1980, 1976, 1975, 1971, 1970, 1966, 1965, 1962, 1961, 1960, 1956, 1955, 1952, 1950, 1948, 1945, 1943, 1940, 1938, 1933, 1927, 1921, 1907, 1903
2181 CHARISE ST	2014, 2010, 1995, 1992, 1991, 1989, 1985, 1984, 1980, 1976, 1975, 1971, 1970, 1966, 1965, 1962, 1961, 1960, 1956, 1955, 1952, 1950, 1948, 1945, 1943, 1940, 1938, 1933, 1927, 1921, 1907, 1903
2186 DARBY ST	2014, 2010, 1995, 1992, 1989, 1985, 1984, 1980, 1976, 1975, 1971, 1970, 1966, 1965, 1962, 1961, 1960, 1956, 1955, 1952, 1950, 1948, 1945, 1943, 1940, 1938, 1933, 1927, 1921, 1907, 1903
2186 Darby St	2006, 2000, 1995, 1992, 1991, 1989, 1985, 1984, 1980, 1976, 1975, 1971, 1970, 1966, 1965, 1962, 1961, 1960, 1956, 1955, 1952, 1950, 1948, 1945, 1943, 1940, 1938, 1933, 1927, 1921, 1907, 1903
2186 Darby St	2006, 2000, 1995, 1992, 1991, 1989, 1985, 1984, 1980, 1976, 1975, 1971, 1970, 1966, 1965, 1962, 1961, 1960, 1956, 1955, 1952, 1950, 1948, 1945, 1943, 1940, 1938, 1933, 1927, 1921, 1907, 1903
22 CREST DR	2014, 2010, 2006, 1995, 1992, 1989, 1984, 1975, 1970, 1966, 1962, 1961, 1960, 1956, 1955, 1952, 1950, 1948, 1945, 1943, 1940, 1938, 1933, 1927, 1921, 1907, 1903
2200 ESCONDIDO BL S	2014, 2010, 2006, 2000, 1995, 1992, 1991, 1989, 1985, 1984, 1976, 1975, 1971, 1970, 1966, 1965, 1962, 1961, 1960, 1956, 1955, 1952, 1950, 1948, 1945, 1943, 1940, 1938, 1933, 1927, 1921, 1907, 1903
2200 ESCONDIDO BLVD S	2014, 2010, 2006, 1995, 1992, 1991, 1989, 1985, 1984, 1980, 1976, 1975, 1971, 1970, 1966, 1965, 1962, 1961, 1960, 1956, 1955, 1952, 1950, 1948, 1945, 1943, 1940, 1938, 1933, 1927, 1921, 1907, 1903
2200 S ESCONDIDO BLVD	2014, 2010, 2000, 1992, 1989, 1984, 1980, 1976, 1975, 1971, 1970, 1966, 1961, 1960, 1956, 1955, 1952, 1950, 1948, 1945, 1943, 1940, 1938, 1933, 1927, 1921, 1907, 1903
2200 S Escondido Blvd	2006, 2000, 1995, 1992, 1991, 1989, 1985, 1984, 1980, 1976, 1975, 1971, 1970, 1966, 1965, 1962, 1961, 1960, 1956, 1955, 1952, 1950, 1948, 1945, 1943, 1940, 1938, 1933, 1927, 1921, 1907, 1903
2200 S Escondido Blvd	2006, 2000, 1995, 1992, 1991, 1989, 1985, 1984, 1980, 1976, 1975, 1971, 1970, 1966, 1965, 1962, 1961, 1960, 1956, 1955, 1952, 1950, 1948, 1945, 1943, 1940, 1938, 1933, 1927, 1921, 1907, 1903
2204 DARBY ST	2014, 2010, 1995, 1992, 1991, 1989, 1985, 1984, 1980, 1976, 1975, 1971, 1970, 1966, 1965, 1962, 1961, 1960, 1956, 1955, 1952, 1950, 1948, 1945, 1943, 1940, 1938, 1933, 1927, 1921, 1907, 1903
2205 CHARISE ST	2014, 2010, 1995, 1992, 1991, 1989, 1985, 1984, 1980, 1976, 1975, 1971, 1970, 1966, 1965, 1962, 1961, 1960, 1956, 1955, 1952, 1950, 1948, 1945, 1943, 1940, 1938, 1933, 1927, 1921, 1907, 1903

Address Researched	Address Not Identified in Research Source
2208 ESCONDIDO BLVD S	2014, 2010, 2006, 1995, 1992, 1991, 1989, 1985, 1984, 1980, 1976, 1975, 1971, 1970, 1966, 1965, 1962, 1961, 1960, 1956, 1955, 1952, 1950, 1948, 1945, 1943, 1940, 1938, 1933, 1927, 1921, 1907, 1903
2208 S ESCONDIDO BLVD	2014, 2010, 2000, 1995, 1992, 1991, 1989, 1985, 1984, 1980, 1976, 1975, 1971, 1970, 1966, 1961, 1960, 1956, 1955, 1952, 1950, 1948, 1945, 1943, 1940, 1938, 1933, 1927, 1921, 1907, 1903
2210 Cranston Dr	2014, 2006, 2000, 1995, 1992, 1991, 1989, 1985, 1984, 1980, 1976, 1975, 1971, 1970, 1966, 1965, 1962, 1961, 1960, 1956, 1955, 1952, 1950, 1948, 1945, 1943, 1940, 1938, 1933, 1927, 1921, 1907, 1903
2210 Cranston Dr	2014, 2006, 2000, 1995, 1992, 1991, 1989, 1985, 1984, 1980, 1976, 1975, 1971, 1970, 1966, 1965, 1962, 1961, 1960, 1956, 1955, 1952, 1950, 1948, 1945, 1943, 1940, 1938, 1933, 1927, 1921, 1907, 1903
2210 DARBY ST	2014, 2010, 2000, 1995, 1992, 1991, 1989, 1985, 1984, 1980, 1976, 1975, 1971, 1970, 1966, 1965, 1962, 1961, 1960, 1956, 1955, 1952, 1950, 1948, 1945, 1943, 1940, 1938, 1933, 1927, 1921, 1907, 1903
2210 ESCONDIDO BL S	2014, 2010, 2006, 2000, 1995, 1992, 1991, 1989, 1985, 1984, 1976, 1975, 1971, 1970, 1966, 1965, 1962, 1961, 1960, 1956, 1955, 1952, 1950, 1948, 1945, 1943, 1940, 1938, 1933, 1927, 1921, 1907, 1903
2210 ESCONDIDO BLVD S	2014, 2010, 2006, 1995, 1992, 1991, 1989, 1985, 1984, 1980, 1976, 1975, 1971, 1970, 1966, 1965, 1962, 1961, 1960, 1956, 1955, 1952, 1950, 1948, 1945, 1943, 1940, 1938, 1933, 1927, 1921, 1907, 1903
2210 S ESCONDIDO BLVD	2014, 2010, 2000, 1992, 1989, 1984, 1980, 1975, 1970, 1966, 1961, 1960, 1956, 1955, 1952, 1950, 1948, 1945, 1943, 1940, 1938, 1933, 1927, 1921, 1907, 1903
2211 CHARISE ST	2014, 2010, 2000, 1995, 1992, 1989, 1985, 1984, 1980, 1976, 1975, 1971, 1970, 1966, 1965, 1962, 1961, 1960, 1956, 1955, 1952, 1950, 1948, 1945, 1943, 1940, 1938, 1933, 1927, 1921, 1907, 1903
2215 CRANSTON DR	2014, 2010, 1995, 1992, 1989, 1984, 1980, 1975, 1970, 1966, 1961, 1960, 1956, 1955, 1952, 1950, 1948, 1945, 1943, 1940, 1938, 1933, 1927, 1921, 1907, 1903
2216 Cranston Dr	2014, 2006, 2000, 1995, 1992, 1991, 1989, 1985, 1984, 1980, 1976, 1975, 1971, 1970, 1966, 1965, 1962, 1961, 1960, 1956, 1955, 1952, 1950, 1948, 1945, 1943, 1940, 1938, 1933, 1927, 1921, 1907, 1903
2216 Cranston Dr	2014, 2006, 2000, 1995, 1992, 1991, 1989, 1985, 1984, 1980, 1976, 1975, 1971, 1970, 1966, 1965, 1962, 1961, 1960, 1956, 1955, 1952, 1950, 1948, 1945, 1943, 1940, 1938, 1933, 1927, 1921, 1907, 1903
2216 DARBY ST	2014, 2010, 1992, 1989, 1984, 1980, 1976, 1975, 1971, 1970, 1966, 1965, 1962, 1961, 1960, 1956, 1955, 1952, 1950, 1948, 1945, 1943, 1940, 1938, 1933, 1927, 1921, 1907, 1903
2217 CHARISE ST	2014, 2010, 1995, 1992, 1991, 1989, 1985, 1984, 1980, 1976, 1975, 1971, 1970, 1966, 1965, 1962, 1961, 1960, 1956, 1955, 1952, 1950, 1948, 1945, 1943, 1940, 1938, 1933, 1927, 1921, 1907, 1903
2222 CRANSTON DR	2014, 2010, 1992, 1989, 1985, 1984, 1980, 1976, 1975, 1971, 1970, 1966, 1965, 1962, 1961, 1960, 1956, 1955, 1952, 1950, 1948, 1945, 1943, 1940, 1938, 1933, 1927, 1921, 1907, 1903
2222 Cranston Dr	2006, 2000, 1995, 1992, 1991, 1989, 1985, 1984, 1980, 1976, 1975, 1971, 1970, 1966, 1965, 1962, 1961, 1960, 1956, 1955, 1952, 1950, 1948, 1945, 1943, 1940, 1938, 1933, 1927, 1921, 1907, 1903
2222 Cranston Dr	2006, 2000, 1995, 1992, 1991, 1989, 1985, 1984, 1980, 1976, 1975, 1971, 1970, 1966, 1965, 1962, 1961, 1960, 1956, 1955, 1952, 1950, 1948, 1945, 1943, 1940, 1938, 1933, 1927, 1921, 1907, 1903
2222 Darby St	2014, 2006, 2000, 1995, 1992, 1991, 1989, 1985, 1984, 1980, 1976, 1975, 1971, 1970, 1966, 1965, 1962, 1961, 1960, 1956, 1955, 1952, 1950, 1948, 1945, 1943, 1940, 1938, 1933, 1927, 1921, 1907, 1903

Address Researched	Address Not Identified in Research Source
2222 Darby St	2014, 2006, 2000, 1995, 1992, 1991, 1989, 1985, 1984, 1980, 1976, 1975, 1971, 1970, 1966, 1965, 1962, 1961, 1960, 1956, 1955, 1952, 1950, 1948, 1945, 1943, 1940, 1938, 1933, 1927, 1921, 1907, 1903
2222 DARBY ST	2014, 2010, 1995, 1992, 1991, 1989, 1984, 1980, 1976, 1975, 1971, 1970, 1966, 1965, 1962, 1961, 1960, 1956, 1955, 1952, 1950, 1948, 1945, 1943, 1940, 1938, 1933, 1927, 1921, 1907, 1903
2223 CHARISE ST	2014, 2010, 2006, 2000, 1995, 1992, 1991, 1989, 1984, 1980, 1976, 1975, 1971, 1970, 1966, 1965, 1962, 1961, 1960, 1956, 1955, 1952, 1950, 1948, 1945, 1943, 1940, 1938, 1933, 1927, 1921, 1907, 1903
2223 CRANSTON DR	2014, 2010, 1992, 1989, 1985, 1984, 1976, 1975, 1970, 1966, 1961, 1960, 1956, 1955, 1952, 1950, 1948, 1945, 1943, 1940, 1938, 1933, 1927, 1921, 1907, 1903
2224 ESCONDIDO BL S	2014, 2010, 2006, 2000, 1995, 1992, 1991, 1989, 1985, 1984, 1976, 1975, 1971, 1970, 1966, 1965, 1962, 1961, 1960, 1956, 1955, 1952, 1950, 1948, 1945, 1943, 1940, 1938, 1933, 1927, 1921, 1907, 1903
2224 ESCONDIDO BLVD S	2014, 2010, 2006, 1995, 1992, 1991, 1989, 1985, 1984, 1980, 1976, 1975, 1971, 1970, 1966, 1965, 1962, 1961, 1960, 1956, 1955, 1952, 1950, 1948, 1945, 1943, 1940, 1938, 1933, 1927, 1921, 1907, 1903
2224 S ESCONDIDO BLVD	2014, 2010, 2000, 1995, 1992, 1989, 1984, 1980, 1975, 1970, 1966, 1961, 1960, 1956, 1955, 1952, 1950, 1948, 1945, 1943, 1940, 1938, 1933, 1927, 1921, 1907, 1903
2224 S Escondido Blvd	2006, 2000, 1995, 1992, 1991, 1989, 1985, 1984, 1980, 1976, 1975, 1971, 1970, 1966, 1965, 1962, 1961, 1960, 1956, 1955, 1952, 1950, 1948, 1945, 1943, 1940, 1938, 1933, 1927, 1921, 1907, 1903
2224 S Escondido Blvd	2006, 2000, 1995, 1992, 1991, 1989, 1985, 1984, 1980, 1976, 1975, 1971, 1970, 1966, 1965, 1962, 1961, 1960, 1956, 1955, 1952, 1950, 1948, 1945, 1943, 1940, 1938, 1933, 1927, 1921, 1907, 1903
2228 DARBY ST	2014, 2010, 1992, 1989, 1984, 1980, 1976, 1975, 1971, 1970, 1966, 1965, 1962, 1961, 1960, 1956, 1955, 1952, 1950, 1948, 1945, 1943, 1940, 1938, 1933, 1927, 1921, 1907, 1903
2229 CHARISE ST	2014, 2010, 1992, 1989, 1984, 1980, 1976, 1975, 1971, 1970, 1966, 1965, 1962, 1961, 1960, 1956, 1955, 1952, 1950, 1948, 1945, 1943, 1940, 1938, 1933, 1927, 1921, 1907, 1903
2234 DARBY ST	2014, 2010, 1995, 1992, 1991, 1989, 1985, 1984, 1980, 1976, 1975, 1971, 1970, 1966, 1965, 1962, 1961, 1960, 1956, 1955, 1952, 1950, 1948, 1945, 1943, 1940, 1938, 1933, 1927, 1921, 1907, 1903
2234 ESCONDIDO BL S	2014, 2010, 2006, 2000, 1995, 1992, 1991, 1989, 1985, 1984, 1976, 1975, 1971, 1970, 1966, 1965, 1962, 1961, 1960, 1956, 1955, 1952, 1950, 1948, 1945, 1943, 1940, 1938, 1933, 1927, 1921, 1907, 1903
2234 ESCONDIDO BLVD S	2014, 2010, 2006, 1995, 1992, 1991, 1989, 1985, 1984, 1980, 1976, 1975, 1971, 1970, 1966, 1965, 1962, 1961, 1960, 1956, 1955, 1952, 1950, 1948, 1945, 1943, 1940, 1938, 1933, 1927, 1921, 1907, 1903
2234 S ESCONDIDO BLVD	2014, 2010, 2000, 1995, 1992, 1991, 1989, 1984, 1980, 1975, 1970, 1966, 1961, 1960, 1956, 1955, 1952, 1950, 1948, 1945, 1943, 1940, 1938, 1933, 1927, 1921, 1907, 1903
2234 S Escondido Blvd	2014, 2010, 1995, 1992, 1991, 1989, 1984, 1975, 1970, 1966, 1961, 1960, 1956, 1955, 1952, 1950, 1948, 1945, 1943, 1940, 1938, 1933, 1927, 1921, 1907, 1903
2234 S Escondido Blvd	2006, 2000, 1995, 1992, 1991, 1989, 1985, 1984, 1980, 1976, 1975, 1971, 1970, 1966, 1965, 1962, 1961, 1960, 1956, 1955, 1952, 1950, 1948, 1945, 1943, 1940, 1938, 1933, 1927, 1921, 1907, 1903
2234 S Escondido Blvd	2006, 2000, 1995, 1992, 1991, 1989, 1985, 1984, 1980, 1976, 1975, 1971, 1970, 1966, 1965, 1962, 1961, 1960, 1956, 1955, 1952, 1950, 1948, 1945, 1943, 1940, 1938, 1933, 1927, 1921, 1907, 1903

Address Researched	Address Not Identified in Research Source
2235 CHARISE ST	2014, 2010, 1995, 1992, 1989, 1984, 1980, 1976, 1975, 1971, 1970, 1966, 1965, 1962, 1961, 1960, 1956, 1955, 1952, 1950, 1948, 1945, 1943, 1940, 1938, 1933, 1927, 1921, 1907, 1903
2235 CRANSTON DR	2014, 2010, 1995, 1992, 1991, 1989, 1984, 1975, 1970, 1966, 1961, 1960, 1956, 1955, 1952, 1950, 1948, 1945, 1943, 1940, 1938, 1933, 1927, 1921, 1907, 1903
2241 CHARISE ST	2014, 2010, 1995, 1992, 1991, 1989, 1985, 1984, 1980, 1976, 1975, 1971, 1970, 1966, 1965, 1962, 1961, 1960, 1956, 1955, 1952, 1950, 1948, 1945, 1943, 1940, 1938, 1933, 1927, 1921, 1907, 1903
2242 S ESCONDIDO BLVD	2014, 2010, 2006, 2000, 1995, 1992, 1991, 1989, 1985, 1984, 1980, 1976, 1975, 1971, 1970, 1966, 1962, 1961, 1960, 1956, 1955, 1952, 1950, 1948, 1945, 1943, 1940, 1938, 1933, 1927, 1921, 1907, 1903
2243 CRANSTON DR	2014, 2010, 1992, 1989, 1984, 1975, 1970, 1966, 1961, 1960, 1956, 1955, 1952, 1950, 1948, 1945, 1943, 1940, 1938, 1933, 1927, 1921, 1907, 1903
2243 Cranston Dr	2006, 2000, 1995, 1992, 1991, 1989, 1985, 1984, 1980, 1976, 1975, 1971, 1970, 1966, 1965, 1962, 1961, 1960, 1956, 1955, 1952, 1950, 1948, 1945, 1943, 1940, 1938, 1933, 1927, 1921, 1907, 1903
2243 Cranston Dr	2006, 2000, 1995, 1992, 1991, 1989, 1985, 1984, 1980, 1976, 1975, 1971, 1970, 1966, 1965, 1962, 1961, 1960, 1956, 1955, 1952, 1950, 1948, 1945, 1943, 1940, 1938, 1933, 1927, 1921, 1907, 1903
2246 CHARISE ST	2014, 2010, 1995, 1992, 1991, 1989, 1984, 1980, 1976, 1975, 1971, 1970, 1966, 1965, 1962, 1961, 1960, 1956, 1955, 1952, 1950, 1948, 1945, 1943, 1940, 1938, 1933, 1927, 1921, 1907, 1903
2246 ESCONDIDO BLVD S	2014, 2010, 2006, 1995, 1992, 1991, 1989, 1985, 1984, 1980, 1976, 1975, 1971, 1970, 1966, 1965, 1962, 1961, 1960, 1956, 1955, 1952, 1950, 1948, 1945, 1943, 1940, 1938, 1933, 1927, 1921, 1907, 1903
2246 S ESCONDIDO BLVD	2014, 2010, 2006, 2000, 1995, 1992, 1991, 1989, 1984, 1980, 1975, 1970, 1966, 1965, 1961, 1960, 1956, 1955, 1952, 1950, 1948, 1945, 1943, 1940, 1938, 1933, 1927, 1921, 1907, 1903
2247 CHARISE ST	2014, 2010, 1995, 1992, 1991, 1989, 1985, 1984, 1980, 1976, 1975, 1971, 1970, 1966, 1965, 1962, 1961, 1960, 1956, 1955, 1952, 1950, 1948, 1945, 1943, 1940, 1938, 1933, 1927, 1921, 1907, 1903
2250 ESCONDIDO BLVD S	2014, 2010, 2006, 1995, 1992, 1991, 1989, 1985, 1984, 1980, 1976, 1975, 1971, 1970, 1966, 1965, 1962, 1961, 1960, 1956, 1955, 1952, 1950, 1948, 1945, 1943, 1940, 1938, 1933, 1927, 1921, 1907, 1903
2250 S ESCONDIDO BLVD	2014, 2010, 2000, 1989, 1985, 1984, 1980, 1976, 1975, 1971, 1970, 1966, 1965, 1962, 1961, 1960, 1956, 1955, 1952, 1950, 1948, 1945, 1943, 1940, 1938, 1933, 1927, 1921, 1907, 1903
2250 S Escondido Blvd	2006, 2000, 1995, 1992, 1991, 1989, 1985, 1984, 1980, 1976, 1975, 1971, 1970, 1966, 1965, 1962, 1961, 1960, 1956, 1955, 1952, 1950, 1948, 1945, 1943, 1940, 1938, 1933, 1927, 1921, 1907, 1903
2250 S Escondido Blvd	2006, 2000, 1995, 1992, 1991, 1989, 1985, 1984, 1980, 1976, 1975, 1971, 1970, 1966, 1965, 1962, 1961, 1960, 1956, 1955, 1952, 1950, 1948, 1945, 1943, 1940, 1938, 1933, 1927, 1921, 1907, 1903
2251 CRANSTON DR	2014, 2010, 1992, 1991, 1989, 1984, 1975, 1970, 1966, 1965, 1961, 1960, 1956, 1955, 1952, 1950, 1948, 1945, 1943, 1940, 1938, 1933, 1927, 1921, 1907, 1903
2252 CHARISE CT	2014, 2010, 2006, 2000, 1992, 1991, 1989, 1985, 1984, 1980, 1976, 1975, 1971, 1970, 1966, 1965, 1962, 1961, 1960, 1956, 1955, 1952, 1950, 1948, 1945, 1943, 1940, 1938, 1933, 1927, 1921, 1907, 1903
2252 CHARISE ST	2014, 2010, 1995, 1992, 1989, 1984, 1980, 1976, 1975, 1971, 1970, 1966, 1965, 1962, 1961, 1960, 1956, 1955, 1952, 1950, 1948, 1945, 1943, 1940, 1938, 1933, 1927, 1921, 1907, 1903

Address Researched	Address Not Identified in Research Source
2253 CHARISE ST	2014, 2010, 1995, 1992, 1991, 1989, 1985, 1984, 1980, 1976, 1975, 1971, 1970, 1966, 1965, 1962, 1961, 1960, 1956, 1955, 1952, 1950, 1948, 1945, 1943, 1940, 1938, 1933, 1927, 1921, 1907, 1903
2254 CRANSTON DR	2014, 2010, 1995, 1992, 1991, 1989, 1985, 1984, 1980, 1976, 1975, 1971, 1970, 1966, 1965, 1962, 1961, 1960, 1956, 1955, 1952, 1950, 1948, 1945, 1943, 1940, 1938, 1933, 1927, 1921, 1907, 1903
2254 Cranston Dr	2006, 2000, 1995, 1992, 1991, 1989, 1985, 1984, 1980, 1976, 1975, 1971, 1970, 1966, 1965, 1962, 1961, 1960, 1956, 1955, 1952, 1950, 1948, 1945, 1943, 1940, 1938, 1933, 1927, 1921, 1907, 1903
2254 Cranston Dr	2006, 2000, 1995, 1992, 1991, 1989, 1985, 1984, 1980, 1976, 1975, 1971, 1970, 1966, 1965, 1962, 1961, 1960, 1956, 1955, 1952, 1950, 1948, 1945, 1943, 1940, 1938, 1933, 1927, 1921, 1907, 1903
2258 CHARISE ST	2014, 2010, 2000, 1992, 1989, 1984, 1980, 1976, 1975, 1971, 1970, 1966, 1965, 1962, 1961, 1960, 1956, 1955, 1952, 1950, 1948, 1945, 1943, 1940, 1938, 1933, 1927, 1921, 1907, 1903
2258 ESCONDIDO BLVD S	2014, 2010, 2006, 1995, 1992, 1991, 1989, 1985, 1984, 1980, 1976, 1975, 1971, 1970, 1966, 1965, 1962, 1961, 1960, 1956, 1955, 1952, 1950, 1948, 1945, 1943, 1940, 1938, 1933, 1927, 1921, 1907, 1903
2258 S ESCONDIDO BLVD	2014, 2010, 2006, 2000, 1995, 1992, 1991, 1989, 1985, 1984, 1980, 1976, 1975, 1971, 1970, 1966, 1961, 1960, 1956, 1955, 1952, 1950, 1948, 1945, 1943, 1940, 1938, 1933, 1927, 1921, 1907, 1903
2259 CHARISE ST	2014, 2010, 1995, 1992, 1991, 1989, 1985, 1984, 1980, 1976, 1975, 1971, 1970, 1966, 1965, 1962, 1961, 1960, 1956, 1955, 1952, 1950, 1948, 1945, 1943, 1940, 1938, 1933, 1927, 1921, 1907, 1903
2264 CHARISE ST	2014, 2010, 1995, 1992, 1989, 1985, 1984, 1980, 1976, 1975, 1971, 1970, 1966, 1965, 1962, 1961, 1960, 1956, 1955, 1952, 1950, 1948, 1945, 1943, 1940, 1938, 1933, 1927, 1921, 1907, 1903
2265 CHARISE ST	2014, 2010, 1992, 1989, 1984, 1980, 1976, 1975, 1971, 1970, 1966, 1965, 1962, 1961, 1960, 1956, 1955, 1952, 1950, 1948, 1945, 1943, 1940, 1938, 1933, 1927, 1921, 1907, 1903
2270 CHARISE ST	2014, 2010, 1995, 1992, 1991, 1989, 1985, 1984, 1980, 1976, 1975, 1971, 1970, 1966, 1965, 1962, 1961, 1960, 1956, 1955, 1952, 1950, 1948, 1945, 1943, 1940, 1938, 1933, 1927, 1921, 1907, 1903
2271 CHARISE ST	2014, 2010, 1995, 1992, 1989, 1984, 1980, 1976, 1975, 1971, 1970, 1966, 1965, 1962, 1961, 1960, 1956, 1955, 1952, 1950, 1948, 1945, 1943, 1940, 1938, 1933, 1927, 1921, 1907, 1903
23 CREST DR	2014, 2010, 2006, 1992, 1989, 1984, 1980, 1976, 1975, 1970, 1966, 1962, 1961, 1960, 1956, 1955, 1952, 1950, 1948, 1945, 1943, 1940, 1938, 1933, 1927, 1921, 1907, 1903
2306 ESCONDIDO BL S	2014, 2010, 2006, 2000, 1995, 1992, 1991, 1989, 1985, 1984, 1976, 1975, 1971, 1970, 1966, 1965, 1962, 1961, 1960, 1956, 1955, 1952, 1950, 1948, 1945, 1943, 1940, 1938, 1933, 1927, 1921, 1907, 1903
2306 ESCONDIDO BLVD S	2014, 2010, 2006, 1995, 1992, 1991, 1989, 1985, 1984, 1980, 1976, 1975, 1971, 1970, 1966, 1965, 1962, 1961, 1960, 1956, 1955, 1952, 1950, 1948, 1945, 1943, 1940, 1938, 1933, 1927, 1921, 1907, 1903
2306 S ESCONDIDO BLVD	2014, 2010, 2000, 1992, 1989, 1984, 1980, 1975, 1970, 1966, 1962, 1961, 1960, 1956, 1955, 1952, 1950, 1948, 1945, 1943, 1940, 1938, 1933, 1927, 1921, 1907, 1903
2306 S Escondido Blvd	2006, 2000, 1995, 1992, 1991, 1989, 1985, 1984, 1980, 1976, 1975, 1971, 1970, 1966, 1965, 1962, 1961, 1960, 1956, 1955, 1952, 1950, 1948, 1945, 1943, 1940, 1938, 1933, 1927, 1921, 1907, 1903

Address Researched	Address Not Identified in Research Source
2306 S Escondido Blvd	2006, 2000, 1995, 1992, 1991, 1989, 1985, 1984, 1980, 1976, 1975, 1971, 1970, 1966, 1965, 1962, 1961, 1960, 1956, 1955, 1952, 1950, 1948, 1945, 1943, 1940, 1938, 1933, 1927, 1921, 1907, 1903
2320 ESCONDIDO BL S	2014, 2010, 2006, 2000, 1995, 1992, 1991, 1989, 1985, 1984, 1976, 1975, 1971, 1970, 1966, 1965, 1962, 1961, 1960, 1956, 1955, 1952, 1950, 1948, 1945, 1943, 1940, 1938, 1933, 1927, 1921, 1907, 1903
2320 ESCONDIDO BLVD S	2014, 2010, 2006, 1995, 1992, 1991, 1989, 1985, 1984, 1980, 1976, 1975, 1971, 1970, 1966, 1965, 1962, 1961, 1960, 1956, 1955, 1952, 1950, 1948, 1945, 1943, 1940, 1938, 1933, 1927, 1921, 1907, 1903
2320 S ESCONDIDO BLVD	2014, 2010, 2006, 2000, 1992, 1991, 1989, 1984, 1980, 1975, 1971, 1970, 1966, 1965, 1962, 1961, 1960, 1956, 1955, 1952, 1950, 1948, 1945, 1943, 1940, 1938, 1933, 1927, 1921, 1907, 1903
2322 ESCONDIDO BLVD S	2014, 2010, 2006, 1995, 1992, 1991, 1989, 1985, 1984, 1980, 1976, 1975, 1971, 1970, 1966, 1965, 1962, 1961, 1960, 1956, 1955, 1952, 1950, 1948, 1945, 1943, 1940, 1938, 1933, 1927, 1921, 1907, 1903
2322 S ESCONDIDO BLVD	2014, 2010, 2000, 1995, 1992, 1991, 1989, 1985, 1984, 1980, 1976, 1975, 1971, 1970, 1966, 1965, 1962, 1961, 1960, 1956, 1955, 1952, 1950, 1948, 1945, 1943, 1940, 1938, 1933, 1927, 1921, 1907, 1903
2328 ESCONDIDO BL S	2014, 2010, 2006, 2000, 1995, 1992, 1991, 1989, 1985, 1984, 1976, 1975, 1971, 1970, 1966, 1965, 1962, 1961, 1960, 1956, 1955, 1952, 1950, 1948, 1945, 1943, 1940, 1938, 1933, 1927, 1921, 1907, 1903
2328 ESCONDIDO BLVD S	2014, 2010, 2006, 1995, 1992, 1991, 1989, 1985, 1984, 1980, 1976, 1975, 1971, 1970, 1966, 1965, 1962, 1961, 1960, 1956, 1955, 1952, 1950, 1948, 1945, 1943, 1940, 1938, 1933, 1927, 1921, 1907, 1903
2328 S ESCONDIDO BLVD	2014, 2010, 2000, 1995, 1992, 1989, 1984, 1980, 1975, 1970, 1966, 1965, 1962, 1961, 1960, 1956, 1955, 1952, 1950, 1948, 1945, 1943, 1940, 1938, 1933, 1927, 1921, 1907, 1903
2329 CENTRE CITY PKY S	2014, 2010, 2006, 1995, 1992, 1991, 1989, 1985, 1984, 1980, 1976, 1975, 1971, 1970, 1966, 1965, 1962, 1961, 1960, 1956, 1955, 1952, 1950, 1948, 1945, 1943, 1940, 1938, 1933, 1927, 1921, 1907, 1903
2329 S CENTRE CITY PKY	2014, 2010, 2000, 1992, 1989, 1984, 1980, 1976, 1975, 1971, 1970, 1966, 1965, 1962, 1961, 1960, 1956, 1955, 1952, 1950, 1948, 1945, 1943, 1940, 1938, 1933, 1927, 1921, 1907, 1903
2330 S ESCONDIDO BLVD	2014, 2010, 2006, 2000, 1995, 1992, 1991, 1989, 1985, 1984, 1980, 1976, 1975, 1970, 1966, 1962, 1961, 1960, 1956, 1955, 1952, 1950, 1948, 1945, 1943, 1940, 1938, 1933, 1927, 1921, 1907, 1903
2336 ESCONDIDO BL S	2014, 2010, 2006, 2000, 1995, 1992, 1991, 1989, 1985, 1984, 1976, 1975, 1971, 1970, 1966, 1965, 1962, 1961, 1960, 1956, 1955, 1952, 1950, 1948, 1945, 1943, 1940, 1938, 1933, 1927, 1921, 1907, 1903
2336 ESCONDIDO BLVD S	2014, 2010, 2006, 1995, 1992, 1991, 1989, 1985, 1984, 1980, 1976, 1975, 1971, 1970, 1966, 1965, 1962, 1961, 1960, 1956, 1955, 1952, 1950, 1948, 1945, 1943, 1940, 1938, 1933, 1927, 1921, 1907, 1903
2336 S ESCONDIDO BLVD	2014, 2010, 2000, 1995, 1992, 1989, 1985, 1984, 1980, 1976, 1975, 1970, 1966, 1965, 1962, 1961, 1960, 1956, 1955, 1952, 1950, 1948, 1945, 1943, 1940, 1938, 1933, 1927, 1921, 1907, 1903
2350 N ESCONDIDO BLVD	2014, 2010, 2006, 2000, 1995, 1992, 1989, 1985, 1984, 1980, 1976, 1975, 1971, 1970, 1966, 1965, 1962, 1961, 1960, 1956, 1955, 1952, 1950, 1948, 1945, 1943, 1940, 1938, 1933, 1927, 1921, 1907, 1903
24 CREST DR	2014, 2010, 2006, 2000, 1995, 1992, 1991, 1989, 1984, 1980, 1976, 1975, 1970, 1966, 1962, 1961, 1960, 1956, 1955, 1952, 1950, 1948, 1945, 1943, 1940, 1938, 1933, 1927, 1921, 1907, 1903

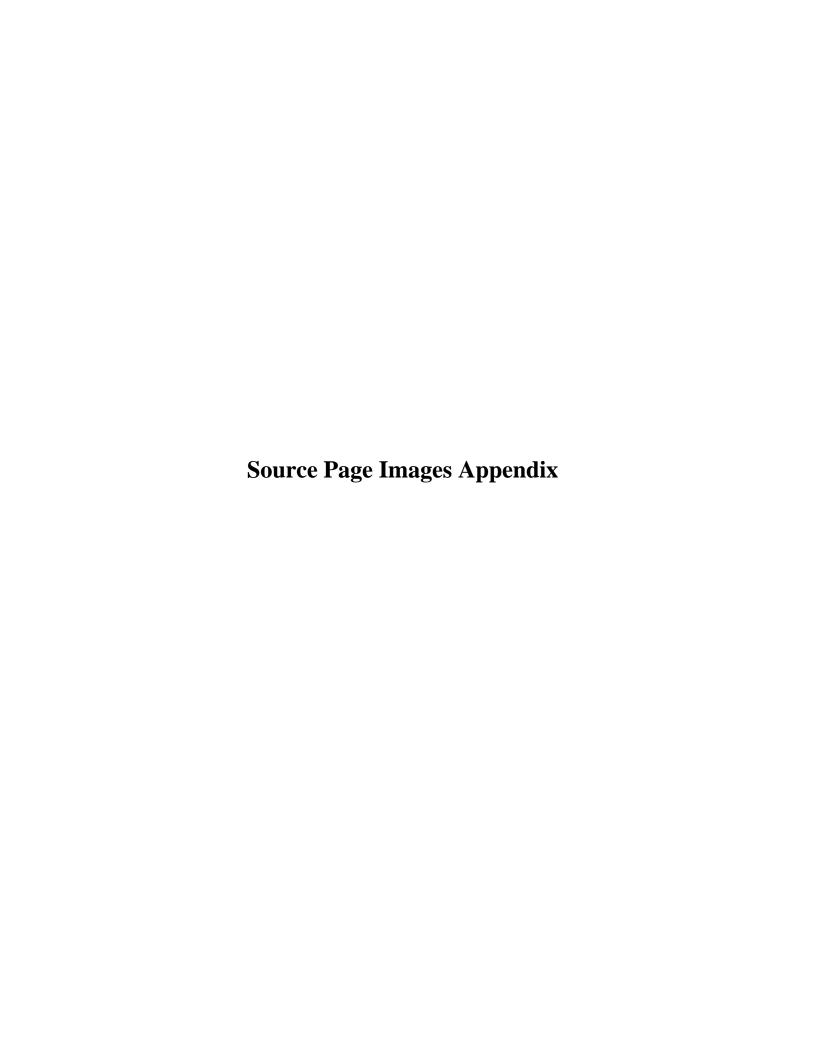
Address Researched	Address Not Identified in Research Source
25 CREST DR	2014, 2010, 2006, 1995, 1992, 1991, 1989, 1985, 1984, 1980, 1976, 1975, 1970, 1966, 1965, 1962, 1961, 1960, 1956, 1955, 1952, 1950, 1948, 1945, 1943, 1940, 1938, 1933, 1927, 1921, 1907, 1903
25 Crest Dr	2014, 2006, 2000, 1995, 1992, 1991, 1989, 1985, 1984, 1980, 1976, 1975, 1971, 1970, 1966, 1965, 1962, 1961, 1960, 1956, 1955, 1952, 1950, 1948, 1945, 1943, 1940, 1938, 1933, 1927, 1921, 1907, 1903
25 Crest Dr	2014, 2006, 2000, 1995, 1992, 1991, 1989, 1985, 1984, 1980, 1976, 1975, 1971, 1970, 1966, 1965, 1962, 1961, 1960, 1956, 1955, 1952, 1950, 1948, 1945, 1943, 1940, 1938, 1933, 1927, 1921, 1907, 1903
26 CREST DR	2014, 2010, 1992, 1989, 1984, 1980, 1976, 1975, 1970, 1966, 1962, 1961, 1960, 1956, 1955, 1952, 1950, 1948, 1945, 1943, 1940, 1938, 1933, 1927, 1921, 1907, 1903
27 CREST DR	2014, 2010, 1992, 1991, 1989, 1984, 1980, 1976, 1975, 1970, 1966, 1965, 1962, 1961, 1960, 1956, 1955, 1952, 1950, 1948, 1945, 1943, 1940, 1938, 1933, 1927, 1921, 1907, 1903
28 CANYON RD	2014, 2010, 2006, 2000, 1995, 1992, 1991, 1989, 1985, 1984, 1980, 1975, 1971, 1970, 1966, 1965, 1962, 1961, 1960, 1956, 1955, 1952, 1950, 1948, 1945, 1943, 1940, 1938, 1933, 1927, 1921, 1907, 1903
28 CREST DR	2014, 2010, 2006, 1992, 1989, 1984, 1975, 1970, 1966, 1962, 1961, 1960, 1956, 1955, 1952, 1950, 1948, 1945, 1943, 1940, 1938, 1933, 1927, 1921, 1907, 1903
29 CREST DR	2014, 2010, 1995, 1992, 1991, 1989, 1985, 1984, 1980, 1976, 1975, 1971, 1970, 1966, 1965, 1962, 1961, 1960, 1956, 1955, 1952, 1950, 1948, 1945, 1943, 1940, 1938, 1933, 1927, 1921, 1907, 1903
3 ACACIA LN	2014, 2010, 1992, 1989, 1985, 1984, 1975, 1970, 1966, 1965, 1962, 1961, 1960, 1956, 1955, 1952, 1950, 1948, 1945, 1943, 1940, 1938, 1933, 1927, 1921, 1907, 1903
3 LARRY LN	2014, 2010, 1995, 1992, 1989, 1985, 1984, 1975, 1970, 1966, 1965, 1962, 1961, 1960, 1956, 1955, 1952, 1950, 1948, 1945, 1943, 1940, 1938, 1933, 1927, 1921, 1907, 1903
30 CREST DR	2014, 2010, 1995, 1992, 1989, 1985, 1984, 1976, 1975, 1971, 1970, 1966, 1962, 1961, 1960, 1956, 1955, 1952, 1950, 1948, 1945, 1943, 1940, 1938, 1933, 1927, 1921, 1907, 1903
30 CREST DR S	2014, 2010, 2006, 2000, 1995, 1992, 1991, 1989, 1985, 1984, 1980, 1976, 1975, 1970, 1966, 1965, 1962, 1961, 1960, 1956, 1955, 1952, 1950, 1948, 1945, 1943, 1940, 1938, 1933, 1927, 1921, 1907, 1903
310 BROTHERTON RD	2014, 2010, 1995, 1992, 1991, 1989, 1984, 1975, 1970, 1966, 1961, 1960, 1956, 1955, 1952, 1950, 1948, 1945, 1943, 1940, 1938, 1933, 1927, 1921, 1907, 1903
318 BROTHERTON RD	2014, 2010, 1995, 1992, 1989, 1985, 1984, 1976, 1975, 1970, 1966, 1961, 1960, 1956, 1955, 1952, 1950, 1948, 1945, 1943, 1940, 1938, 1933, 1927, 1921, 1907, 1903
318 Brotherton Rd	2010, 2006, 2000, 1995, 1992, 1991, 1989, 1985, 1984, 1980, 1976, 1975, 1971, 1970, 1966, 1965, 1962, 1961, 1960, 1956, 1955, 1952, 1950, 1948, 1945, 1943, 1940, 1938, 1933, 1927, 1921, 1907, 1903
318 Brotherton Rd	2010, 2006, 2000, 1995, 1992, 1991, 1989, 1985, 1984, 1980, 1976, 1975, 1971, 1970, 1966, 1965, 1962, 1961, 1960, 1956, 1955, 1952, 1950, 1948, 1945, 1943, 1940, 1938, 1933, 1927, 1921, 1907, 1903
32 CREST DR	2014, 2010, 1992, 1989, 1984, 1976, 1975, 1970, 1966, 1962, 1961, 1960, 1956, 1955, 1952, 1950, 1948, 1945, 1943, 1940, 1938, 1933, 1927, 1921, 1907, 1903
338 BROTHERTON RD	2014, 2010, 2006, 1992, 1991, 1989, 1984, 1975, 1970, 1966, 1961, 1960, 1956, 1955, 1952, 1950, 1948, 1945, 1943, 1940, 1938, 1933, 1927, 1921, 1907, 1903

Address Researched	Address Not Identified in Research Source
338 Brotherton Rd	2014, 2006, 2000, 1995, 1992, 1991, 1989, 1985, 1984, 1980, 1976, 1975, 1971, 1970, 1966, 1965, 1962, 1961, 1960, 1956, 1955, 1952, 1950, 1948, 1945, 1943, 1940, 1938, 1933, 1927, 1921, 1907, 1903
338 Brotherton Rd	2014, 2006, 2000, 1995, 1992, 1991, 1989, 1985, 1984, 1980, 1976, 1975, 1971, 1970, 1966, 1965, 1962, 1961, 1960, 1956, 1955, 1952, 1950, 1948, 1945, 1943, 1940, 1938, 1933, 1927, 1921, 1907, 1903
34 CREST DR	2014, 2010, 1995, 1992, 1991, 1989, 1984, 1975, 1970, 1966, 1965, 1962, 1961, 1960, 1956, 1955, 1952, 1950, 1948, 1945, 1943, 1940, 1938, 1933, 1927, 1921, 1907, 1903
350 BROTHERTON RD	2014, 2010, 2006, 1995, 1992, 1991, 1989, 1985, 1984, 1980, 1976, 1975, 1970, 1966, 1961, 1960, 1956, 1955, 1952, 1950, 1948, 1945, 1943, 1940, 1938, 1933, 1927, 1921, 1907, 1903
36 Crest Dr	2010, 2006, 2000, 1995, 1992, 1991, 1989, 1985, 1984, 1980, 1976, 1975, 1971, 1970, 1966, 1965, 1962, 1961, 1960, 1956, 1955, 1952, 1950, 1948, 1945, 1943, 1940, 1938, 1933, 1927, 1921, 1907, 1903
36 Crest Dr	2010, 2006, 2000, 1995, 1992, 1991, 1989, 1985, 1984, 1980, 1976, 1975, 1971, 1970, 1966, 1965, 1962, 1961, 1960, 1956, 1955, 1952, 1950, 1948, 1945, 1943, 1940, 1938, 1933, 1927, 1921, 1907, 1903
387 Brotherton Gln	2010, 2006, 2000, 1995, 1992, 1991, 1989, 1985, 1984, 1980, 1976, 1975, 1971, 1970, 1966, 1965, 1962, 1961, 1960, 1956, 1955, 1952, 1950, 1948, 1945, 1943, 1940, 1938, 1933, 1927, 1921, 1907, 1903
387 Brotherton Gln	2010, 2006, 2000, 1995, 1992, 1991, 1989, 1985, 1984, 1980, 1976, 1975, 1971, 1970, 1966, 1965, 1962, 1961, 1960, 1956, 1955, 1952, 1950, 1948, 1945, 1943, 1940, 1938, 1933, 1927, 1921, 1907, 1903
387 Brotherton Rd	2014, 2006, 2000, 1995, 1992, 1991, 1989, 1985, 1984, 1980, 1976, 1975, 1971, 1970, 1966, 1965, 1962, 1961, 1960, 1956, 1955, 1952, 1950, 1948, 1945, 1943, 1940, 1938, 1933, 1927, 1921, 1907, 1903
387 Brotherton Rd	2014, 2006, 2000, 1995, 1992, 1991, 1989, 1985, 1984, 1980, 1976, 1975, 1971, 1970, 1966, 1965, 1962, 1961, 1960, 1956, 1955, 1952, 1950, 1948, 1945, 1943, 1940, 1938, 1933, 1927, 1921, 1907, 1903
397 Brotherton Gln	2010, 2006, 2000, 1995, 1992, 1991, 1989, 1985, 1984, 1980, 1976, 1975, 1971, 1970, 1966, 1965, 1962, 1961, 1960, 1956, 1955, 1952, 1950, 1948, 1945, 1943, 1940, 1938, 1933, 1927, 1921, 1907, 1903
397 Brotherton Gln	2010, 2006, 2000, 1995, 1992, 1991, 1989, 1985, 1984, 1980, 1976, 1975, 1971, 1970, 1966, 1965, 1962, 1961, 1960, 1956, 1955, 1952, 1950, 1948, 1945, 1943, 1940, 1938, 1933, 1927, 1921, 1907, 1903
4 5ACACIA AVE	2014, 2010, 2006, 2000, 1995, 1991, 1989, 1985, 1984, 1980, 1976, 1975, 1971, 1970, 1966, 1965, 1962, 1961, 1960, 1956, 1955, 1952, 1950, 1948, 1945, 1943, 1940, 1938, 1933, 1927, 1921, 1907, 1903
4 ACACIA LN	2014, 2010, 2006, 1995, 1992, 1991, 1989, 1984, 1976, 1975, 1970, 1966, 1965, 1962, 1961, 1960, 1956, 1955, 1952, 1950, 1948, 1945, 1943, 1940, 1938, 1933, 1927, 1921, 1907, 1903
4 CREST DR	2014, 2010, 1995, 1992, 1991, 1989, 1985, 1984, 1980, 1976, 1975, 1970, 1966, 1965, 1962, 1961, 1960, 1956, 1955, 1952, 1950, 1948, 1945, 1943, 1940, 1938, 1933, 1927, 1921, 1907, 1903
4 Crest Dr	2014, 2006, 2000, 1995, 1992, 1991, 1989, 1985, 1984, 1980, 1976, 1975, 1971, 1970, 1966, 1965, 1962, 1961, 1960, 1956, 1955, 1952, 1950, 1948, 1945, 1943, 1940, 1938, 1933, 1927, 1921, 1907, 1903
4 Crest Dr	2014, 2006, 2000, 1995, 1992, 1991, 1989, 1985, 1984, 1980, 1976, 1975, 1971, 1970, 1966, 1965, 1962, 1961, 1960, 1956, 1955, 1952, 1950, 1948, 1945, 1943, 1940, 1938, 1933, 1927, 1921, 1907, 1903

Address Researched	Address Not Identified in Research Source
4 CREST DR E	2014, 2010, 2006, 2000, 1992, 1991, 1989, 1985, 1984, 1980, 1976, 1975, 1971, 1970, 1966, 1965, 1962, 1961, 1960, 1956, 1955, 1952, 1950, 1948, 1945, 1943, 1940, 1938, 1933, 1927, 1921, 1907, 1903
4 LARRY LN	2014, 2010, 2000, 1995, 1992, 1991, 1989, 1984, 1980, 1976, 1975, 1970, 1966, 1962, 1961, 1960, 1956, 1955, 1952, 1950, 1948, 1945, 1943, 1940, 1938, 1933, 1927, 1921, 1907, 1903
405 CARA	2014, 2010, 2006, 2000, 1995, 1992, 1989, 1985, 1984, 1980, 1976, 1975, 1971, 1970, 1966, 1965, 1962, 1961, 1960, 1956, 1955, 1952, 1950, 1948, 1945, 1943, 1940, 1938, 1933, 1927, 1921, 1907, 1903
405 CARA ST	2014, 2010, 1992, 1991, 1989, 1985, 1984, 1980, 1976, 1975, 1971, 1970, 1966, 1965, 1962, 1961, 1960, 1956, 1955, 1952, 1950, 1948, 1945, 1943, 1940, 1938, 1933, 1927, 1921, 1907, 1903
405 Cara St	2014, 2006, 2000, 1995, 1992, 1991, 1989, 1985, 1984, 1980, 1976, 1975, 1971, 1970, 1966, 1965, 1962, 1961, 1960, 1956, 1955, 1952, 1950, 1948, 1945, 1943, 1940, 1938, 1933, 1927, 1921, 1907, 1903
405 Cara St	2014, 2006, 2000, 1995, 1992, 1991, 1989, 1985, 1984, 1980, 1976, 1975, 1971, 1970, 1966, 1965, 1962, 1961, 1960, 1956, 1955, 1952, 1950, 1948, 1945, 1943, 1940, 1938, 1933, 1927, 1921, 1907, 1903
415 CARA ST	2014, 2010, 1995, 1992, 1991, 1989, 1985, 1984, 1980, 1976, 1975, 1971, 1970, 1966, 1965, 1962, 1961, 1960, 1956, 1955, 1952, 1950, 1948, 1945, 1943, 1940, 1938, 1933, 1927, 1921, 1907, 1903
42 Crest Dr	2014, 2006, 2000, 1995, 1992, 1991, 1989, 1985, 1984, 1980, 1976, 1975, 1971, 1970, 1966, 1965, 1962, 1961, 1960, 1956, 1955, 1952, 1950, 1948, 1945, 1943, 1940, 1938, 1933, 1927, 1921, 1907, 1903
42 Crest Dr	2014, 2006, 2000, 1995, 1992, 1991, 1989, 1985, 1984, 1980, 1976, 1975, 1971, 1970, 1966, 1965, 1962, 1961, 1960, 1956, 1955, 1952, 1950, 1948, 1945, 1943, 1940, 1938, 1933, 1927, 1921, 1907, 1903
425 Cara St	2010, 2006, 2000, 1995, 1992, 1991, 1989, 1985, 1984, 1980, 1976, 1975, 1971, 1970, 1966, 1965, 1962, 1961, 1960, 1956, 1955, 1952, 1950, 1948, 1945, 1943, 1940, 1938, 1933, 1927, 1921, 1907, 1903
425 Cara St	2010, 2006, 2000, 1995, 1992, 1991, 1989, 1985, 1984, 1980, 1976, 1975, 1971, 1970, 1966, 1965, 1962, 1961, 1960, 1956, 1955, 1952, 1950, 1948, 1945, 1943, 1940, 1938, 1933, 1927, 1921, 1907, 1903
425 CARA ST	2014, 2010, 1995, 1992, 1991, 1989, 1985, 1984, 1980, 1976, 1975, 1971, 1970, 1966, 1965, 1962, 1961, 1960, 1956, 1955, 1952, 1950, 1948, 1945, 1943, 1940, 1938, 1933, 1927, 1921, 1907, 1903
433 BROTHERTON RD	2014, 2010, 2006, 2000, 1995, 1992, 1991, 1989, 1985, 1984, 1980, 1976, 1975, 1971, 1970, 1966, 1961, 1960, 1956, 1955, 1952, 1950, 1948, 1945, 1943, 1940, 1938, 1933, 1927, 1921, 1907, 1903
435 CARA ST	2014, 2010, 1995, 1992, 1991, 1989, 1985, 1984, 1980, 1976, 1975, 1971, 1970, 1966, 1965, 1962, 1961, 1960, 1956, 1955, 1952, 1950, 1948, 1945, 1943, 1940, 1938, 1933, 1927, 1921, 1907, 1903
445 CARA	2014, 2010, 2006, 2000, 1995, 1992, 1989, 1985, 1984, 1980, 1976, 1975, 1971, 1970, 1966, 1965, 1962, 1961, 1960, 1956, 1955, 1952, 1950, 1948, 1945, 1943, 1940, 1938, 1933, 1927, 1921, 1907, 1903
445 CARA ST	2014, 2010, 1995, 1992, 1991, 1989, 1985, 1984, 1980, 1976, 1975, 1971, 1970, 1966, 1965, 1962, 1961, 1960, 1956, 1955, 1952, 1950, 1948, 1945, 1943, 1940, 1938, 1933, 1927, 1921, 1907, 1903
449 BROTHERTON RD	2014, 2010, 1995, 1992, 1989, 1984, 1975, 1970, 1966, 1961, 1960, 1956, 1955, 1952, 1950, 1948, 1945, 1943, 1940, 1938, 1933, 1927, 1921, 1907, 1903

Address Researched	Address Not Identified in Research Source
455 CARA	2014, 2010, 2006, 2000, 1995, 1992, 1989, 1985, 1984, 1980, 1976, 1975, 1971, 1970, 1966, 1965, 1962, 1961, 1960, 1956, 1955, 1952, 1950, 1948, 1945, 1943, 1940, 1938, 1933, 1927, 1921, 1907, 1903
455 CARA ST	2014, 2010, 1995, 1992, 1991, 1989, 1985, 1984, 1980, 1976, 1975, 1971, 1970, 1966, 1965, 1962, 1961, 1960, 1956, 1955, 1952, 1950, 1948, 1945, 1943, 1940, 1938, 1933, 1927, 1921, 1907, 1903
5 ACACIA LN	2014, 2010, 2006, 2000, 1995, 1992, 1991, 1989, 1984, 1980, 1975, 1970, 1966, 1965, 1962, 1961, 1960, 1956, 1955, 1952, 1950, 1948, 1945, 1943, 1940, 1938, 1933, 1927, 1921, 1907, 1903
5 LARRY LN	2014, 2010, 1992, 1989, 1984, 1976, 1975, 1970, 1966, 1965, 1962, 1961, 1960, 1956, 1955, 1952, 1950, 1948, 1945, 1943, 1940, 1938, 1933, 1927, 1921, 1907, 1903
6 ACACIA LN	2014, 2010, 2006, 1995, 1992, 1991, 1989, 1985, 1984, 1975, 1970, 1966, 1965, 1962, 1961, 1960, 1956, 1955, 1952, 1950, 1948, 1945, 1943, 1940, 1938, 1933, 1927, 1921, 1907, 1903
6 CREST DR	2014, 2010, 1995, 1992, 1991, 1989, 1985, 1984, 1980, 1976, 1975, 1970, 1966, 1965, 1962, 1961, 1960, 1956, 1955, 1952, 1950, 1948, 1945, 1943, 1940, 1938, 1933, 1927, 1921, 1907, 1903
6 LARRY LN	2014, 2010, 2006, 2000, 1995, 1992, 1991, 1989, 1985, 1984, 1980, 1975, 1970, 1966, 1962, 1961, 1960, 1956, 1955, 1952, 1950, 1948, 1945, 1943, 1940, 1938, 1933, 1927, 1921, 1907, 1903
66 CANYON DR	2014, 2010, 2000, 1995, 1992, 1991, 1989, 1985, 1984, 1980, 1976, 1975, 1971, 1970, 1966, 1965, 1962, 1961, 1960, 1956, 1955, 1952, 1950, 1948, 1945, 1943, 1940, 1938, 1933, 1927, 1921, 1907, 1903
7 ACACIA LN	2014, 2010, 2006, 1995, 1992, 1991, 1989, 1985, 1984, 1980, 1976, 1975, 1970, 1966, 1965, 1962, 1961, 1960, 1956, 1955, 1952, 1950, 1948, 1945, 1943, 1940, 1938, 1933, 1927, 1921, 1907, 1903
7 LARRY LN	2014, 2010, 1992, 1989, 1984, 1980, 1975, 1970, 1966, 1965, 1962, 1961, 1960, 1956, 1955, 1952, 1950, 1948, 1945, 1943, 1940, 1938, 1933, 1927, 1921, 1907, 1903
8 ACACIA LN	2014, 2010, 2006, 1995, 1992, 1989, 1985, 1984, 1980, 1976, 1975, 1971, 1970, 1966, 1965, 1962, 1961, 1960, 1956, 1955, 1952, 1950, 1948, 1945, 1943, 1940, 1938, 1933, 1927, 1921, 1907, 1903
8 CANYON LN	2014, 2010, 2006, 1992, 1989, 1984, 1980, 1976, 1975, 1971, 1970, 1966, 1965, 1962, 1961, 1960, 1956, 1955, 1952, 1950, 1948, 1945, 1943, 1940, 1938, 1933, 1927, 1921, 1907, 1903
8 CREST DR	2014, 2010, 2006, 1995, 1992, 1991, 1989, 1985, 1984, 1980, 1976, 1975, 1970, 1966, 1965, 1962, 1961, 1960, 1956, 1955, 1952, 1950, 1948, 1945, 1943, 1940, 1938, 1933, 1927, 1921, 1907, 1903
8 LARRY LN	2014, 2010, 1995, 1992, 1991, 1989, 1985, 1984, 1980, 1976, 1975, 1971, 1970, 1966, 1965, 1962, 1961, 1960, 1956, 1955, 1952, 1950, 1948, 1945, 1943, 1940, 1938, 1933, 1927, 1921, 1907, 1903
8 LAURIE LN	2014, 2010, 2006, 2000, 1995, 1991, 1989, 1985, 1984, 1980, 1976, 1975, 1971, 1970, 1966, 1965, 1962, 1961, 1960, 1956, 1955, 1952, 1950, 1948, 1945, 1943, 1940, 1938, 1933, 1927, 1921, 1907, 1903
8 LORI LN	2014, 2010, 2006, 2000, 1992, 1991, 1989, 1985, 1984, 1980, 1976, 1975, 1971, 1970, 1966, 1965, 1962, 1961, 1960, 1956, 1955, 1952, 1950, 1948, 1945, 1943, 1940, 1938, 1933, 1927, 1921, 1907, 1903
9 ACACIA LN	2014, 2010, 2006, 2000, 1995, 1992, 1991, 1989, 1985, 1984, 1980, 1976, 1975, 1970, 1966, 1962, 1961, 1960, 1956, 1955, 1952, 1950, 1948, 1945, 1943, 1940, 1938, 1933, 1927, 1921, 1907, 1903

Address Researched	Address Not Identified in Research Source
9 CANYON LN	2014, 2010, 2006, 1995, 1992, 1991, 1989, 1985, 1984, 1980, 1976, 1975, 1971, 1970, 1966, 1965, 1962, 1961, 1960, 1956, 1955, 1952, 1950, 1948, 1945, 1943, 1940, 1938, 1933, 1927, 1921, 1907, 1903
9 LARRY LN	2014, 2010, 1995, 1992, 1989, 1985, 1984, 1980, 1976, 1975, 1971, 1970, 1966, 1965, 1962, 1961, 1960, 1956, 1955, 1952, 1950, 1948, 1945, 1943, 1940, 1938, 1933, 1927, 1921, 1907, 1903
9 LORRY LN	2014, 2010, 2006, 2000, 1995, 1992, 1991, 1989, 1984, 1980, 1976, 1975, 1971, 1970, 1966, 1965, 1962, 1961, 1960, 1956, 1955, 1952, 1950, 1948, 1945, 1943, 1940, 1938, 1933, 1927, 1921, 1907, 1903
94 CREST RD	2014, 2010, 2006, 2000, 1995, 1991, 1989, 1985, 1984, 1980, 1976, 1975, 1971, 1970, 1966, 1965, 1962, 1961, 1960, 1956, 1955, 1952, 1950, 1948, 1945, 1943, 1940, 1938, 1933, 1927, 1921, 1907, 1903



<u>Source</u> Haines Company, Inc.

S ESCONDIDO BLVD 2006

S ESCONDIDO BLVD 2006						
308 S ESCONDIDO BLVD	SAN DIEGO NORTH	THE HAINES	DIRECTORY	2006		
444 *WELLS FARGO 760-743-2201 4 BANK	1107 ★GLOBAL 760-738-0531 2 INTEGRATED MARKETING	JIMENEZ Liliana 760-746-5359 4 JIMENEZ Rosa 760-489-5579 4	KAUFMANN Tamara 760-432-6491 +6 ★KLINGER 760-737-6080 +6 REFINISHING	7421 • WAHL Kenneth 00 8 X CABO CT	10721 • STERNE Gary OO 8 1 10722 XXXXX OO 1 10722 XXXXX OO 1 10723 • SIMUNDICH Michael OO D 1	
BANK 445 * DEWITT INSURANCE 760-747-9596 4 SERVICES 447 * CHARLES D 760-741-2665 7 MACHAND	★SUNSETINN /60-743-3111 8 ★SUNSHINE MOTEL 760-743-3111 8	RUSSELL Sandy 760-233-8944 3 1596 ** CA REALTY & 760-743-8345 +6	113 LEWIS Richard /60-639-3862 1 LOPEZ Juan 760-839-5970 4	X CABO WAY	10724	
**************************************	1108 • PALMER James E 760-233-5805 0 *PALMER 760-745-5512 4 PROJECTION SERVICES	LENDING 1601 ★PHONE STORE THE 760-745-5045 +6 1607 ★THE GRAND MAGIC 750-741-0835 +6	LOPEZ Juan 760-738-8903 4 LOTFI Joe 760-294-4389 +6 306 MEJIA Griselda 760-469-8273 4	7441 • WIEDRE Howard 760-943-8927 8 7450 • BURTON Donald 760-753-7715+6 7451 • SALEHI Nathan OO 8	10728 • NEIDHART Donald OO +6 10729 • PARKER Todd 858,715-1456 4	
*TOMLINSON THOS 760-746-3534 1	SERVICES 1111 BALDERAS Reynaldo 760-781-3404 2 1114 LUVIANO Marisol 760-781-1372 4	SHOP 1611	207 NAHTIGAL Lois 760-740-2403 4 109 OATIS Hoyce 760-741-5110 4 OLIVAREZ Julio 760-735-2844 +6	7460 XXXX 00 7461 • WEISS Mark 00 8	10732 • SCHULTE Chris 858-569-4298 +6 10733 • MIKULANIS Beth OO 8 10734 XXXX OO	
451 * HUDSON RICHD B 760-743-7966 ATTY * JENSEN & ASSOC 760-743-7966	1115 A BASUROVIC Srboslav 760-839-8271 2 C MENDEZ Rosa 760-737-0587 4 1122 * SUNRISE MARKET 760-748-6139	1613 ★GREG PRIEST 760-466-1300 +6 REALTY 1615 ★A-AABILITY 760-743-1446	312 POPYACK Patricia A 790-746-5995 4 PRATT Dorothy A 760-839-1431 4	X PIRAGUA ST 7466 • RAU Dave 760-753-8775 +6	10734 XXXX CO 10735 ◆ MORSE Carol OO 1 10736 ◆ HSIEH Raymond OO 0 LEE Myong Jik 858-614-0076 9	
★ JENSEN JON ATTY 750-743-7966 455 ★ AMERICORP 760-839-0179 4 FINANCIAL SERVICES	1222 *SUNRISE MARKET 760-745-6139 1200 *POOLSAFE INC 760-489-2282 +6 1201 VELADOR Jose 760-745-1702 Manuel	INSURANCE SERVICES	RIVAS Yvonne 760-432-9830 +6 SARBER Christy 760-871-0671 3 SUTTON Shonna 760-294-6566 +6	X VIVIENDO CIR	10737 • MCGIVNEY James OO 0 10738 XXXX OO	
SERVICES * AMERICORP FNCL & 750-466-1210 4 RLTY SERV	½ ★ MANUEL'S 760-746-7749 +6	★ AMER AGENTS 760-743-1446 9 ALLIANCE ★ KUSHNER MORRIS 760-743-1446	ZAHEER Fartukh 760-745-3386 4 2035	X DEL RIO CT	10739 • KIMBALL Foster 858-279-5648 10740 STERLING Amy 858-873-183 4 10741 • JULESON Bernard OO 8	
# CODY NATHAN & 750-781-3700 +6	1205 ★ESCONDO SPORTS 760-489-1172	1617 XXXX OO 1630 *ADVANTAGE 760-480-8463 8 MUFFLERTIME	Construction *HAIR FOR YOU 760-737-8550 9	X VENADO ST 7521 DENNIS Robert D 760-436-5128	10743 • HARRIS Karen OO +6 10745 • DEPUY Mary 858-496-0846 3	
* DEWITT MATT 750-291-1044 +6 * DUNCKEL CHRISTIE 760-489-1988 +6 * HAYES MATTHEW 760-739-9720 +6	1206 XXXX OO 1207 *VIETNAM VETERANS 760-745-7829 8 OF SD	*AMER AUTO CLINIC 760-746-6150 *ARYA AUTO 760-796-4790 8	★INTERSECT 760-796-7733 4 SYSTEMS ★SCHULKEN 760-737-3040 2 KIMBERLY	X DORADO PL 7551 • MIRINGOFF Joan 760-436-5523 8 • MIRINGOFF Joan 760-943-7826 8	Rosemary 10747 XXXX OO	
X W 5TH AVE	1208 XXXX OO 1212 ★LAUNDRY STOP 760-745-9346 2	*PERFRMNC PLUS 760-233-8781 0 *PERFRMNC PLUS 760-233-0300 0 AUTO CENTER	★SHEAR HEAVEN 760-739-8771 3	X LA COSTA AVE	10749 • SCHWEIZER Robert 858-627-9765 10750 • NORWOOD M.C. 858-560-0905	
501 ★ SPANISH SHOPPER 760-743-4450 507 ★ PHILOSOPHICAL 760-745-2724 3 LIBRARY&BOOK STR	1214 BUSSEY Donna 760-233-5039 4 PHILLIPS John 760-739-5576 4 RICHARDSON 760-735-8981 +6	*SMOG CENTER 760-489-0887 2 *SMOG CENTER 760-480-2885 2 1656 BREEDEN Mark 760-781-4085 +6	★SLATER 760-748-7335 2 SURVEYING&LAND PLANNING 2100 ★CANYON CREST EST 760-746-2343	★ 2 BUS 42 RES 2 NEW ESMERALDAS DR	10751 • LEGGE David A 858-279-5740 4 10752 • PIERCE Charles O 3 10753 • DAYTON Charles M 858-874-2393 7	
510 NOBLE William 760-745-0893 4 511 *PALLAZIOL DELIA 760-489-1155	VARGAS Tomas 760-745-0615 +6 1215 *ADKINS E A DVM 760-743-2751 9	1658 XXXX OO 1660 DAVIS Edward C 760-746- 1963	2162 • PARREIRA Chad OO 4 2200 * ANGEL ROOM 760-747-5570	92124 SAN DIEGO	10754 • AGRESTO Albert OO 3 10755 • BISHOP V 858-541-1836 9	
525 *KOLOD & WAGER 760-480-4996 4 LAW OFFICES 555 *E P SMOG 760-480-9980 4	*CENTRE CITY 760-745-6447 2	1668 XXXX OO 1671 ★ABCMOWERS 760-745-1728	★CREATIVE 760-747-5570 8 HANDCRAFTS ★NITCHEN NOOK 760-747-5570 CONSIGNMENT	WEALTH CODE 5	10756 • TOOLE Raymond OO 2 10757 VALLIER Vaughn 858-836-7999 4 10758 • RYAN Dorelby OO 1	
*SD AUTO IMPORT 760-743-3032 +6 556 *WEST CST HAIR CO 760-745-8582 0 550 *ACCIDENTAL 760-741-0561 INJURY	★CENTRE CITY 760-743-0310 2 DENTAL LABORATORY ★COMPANION AMML 760-743-2751	X W FELICITA AVE 1702 ★SEVEN-ELEVEN FD 760-743-0306 STRS A DIV OF	2208 • ROBERTS Janet 760-432-2065 2 2210 XXXX OD	X FINO DR	10760 • KEHK Kenneth 858-571-5251 2 10761 • CHOATE Gregory OO 0 LUKKEN Mark 858-292-1546 4	
560 ★ ACCIDENTAL 760-741-9561 INJURY ★ HETRICK DOUGLAS 760-741-9774	CLNC *KNOX DAVID A DVM 750-743-2751 8		2224 *FRANK'S WELDING 760-745-3711 SERVICE	10553 • GILKERSON Larry OO 4 LOPEZ Margaret 858-277-0908 4 10554 • WISTAR Shelley OO 4	10762 XXXX OO 10763 ●MALLGREN Robert 858-576-8904 7	
X W 6TH AVE	1221	MRTG INC ★ DIVERSED BUSINS 760-738-1400 RSRCE INC	2234 *LEVI'S TIRES 760-233-4070 4 *RICK'S TIRE 760-489-6801	10561 XXXX OO 10562 CALDWELL William 858-277-7703	10765 XXXX OO 10766 ANDREWS Stephen H 858-541-2755	
602 ★EL MEXICANO 760-738-8831 4 MARKET AND LIQUOR 609 ★CA INDIAN LEGAL 760-746-8941 0	1240 * PALOMAR DRIVING 760-737-0665 8 X W 13TH AVE	* JENCO US 750-489-7800 +6 * M K JANITORIAL 750-735-5760 1 MANAGEMENT	SALON *A-1 SUPER 7 760-747-1522 LIQUOR & MARKET	30 10569 • PIERCE David OO 0 10577 • KWIATKOWSKI OO 4 Jamas 10578 • FRIEDRICH William OO 4	10768 • GRAHAM Crandallyn OO 0 10769 XXXX OO OO 10771 CAPPELLO Rebecca 859-573-6959 + 6	
SERVICES 617 XXXX OO	1303 ★ESCONDO HOME 760-839-8372 1	1743 ★B&BAPPLIANCE 760-746-5555	★ANNY NAILS 760-233-0172 4 ★CONTL CLEANERS 760-839-0872 9	I 10585 MURPHY J A 858-277-3995	W 10772 ● COVNER Gayle OO 4 10773 SCHMERSAL Walter 858-279-3623a	
819 ★CELLUCOMM 760-743-4410 O WIRELESS INC ★COUNTRY HOMES 760-839-2302 +6 DEVEPOPMENT	LOANS ★ESCONDO HOME 760-839-9342 1 LOANS ★HERITAGE 760-741-7477	1748 ★LL'COUNTRY 780-739-9179 1 CHRISTIAN PRESC 1760 ★DATA NET 780-466-1200 4 SOLUTIONS	BALDWIN REALTY ★HOTSHOT BURGERS 760-746-1500 4	10596 • BAUDLER Lothar OO 0 10593 • OKEEFE Kelly OO 4 10594 • LARSEN Coleen OO 4	10775 SCARRY A 858-565-6410	
520 ★INTERIOR 760-741-9215 2	*HERITAGE 760-741-7477 DISCOUNT HOMES *HERITAGE 760-839-8372 MNFCTRD HMS ESCNOO	1761 ★1-15 MORTGAGE 760-738-3928 3 ★REALTY EXEC OF 760-738-9000	*LOTTERY TCKT SLS 760-747-1522 4 A-1 SPR 7 *MICRO DEX 760-432-9790	10602 • AUSTIN Robert S 858-292-8290 3 LALONE Chen 858-292-8290 3 10604 MCCLAIN Jane 858-277-6574	10777 • MARTORANA Ellen OO 4	
*PROFSNL CUSTOM 760-741-1601 2 UPHOLSTERY 637 *A & B AUTO REPAIR 760-781-1505 0	*ORTIZ MARKET 760-740-9330 7	★ REALTY 760-738-9246 EXECUTIVES-ADMIN	*MICRO DEX 760-432-9790 COMPUTERS ESCNDO OFC *MICRODEX 760-432-9790	10606 FRIEDMAN Brian OO 3 10608 XXXX OO 10610 BRANTUAS Tennile OO +6	10780 SAWARD John 619-461-3423 4 • WECK Philip OO 4	
640 *ESTRELLITA MINI 760-233-5056 3 MARKET 650 *DEL'S BARBER 760-743-9770	1311 • ESCALANTE 00 0	OFC 1766 ★ DOWD EDWARD C 760-743-1003 4 ★ MILLER KENNETH 760-743-1003⊕ ATTY	★MICRODEX 760-432-9790 COMPUTERS ESCONDO OFC ★MOHNACKY ANIMAL 760-480-1934 3 HSPTL ESCONDO		10782 • PIERCE D 858-278-8673 +6 10783 • LEWIS Lyndia OO 8	
SHOP *LOURDES MEXICAN 760-746-1141 FD	*FRANK'S 760-489-5210 UPHOLSTERY 1316 *CREENCIA MISTICA 760-745-3368 4 *CURLER & COMB 760-745-2991		X BROTHERTON RD	10620 • GREENO Joseph OO 0 HOEVELER William 858-573-1634 +6 10622 • PCWELL Rila OO 3	10784	
X W 7TH AVE 701 *CEDAR'S MARKET 760-743-1434	1318 *BELEM'S HAIR 760-747-4212 2	*WENZEL JOHN M 750-743-6011 4 ATTY 1770 *NRG FITNESS & 760-480-1400 +6 PERFORMANCE	2306 *DANIEL & MATHEW 760-743-1915 9 AM PM 2322 *ADULT VIDEO 760-745-6697	10624 • STEITZ Kenneth OO 3 10626 METTEN Matthew G 858-499-8990 4	10802	
707 * TAMALES ANCIRA 760-233-1084 4 711 * VIDEO LATINA 760-233-4084 3 715 * AZTEC FUNDING INC 760-839-5900 2	1330 ★ESCONDO YELLOW 760-745-7421 CAB TAXI	★THE FENCING POST 760-746-7000 +6 1785 ★SUMMIT LENDING 760-743-3290 4	2322 *ADULT VIDEO 760-745-6697 SPCLST 2328 *SUNSET LOUNGE 760-741-2541	10628 • NAM Gail OO 0 10629 • BATCHELDER John 858-565-6768 8	10808 • LAVALLA Jeffrey OO 4	
723 *BOTANICA 760-741-2970 4	1331 *MASONIC TEMPLE 760-745-4949 1349 *HOME GLASS 760-436-5887 4 WINDOWS & DOORS *MODULAR HOME 760-738-6060 +6	1802 ★ERA PROPERTY 760-871-1422 MOVERS ★ERA PROPERTY 760-489-0800 MOVERS INC	2336 *MEDITERAN MOTEL 750-743-2300 9 *MOTEL MEDITERAN 750-743-2300 0 PATEL Jelin B 750-741-5564 3	10631 • LAMS lice 00 0 10632 • KNOST Larry 00 8 10633 XXXX 00	10810 • KCHLER Rax OO 4 10812 • MORRISON Kennelh 858-300-7031 + 8 • SHAHANN Ravinder OO 0	
740 * DIVA'S HAIR STUDIO 760-741-0056 4 * SPANISH BAPTIST 760-747-6258 0 CHURCH	*MODULAR HOME 750-738-5060 +6 PRO *MODULAR HOME 750-738-5083 +6 PRO	MOVERS INC 1805 *NORTH CO 750-745-1302 3	2402 *CANTERBURY 760-746-1400	10633 XXXX OO 10634 • LEE Jin OO 4 10635 • MCCASEY J L 858-560-8722 3	10814 XXXX 00 10816 XXXX 00	
741 ROSS Tammy 760-739-5718 +6 752 SWALLOW Andrew 760-747-3326 3 755 ★ COLD NOSE 789-741-2797 4 GROOMING SALON& BOUTQ	★TIGA 760-738-6060 4	EUCLYPTS 1820 ★ANNEX 760-746-5857 7 COUNSELING CENTER	GARDENS 2430 *ANIMAL URGENT 750-738-9500 4 CAREASPOLTY GRP *DERMATOLOGY 750-480-9950 4 CLINIC FOR ANIMALS	10636 • PHAN Loi OO 4 10637 • JUSTINIANI Erresto OO 8 10638 XXXX OO	MARX Marc 858-573-2452 3 10820 KAHN Alison 858-278-4851	
	1350 ALVARADO Jose 760-839-2201 +6	CENTER *BUCKLES & 750-432-0700 +6 ASSOCIATES INC	# ESCONDO ELVS 160-142-1001 2	10639 • TABER S 858-292-4797 10640 XXXX OO 10642 • EATMON William OO 4 10643 • SEWARD Sharon OO 4	10822 XXXX OO 10824 ◆BADT Demse OO 0	
X W 8TH AVE 801 * JON WALWICK DC 769-741-2805 2 * MCFARLAND CHIRO 769-741-2805	WRIGHT Pamela 760-745-3207 +6 1404 APARTMENTS BERRIO Quinton W 760-738-3860 9	★ CARL INVESTMENT 760-743-3801 CORP ★ CARL INVSTMT 760-743-3228 CORP	*SEIBOLD KAREN 760-738-9600 4	10643	X ABUELA DR * 0 BUS 191 RES 14 NEW	
GRP WALWICK Jon 750-737-2337 4 *WALWICK JON DC 750-741-2805 2	CORDOVA L 760-746-7579 LARA Salvador L 760-747-3462 0 PATENAUDE Earl 760-743-9715 4	CORP *CCI 760-747-5900 2 *COMNTY HOUSING 760-432-6878 8	X GAMBLE LN X CRANSTON DR	10645 • KIRCHNER Ingrid 858-565-2813 0 10646 WILSON John 859-300-5703 +6 10647 • GERVASI Robert OO 0	ESMOND CT 92126	
803 *CIND'S FURNITURE 760-489-5177 9 *CINDY'S FURNITURE 760-489-2342 9	PATENAUDE Earl 760-743-9715 4 THOMPSON William R 760-747-7466 7 1404 XXXX OO	WORKS *FIDELITY NATL 760-781-3931 1 TITLE INS CO	2500 XXXX 00 2516 HARRIS C 760-639-0635 3	10648 • HOLLADAY Richard 858-560-6550 9 10649 BERKEBILE P 858-278-5497	SAN DIEGO WEALTH CODE 6	
807 * JOYERIA 769-233-3875 1 INTERNATIONAL *TWIN TREE 760-745-5261 3 SERVICES	MOTORS /60-671-1122 4	*MCBEE 760-740-9977 4	2608 *HACIENDA DE VEGA 760-738-9804 4 2650 *ESCONDO PALMS 760-743-9733 INN	10650 XXXX OO OO 10651 • CAFFAREL J Douglas 858-569-1712 9 10652 • GILBERTSON Cynthia OO e 8		
810 *RADIOSHACK 760-745-4032	*SAV ON MOTORS 760-745-1060 4 *WATER WORLD 760-741-8337 4 1417 *ESCONDO HUMANE 760-233-1569 1	ARRAZOLA Pedro 750-735-8044 4 CARRILLO Octavio C 750-746-9850 3	*PALMS INN 760-743-9733 2680 *CENTRE CITY CAFE 760-489-6011 9	10852	X NEW SALEM ST 1080* HARRELL Andrew 658-598-77 4 PADRIQUE Eleuterio OO 0	
811	*WATER WORLD 760-741-8337 4 1417 *ESCONDO HUMANE 760-233-1569 1 SOC THRIFT STR 1460 *ESCONDO AUTO 760-741-2243 9 ELECTRIC	CARRILLO Octavio C 760-746-9850 3 CARRILLO R 760-839-0715 3 *EUCALYPTUS VIEW 760-737-77692 4 CO OP	★ 260 BUS 142 RES 70 NEW ESCUELA GLN 92026	10856 LORENZ James 858-505-9434 4 • TRUEBLOOD Richard OO 0	OASANADA Ruperta L 858-547-9288 +6 CHARVET Margarita 858-699-9517 4 COMER Rosendo S 858-547-7529 +6	
824 XXXX OO 828 ★KALLEE TRAVEL 780-489-8920	X W 15TH AVE	GARCIA Asonocion 760-781-1080 4 210 GARDUNO Establem 760-233-1620 4 202 HASKINS Keisha 760-745-5622 4 MORALES Mitchelle 760-737-7621 4	ESCONDIDO	10658 • CAMPBELL Margaret OO 0 10659 • EGGERT James OO 0	COMER Rosenia S 858-547-7529 +6 • REZALHARIRI Virginia OO 4 10817 ROTH B 888-578-7847	
829 *ASIA 760-738-9553 7 ACUPRESSURE 831 *AURORA'S MEXICAN 760-317-2155 +6 BAKERY 832 *CLASSIC STYLES 760-741-6273 7	1509 *RICK'S GROCERY 760-489-2811 1525 *MARSTON RSDNTL 760-737-8400 3 APPRSL GRP INC	MORALES Michelle 760-737-7621 4 NGUYEN Thuy T 760-745-6147 4 PACHECO Manuel 760-839-0637 4	WEALTH CODE 6	GORMICAN Robert W 858-492-1033 4 10660 MILTON Diana 858-560-0107 +6 10881 • CHENN Dee OO 0	10818 RIOS Pedro 3D 858-695-8289 +6	
MCCREERY James 00 0	★SCRUPLZ HAIR& 760-741-8117	PEREZ Saul 760-480-7330 3 PEREZ FRANCO 760-745-5810 3	124 • CHAVEZ Manuel OO MANUEL Chavez 760-480-6420 4 136 • NUTTER Shawn OO 0	10662 • CANTY Bonnie OO 1 LEVINE Bruce 858-571-3227 +6	10828 XXXX OC OC 10837 • ROSARIO George OC 8 10838 • NAVAL Gerite OC 4	
845 ★GIANT NY PIZZA& 760-741-3994	MILITARY VIDEOS 1530 ★BEIER KEITH E 760-741-1551	Carlos 204 ROBERTSON Lori A 760-739-8821 4 102 ROCHA-ROSAS Sera 760-739-9021 3 ROMERO Rosalva 760-480-6034 4	148 ●GIESE Joanne 760-489-6176 ★ 0 BUS 4 RES 0 NEW	10665 ROMO Cynthia 858-277-4552 +6 10667 • WATSON Andrew 858-292-7246 4	10847 BARENDSE J T 858-271-7478 10848 • MILLUM Bobbie OC 4 10857 • BANNACH Leroy OO	
★PIZZA AMORE 760-741-3994 849 ★GEORGIA'S LIQUOR 760-741-0600	*BEIER SHELLEY- 760-480-0191	1821	ESFERA ST 92009	10668 • JONES Ruth 00 0 10669 • JOHNSON Leigh 00 2 10670 • SKELTON Christian 00 8	WOOD Ron D 858-578-6717 4 10858 SANTONIL Ross T 858-689-2088 4	
002 # OLVMBIC MOTORS 750,745,2500 3	*BEIER SHELLEY. 760-741-1551 BLUE CROSS OF CA *KEBCO INSURANCE 760-480-0191	1859 * SENTINEL 760-741-0890 0 SECURITY SYSTEMS * SENTINEL 760-741-1152 0 SECURITY SYSTEMS	CARLSBAD	10671 XXXX OO 10672 ● COOK Larry OO 0 10673 ● BECK John 858-560-5130	10868 • ALBINO Sigfred CO 3 10878 • FLORES Jalme CO 3	
DONUT CORNER 911 ★MI RANCHO 760-741-8084 9	AG ★KEBCO INSURANCE 858-541-1194 AGENCY	1860 XXXX OO 1866 OBEDIO Carolina 760-740-9806 +6	7241 • BROWN Frederick W 760-753-2038	10674 • KEENUM Robert OO 4 10675 XXXX OO 10676 • NORRIS John OO # 4	10888 APGAR Robert 858-895-0422 X ELSTON PL	
MARKET 315 * BRICK OVEN 760-741-7499 3 ITALIAN REST& PZZRIA 940 * BUD COLEMAN 760-745-3200 0 MOTORS	*KEBCO INSURANCE 760-741-1551 AGENCY 1535 *NATL ASN OF LITTR 760-735-9952 1 CRRRS BRCH	1870 XXXX CO 1873 ★ ONE STOP LIQUOR 760-740-5955 1881 ★ FIVE POINTS 760-740-1139 SPORTS BAR	7243 XXXX 00 7245 XXXX 00 7246 • KINGSBERG Bradley 00 4	10677 A OF ARSCH Paul 00 4	★ 0 BUS 21 RES 3 NEW ESPANAS GLN 92026	
	1540 GUIDRY Aaron 780-745-3112 +6 MACKENZIE John Jr 780-294-4800 4	1896 ANDERSON Julie 760-480-1424 + 6	7247 • KNEPPER Don 760-943-8539 7248 • BYLUND Susan 760-942-2948 0 7249 KINSMAN Robl E 760-942-2633	10680 • MORGAN Nancy 00 4 10681 • STOUT Nancy 00 8	ESCONDIDO ESCONDIDO	
MOTORS *NAVARRO'S AUTO 760-432-9365 2 REPAIR	TALBOTT Joyce 760-740-8687 +6 VAWTER Jernifer 760-743-3560 +6 1541 XXXX OO	X W VERMONT AVE X SUNSET DR	7250 • LEE KI 00 3	10582	WEALTH CODE 2	
X W 10TH AVE	1545 XXXX 00 1551 *ARTISANS' BAKERY 750-740-5963 8	2000 • BANNON Michael OO 3 • CAVALLE Rodrigo OO 3	7252 • BURLISON John OO 0 7253 • SHEAGREN Samuel OO 8	10686 XXXX OO 10687 PACHECO David 858-715-0405 4 10688 • PENN Joseph C 858-277-8760e 3	100 • HERNANDEZ Raul 760-747-8453 2 101 • JOHNSON Peggy OO 4 102 • WILLIAMS Mark A 760-743-3891	
VNCNT DE PL OF 1011 *THE SOC OF ST 760-747-0257	*BELEN BAKERY 780-740-5963 3 1553 GURROLA Ivette 760-294-8021 +6 HAYES Maxine 760-740-0290 +6	DUMAS Grant	X BAJO CT X CADENCIA ST	10889 • MCINTOSH Douglas OO 4 10890 • SERA Lawrence J 858-560-5467e	103 • TORRES Jame OU 0 104 • MARTINEZ P Catalino 760-743-0459 0	
	LEON Axidy M 760-253-8033 + 6 RETANO Maria D 760-737-6163 + 6 1555 APARTMENTS	GLIONNA Marisol 760-480-1760 4 • HALL Randy OO 3	X CASCA WAY	10691 • FREEMAN Russell 858-503-0154 9 10692 XXXX OO 10694 XXXX OO	105 • ISLAS Abel OO 1 106 • CALVA Jose OO 9 107 • TRAN Canh OO 3	
1055	BARRIGAN Daniel 760-489-1291 + 6 BLUE Jennifer 760-743-7595 + 6	HANSEN Dora 760-480-1208 3 HARRISON Sean OO 3 HILTON Edgar OO 3	7301 • GOMEZ Dario OO 3 *GOMEZ DARIO 760-436-3226 7303 XXXX OO	10695 • SMiTH Arlene OO 2 10696 • SNYDER Richard OO 3 10697 • WARD Paul 858-292-7692 4	108 ● GALLEGOS Maria OU 1 109 ★ DYNAMIC 858-672-9787 + 6 PLIMBRING	
W PAX BUSINESS /00-90/- 1000	FINEGAN Chris 760-489-2998 +6	 JENKINS Cameron OO 0 JOHNSON Michael H 760-737-8609 	7305 • SAUCIER Michael 760-942-2054 • SAUCIER Michael 760-942-0390	10896 KINTZ Michael 858-467-1016 ● SCOTT Thomas OO 0	FONZALEZ Andres 760-781-4290 0 4 110 • LEE Scott OO 4 111 • BARRA D 760-745-1727	
★PAX BUSINESS 760-480-1136	REVILLA Francisco 760-735-5948 +6	LEFEAR KeNin	7309 • MINEGAR Shelly OO 0 7310 • BALLERAS Theodore OO 0 7311 • LAMBERT Dennis OO 1	X MOLLENDO BLVD 10699 • GARONER Thomas OD 0	BARRA V 780-745-1727 BEDET Frederick 00 4	
*PAX BUSINESS 750-741-5797 SYSTMS 760-839-1400 4 NFAST LANE 760-839-1400 4 SERVICES	1555	 PARKER Trudy OO 3 UHLER Steven E 760-839-2206 +6 	7312 • HINKLEY Mathew OO 1 7313 • MINNIX M 760-944-9201 2 7314 • OBERMAN Legnard OO 8	SANDERSON Diane 858-627-9020 4 10703 CLEARY Michael J 858-278-5099 +6 10704 SINGLEY Richard OO 3	114 • FABIAN Abel 760-294-6043 +6 115 MOCTEZUMA Nelva 760-294-5687 +6	
INSURANCE SERVICES 1061 ★KAYBYS CARPET 760-748-9810 1 STORE	DURAN Maria Luisa 760-740-0283 +6 GARCIA Linda 760-294-0752 +6	● WOODS Beresford OO 3 2005 ★FOX CHIROPRACTIC 766-233-9705 4	7315 • REED William OO 8	10705 LAMBETH Corey 858-565-1197 4 10706 XXXX OO 10707 • MERCER William 858-279-3466 0	• YANEZ Jesus OO +6 117 • DIOSO Jose OO 1 149 • CERPANO Decial OO 4	
x W 11TH AVE	URQUIDES Martha 760-294-4592 +6	★SELLSMART 760-233-7721 4 EXPERIENCE REALTY	7318 *CAREER 760-633-3110 4	10708 • GILMORE Kelly OO 4 10709 • NEAL Ronnie OO 8	119 MIZOKAMI Audrey 780-743-2893 +6 120 CUSTODIO Jun OO 4	
1101 *PEAK COMMUNICATIONS INC	1557	AWARD 2035 CREEKSIDE VILLAGE	GUTIERREZ J 760-633-3856 4	10710 • WHITLEY Graciela OO 9 10711 • DUBO S John OO 0 WINFREY Gwen 858-495-0455 4	122 PINUELAS Jorge OO 4 123 COPAS Coronado 760-745-8061 9 Lupe R	
*PEAK 759-740-5783 3	1574 MINSON Heidi 760-737-0143 +6	301 ALLEN Valerie 760-741-5808 +6 *CREEKSIDE 760-745-9911 VILLAGE	7319 XXXX 00 7320 • ANDERS Liz 760-634-82169 7 7321 KING Datas Lani 760-942-3884 4	10712 XXXX 00	EVERTS Referce	
*WAW 769-233-8899 3 1102 • IRWIN Louise OO 0 1104 • TRAN RI Thi 769-747-3519 9	MORTGAGE 1596 APARTMENTS	FAVALBHOY M 760-291~1912 +6 GONZALEZ Fernando 760-480-8367 4	X FOSCA ST 7410 XXXX 00 7411 • SCHAFER Derby 00	10714 • KENNY Daniel OO 0 10715 • SNYDER Richard OO +6 10716 • ANDERSON Roy OO 8 10717 • LOVE John 858-503-1547 4	PEREZ Horadio 760-747- 7881 4 126 • GUZMAN Erasmo 760-747- 3417 2	
	CRUZ Abaioy 760-761-1523 + 6 GUDINO Jorge 760-480-2596 4 JAIMES Antonio 760-746-5735 + 6	GULLO V 760-745-6624 3 HARVEY Patricia 760-294-7385 +6 HUGES Loremi 760-747-7538 5	7411 • SCHAFER Darby OO 7420 • COSGROVE Robert A 760-436-8094 3	10717 • LOVE John 858-503-1547 4 10719 • WILCZAK Pamela OO 4 10720 • GRIDLEY Judith OO 9		
•		⊕=no N	OT MAII		epipe.	

<u>Adjoining</u>

<u>TP</u>

<u>Source</u>

Haines Company, Inc.

ACACIA LN 2006

		11
SAN DIEGO NORTH	THE HAINES DIRECTORY	11 2006 ACADEMY PL
SSS BERTES Jamo Wiffe Belginer Sign DECEDIO (1997) 170-145-145-145-145-145-145-145-145-145-145	## CALL REPUIL Marin 50 - 0 - 30.0 1 1 1 1 1 1 1 1 1	### ### ### ### ### ### ### ### ### ##

BROTHERTON RD 2006

MILES MILE	110 BROOKS ST	SAN DIEGO NORTH	THE HAINES	DIRECTORY	2006	
SSC BROWN Childspoke 10	### DROCKS ST DAMESSA Name	3759 ■ ROBERTS Michael	Section Sect	92 FROEHLICHMAN MERCADO CHINES 1906 48 - 1906 4 MERCADO CHINES 1907 34 - 121 1 MENCADO CHINE	PASSEL Memail	X CARR DR 5869 640 640 Manual 5850 947 6476 ETER David 760-559-10 4 5867 9471 ETER David 760-559-10 5 5871 48ARK* INDUSTRIES 760-500-11 9 5872 48ARK* INDUSTRIES 760-500-11 9 5872 148 148 159 159 159 159 159 159 159 159 159 159
3610 ■ SPECL SURPONE SPECL	■ 0 BUS 1 RES 0 NEW BROOKSHIRE ST 92111 SAN DIEGO WEALTH CODE 3.7 WEALTH CODE 8.7 SERVING ST	259 XXXXX	MS CLAPK Area MS MS MS MS MS	X NASHST 2211 000 0 0 2219 0 0 0 0 2219 0 0 0 0 0 2219 0 0 0 0 0 2220 0 0 0 0 0 0 2220 0 0 0	9155 * ARROCRIVE NO. 585-776-4330 5 * ARROCRIVE NO. 585-76-4330 5 * ARROCRIVE NO. 585-76-4330 5 * ARROCRIVE NO. 585-76-191 2 * ARROCRIVE NO. 585-76-191 3 * ARROC	**JUBP N GYN ** **JUBP N GYN ** **JUBP N GYN ** **TABLE DOWN ** **POCTOR Gary ** **POCTOR Gary ** **POCTOR Gary ** ** 1 BUS 9 RES 0 NEW ** **BRUCEALA CT 92007 **CARDIFF BY THE SEA **WEALTH CODE 8 ** **DOWN ** **POLITION ** ** **POLITION ** ** ** ** ** ** ** ** ** **

<u>Adjoining</u>

<u>TP</u>

<u>Source</u>

Haines Company, Inc.

CANYON LN 2006

168 CANYON HILL CT	SAN DIEGO NORTH	THE HAINES	DIRECTORY	2006	
	19622 ■ QUAMARES Hids 3 19625 ■ PACHO Cheryle 19639 ■ DOXOLO CHINA Antia	THE HAINES 1737 \$1,40,4 Freshings	2556 ■ WATSON John 760-745-0313 2558 ■ FRACEE John 760-745-0314 2558 ■ FRACEE John 760-750-750-750 2558 ■ FRACEE John 760-750-750 2558 ■ FRACEE John 760-750-750 2558 ■ FRACEE John 760-750-750 2558 ■ FRACEE JOHN 760-750 2559 ■ FRACEE JOHN 760-750 2569 ■ FRACEE JOHN 760-750 2560 ■ FRACEE JOHN 760 2560 ■ FRACEE JOHN 760-750 2560 ■ FRACEE JOHN	2006 6625 BIGLEFY SMICK OO 4	9651 ■HITCHINSON OO 4
2007 2007	2781 B. SMITH Frederick 760-728-1869 4278-1869 42	Post	92025 ESCONDIDO WEALTH CODE 8 1208 ■ SERIMAN JAIN P 785-747-1608 1218 ■ VIALL STRANG CODE 98 1404.5 STRANG 1009 1219 ■ VIALL STRANG 1009 1219 ■	WEALTH CODE 4 9807 * DILAND Davids \$58,67,417 3 9807 * DILAND Davids \$58,67,417 3 9807 * DILAND Davids \$58,67,417 3 9808 * DILAND Davids \$68,67,417 3 9809 * ANDRY CRIDNO DAVIDS \$68,67,417	2022 1


<u>Adjoining</u>

<u>TP</u>

<u>Source</u>

Haines Company, Inc.

CARA ST 2006




<u>TP</u>

<u>Source</u>

Haines Company, Inc.

CHARISE ST 2006



<u>TP</u>

<u>Adjoining</u>

<u>Source</u> Haines Company, Inc.

CRANSTON DR 2006

CT SAN DIEGO NORTH	THE HAINES (25) DIRECTORY 2006
COUNTES Minitals COUNTES Min	RANDAL DR 2211 SAN DEGO MACHINE CORP. MACHINE CO

<u>Adjoining</u>

<u>TP</u>

<u>Source</u>

Haines Company, Inc.

CREST DR 2006

TP Adjoining

<u>Source</u>

Haines Company, Inc.

DARBY ST 2006

	SAN DIEGO NORTH	THE HAINES	DIRECTORY	2006	255 DARKWOOD RD
12740 ★AIR TECH 858-513-4200 4 FILTRATION ★BIOLOGICS PRCS 858-513-7514 4 DEVLP INC	*TEMPEST 858-668-0811 +6 MICROSYSTEM INC *TFW 858-748-4701 4 CONSTRUCTION	14282 ★E FACTOR MEDIA 858-513-9200 4 ★E FACTOR MEDIA 858-413-1600 4 INC	9086 XXXX OO 9090 WILLIFORD Steve 858-271-8467 +6 9091 RICA Charles CO 4 9096 A DINING Romeo CO 0	11970 XXXX OO 11973 • JOHNSON Craig OO 3 11984 • HOEFFS Robert OO 8	DARDEN CT 92126 SAN DIEGO
★BIOLOGICS 858-486-9850 4 PROCESS DEVELOPMENT	13475	★FN INTERACTIVE 858-413-0166 +6 14284 ★ASHLEY MORTGAGE 858-486-1852 +6 ★CENTURY 858-748-4665 4 APPRAISAL	9096 • ADINIG Romeo 00 0 9097 • PALLARES Roberto 00 0 X POLARIS DR	11985 • DWYER Brian 858-485-9622 8 X BRIARLEAF WAY	WEALTH CODE 6
★DUHIG & CO 858-679-8715 3 ★SERVPRO OF LA 858-270-5234 4	*INSULECTRO 858-513-4379 4 13535 **ADVANCED 858-486-9050 4 MACHING & TOOLING INC	★E REAL 858-218-3425 4	9102 • KEOBOUNHEUANG CO 0	12004 XXXX 00 12008 • UNGER Stephen 00 4 12010 • BAO J 00 4	X DARDEN RD
JOLLA 12755 *WALTER 858-513-4900 0 ANDERSERY	TOOLING INC X PARKWAY CENTRE	*REAL PACIFIC 858-486-3114 +6 REALTY GROUP 14288 *ASHLEY MORTGAGE 858-218-1900 +6	9105 GOODWIN Johnlinn 858-695-7924 • HERNANDEZ MIO OO 0 9106 XXXXX OO	12022 • VERENINI Nicholas 00 12030 • CHANG Yu 00 1	7570 • ALSPAUGH Robert OO 2 7580 • HOANG Michael 858-271-4609 2 7585 • KHUU Ngoc OO 4
12780 *COULEUR NATURE 858-513-1564 4 *GOT SAND INC 858-486-3165 4	DR 13625 ★RDO EQUIPMENT CO 858-679-9209 7	14288 ★ASHLEY MORTGAGE 858-218-1900 +6 ★HTK STRUCTURAL 858-679-8989 4 ENGINEERS ★PRIORITY ONE 858-218-1800 +6	9111 • BONILLA Ans 00 9 9112 • HERRINGTON John 00 4	X DAPPLE WAY ★ 0 BUS 13 RES 0 NEW	7590 ● GARCIA Martin 00 +6 ★ 0 BUS 4 RES 1 NEW
*KIDSVILLE 858-513-2529 4 *PUMP IT UP OF 858-748-4600 4	13630 *SHERWOOD 858-679-3000 2	★ PRIORITY ONE 858-218-1800 +6 INVESTMENTS ★ PRIORITY ONE REAL 858-748-1217 +6 ESTATE & LNS	AGENCY SANTOS George 858-689-0609 0	DAPPLE GRAY PL (04)	DARDEN RD 92126
12780 ★AETRIUM SYMTEK 858-375-8800 4 INC ★CONCEPTUAL 858-748-4222 4	13670 *DIASPEC INC 858-748-9226 0 *RES TECH CORP 858-679-2308 0	*REAL PACIFIC 858-218-1919 +6 REALTY GROUP 14290 *BAY AUDIO 858-486-5040 4	9129 • MAEKAWA Senjuro 858-578-7844 1 9138 • BUI Quang OO 0 PHAM Duyen 858-893-7370 4	92127 SAN DIEGO 16202 TRIPATHI Sanjay 858-485-0954 +6	SAN DIEGO
OPTIONS 12840 *CORADIANT 858-386-5801 +6 12850 *A7 ENGINEERING 858-679-7708 4	*TECK COMINGO 858-391-2934 3 ADVANCED MATERIAL *WINCHESTER 858-748-3090 4	★RAVE AUDIO-VIDEO 858-486-5016 4 ★ 160 BUS 0 RES 40 NEW	9139 ● WOOLDRÍDGE Gary 00 0 ★ 1 BUS 45 RES 2 NEW	16226 WARGO Devid 858-312-1681 4 ★ 0 BUS 2 RES 1 NEW	WEALTH CODE 6 10303 ● HOWARD John 00 2
INC *ANNABOOKS 858-435-2000 0	★XT WHEELZ 858-486-8303 1	DANNAN CT 92130	DANVERS CIR 92128	DAPPLE WAY (97)	10304 XXXX OO 10307 • WIESEHAN Douglas 858-388-2143 3
★IRDETO ACCESS INC 858-668-4800 4 X COMMUNITY RD	*XTREME WHEELZ 858-679-5599 1 13691 *BOYER MOVING& 858-486-6109 2 STORAGE	SAN DIEGO	SAN DIEGO WEALTH CODE 7	92128 SAN DIEGO	X PENROD LN 10310 • HAYWARD Dean DO 0 10311 • ADAMS Robert 858-966-4047 7
X DANIELSON ST	*ONE SOURCE 858-726-1160 4 ENERGY *RAINBOW 858-668-3260 4	WEALTH CODE 9 12755 NOLEN K 858-792-5105 7		WEALTH CODE 8 11906 • SERRANO Emest OO 9	10314 • NGUYEN Bich OO 0 10315 • OHAIRE Terrence OO 4
# 45 BUS 0 RES 6 NEW	PUBLISHERS ★SYLVANIA LIGHTING 858-679-5336 +6 SERVICES	NOLEN M 858-792-5105 7 12756 JONES Laurie D 858-794-5323	X LEWISTON ST 11907 • FORINASH Bruce 00 4 11915 • DEMATTEO Cerrie 00 4	11910 KASPAREK C 858-513-2785 4	O'HARE Jin 858-271-5336 4 O'HARE Terry 858-271-5336 4 10319 • BLACKMON David 858-549-4787 4
DANIELSON ST 92064 POWAY	*SYLVANIA LIGHTING 858-513-4634 +6 SERVICES *TEKWORKS INC 858-668-1705 4	SAGE Laurie	11918 • BALLAM R 658-451-3731 9 11927 • WILLEY Stephen 00 +6 11935 • NORTON Shari 00 0	11921 • LAU Alick CO @ 0 11922 • WESTLING Grenory I 858-748-5444m 7	10320 • AQUINO Alberto OO 0 10323 • VALENTE Emilio 858-586-1077 4 10327 • VONNOVAK William 858-695-2453 4
WEALTH CODE 6.3	X CROSTHWAITE CIR	12778 • BITTER Steven OO +6 X MCGILL WAY	11945 • COWBURN Frederick OO 3 TURNER Philip 858-676-0978 4	11927 • SHIGLEY Jonathan CO 4 11928 • HELFRICK John CO 0 11933 • NEALE Ann 858-486-6794 4	10328 XXXX OO 10333 • HANLON Michael OO 8
X COMMUNITY RD	13741 *AERO-TECH 858-748-7301 2 ENGINEERING *BUSINESS 858-679-3800 4	# 0 BUS 7 RES 1 NEW	11948 • ALFONSO Neil 00 9 11955 XXXX 00 11967 • WANG Benjamin 00 9	NEALE Ann 858-486-7444 4 11934 GEHLHAAR Kelly 858-748-1090 0 11040 NIMEGHARA Greenery CO 0	10334 DEE Mark 859-889-4794 +6 10339 XXXX OO XXX OO
13000 BUILDING *ANDY PARKER 858-748-5848 2	SPCLSTS INC *BUSINESS 858-391-0303 4	DANTE ST 92117 SAN DIEGO	11988 • HARDMAN Kerns 00 3 11975 • MILANO Shane 00 4 11978 • MIYAZONO Max 858-485-1817 4	11940 • DEMANGE OO +6 Christopher 11946 • AUTUS Elaine CO 4	10343 FRIERSON Sam 858-653-4669 4
	CONSULTANTS *MANPOWER 858-486-4504 4 TRAINING CENTER	WEALTH CODE 5	11987 • MILLEN Richard S 858-487-8416 11988 • GALLUCCIO Susan OO 9	11955 • SAMARITONI Brian OO 3	10353 • TSAO Tun OO 0 10354 • COHEN Martin OO 0
*NAPRODIS INC 888-486-8655 4 *PRINTING DIVISION 858-748-3733 4 THE *PROFSNL PRNTG & 858-679-9265 4 DISTBN	*PHONE SYSTEMS 858-679-3900 0 PLUS *PRODUCTION 858-679-9480 2 MECHANICAL INC	X LIMERICK AVE	11995 ●EDELSTEIN Scott 00 4 ★ 0 BUS 16 RES 1 NEW	11960 • CRUZ Jeremy CO 8 11963 • WRAITH C Peter R 858-486-4163-9 4	10357 • TAYLOR Todd OO 3 10363 • CASTILLEJOS Cesar OO 8 10366 • GALLENBERGER OO 0
# SIGN UP 858-486- 6771 1	*SENKO ADVANCED 858-413-1380 4	5204 • OUANO Jose OO 0 5214 • GUERRA Jacinto OO 9 5215 • ROURUS Chris OO 1	DANZA CIR 92127 SAN DIEGO	11976 • ROTKIEWICZ Alan OO 0 11979 • SLOSS Darwin OO 6 4 11982 • MATEO Emerson OO 0	X DARDEN CT
★THE PRINTING 858-679-8319 4 DIVISION	13750 *BRIECK 858-679-9928 4 CONSTRUCTION& RESTORATN	5228 • KNAPHUS Kraig OO 0 5229 KING Willard J 858-278-9288	WEALTH CODE 8	11987 • KITTREDGE William 858-879-0689 4 11995 • HUANG Richard OO 3 11996 • KELLEY Tim 858-679-9675 7	10372 • ARYAN Hani OO 2 10373 • RODRIGUEZ Taeko OO 0 10383 • HENRY Robert 858-566-7814 9
# VALIAN 7 858-513-7941 4 1 TECHNOLOGIES INC # VOS SYSTEMS 858-679-8027 2	*BRIECK 858-679-9930 4 CONSTRUCTION& RSTRTN INC	5243 • SMITH Nancy OO 9 5254 XXXX OO	X CABELA DR	12001 • NEAS Greg OO 4 12002 • DEVINE Dan 858-679-9632 7	10386 •TRANTuan 00 2 10394 •KREUTZ Orlo 00 8
*VOS SYSTEMS 858-679-8929 2 13000	*AMER EAGLE 858-748-7178 4 PRINTG & COPYING	5257	11514 • KUTZNER Andrew CO +6 11517 • BLALOCK C 858-613-1499 8 • BLALOCK D 858-613-1499 8	12008 XXXX 00 12009 • STANLEY W 856-679-6664 1 12014 • TU Kuang 00 3 12015 • ADAMS Terra 858-391-1626 4	X FLANDERS DR 10410 • PITCHARDO 00 8 Fernando
CORPORATION *FAUST 858-391-3300 4 MANAGEMENT CORP	*AMER EAGLE 858-486-8974 4 PRNTG & COPYING	X SAGASTI AVE	11524 EK Robert 858-592-5014 +6 • HERNANDEZ 00 +6	12019 • MANZANO Sonny 00 2 12020 • TRUONG Human 00 0	10420 • SPINK Roger E 858-549-4800 10421 ELLIOTT Sharon 858-578-5014 3 PRICHARD Aaron 858-527-1024 4
*GEOPERCEPTION 858-486-3015 2	*CREATIVE SHADING 858-668-1998 4 *LASER DIRECT 858-748-8395 2 * 858-486-4959 4	5303 • NELSON B L 858-571-1116 5329 • HEDRICK B 858-277-5460 0 5343 • FABIAN Carlos OO +6	Domingo 11527 PETERSEN Allan R 858-487-8423 11534 RON Stephen R 858-485-6459 11537 ● GOOHS E L 858-485-5956	12025 • ZIMKIN David 00 4 12026 • SOUCEK Thomas 00 3	VITALE Joseph
ASSOCIATES ★ HANG TEN 858-391-3380 2	PLANETCOMPUTER S COM INC	X ONATE AVE 5357 • GARCIA Eduardo 00 4	11537 ●GOOHSEL 858-485-5956 ★ 0 BUS 8 RES 3 NEW	12037 • BEATTY Edward 858-668-2946⊕ 3 • BEATTY Friward 858-668-2969⊕ 3	10431 ◆ SANCHEZ Efren 858-653-3796 4 10440 ◆ ESTRADA Jesse OO 8
*INT'L LICENSING 858-391-3380 2 CORP *LIGHTNING ROLT 858-391-3380 2		5371 • RIXEY John 00 0 5385 • CALDERON Miguel 00 2	DAPHNE CT 92011 CARLSBAD	12038 • HUFF Sunny OO 4 12041 • NGUYEN Minh OO 1 12042 • ALVAREZ Jose 858-748-5220 0	10441 XXXX 00 ★ 0 BUS 40 RES 1 NEW
*SOFTEWARE 858-413-4200 4 CINEMA *STELZNER 858-748-7800 3 CONSULTING	*TIE ONE ON 858-551-2051 4 *TIE ONE ON 858-513-9169 4 *TIE ONE ON 858-454-5474 4	X DOLIVA DR ★ 0 BUS 17 RES 1 NEW		12045 • ANGUS William OO 3 12046 • SANGHVI Stephen 858-679-1927 0	DAREN GLN 92026 ESCONDIDO
*THE LAW OFFICE OF 858-679- 6601 4	*WESTRN FIELD 858-391-9105 4 SERVICES INC *ZIPS TUMMY 858-486-5131 0 BUSTER	DANTE TER 92084 VISTA	X LINDEN TER 814 HEYING John F 760-438-4205 815 XXXX 00	X DAPPLE CT 12050 • PENNER Kent OO 8	WEALTH CODE 7
13029 *CLARITY DESIGN 858-668-2981 3 INC *COMNTY MEDIATION 858-486-8886 4	13771	WEALTH CODE 5	815 XXXX OO 816 KITZMILLER J R 760-438-7409 817 + HARLEY Donald OO 3 818 REITMAN Sidney 760-931-1691-e	12053 • STINEBAUGH Jon OO 1 12056 • COTE Mark OO 4 12057 • MEYERS Cindy OO 4 12062 • BUCHANAN Robert D 858-679-9617 7	2014 • STRIEBEL Eugene OO 4 2015 • BARLOW William OO 0
*COMNTY MEDIATION 858-486-8886 4 CENTER *DAYLIGHT 858-391-1010 +6 SOLUTIONS	★OLHAUSEN GAME- 858-679-8355 4 ROOM SERVICE	X VERONA HILLS PKY	819 ADDEN Herbert 760-431-8258 820 • ENRIGHT James D 760-931-5786 4	12065 • HOGAN J 858-679-1116 3 • HOGAN M 858-679-1118 3	2018 • STRIEBEL Eugene 760-432-0158 2 2017 • FERBRACHE Glen OO 9 2018 FERINGER W C 760-480-9306
*INTELLIGENT 858-679-4140 2 AUTOMATION CORP *LOWE 858-668-1720 3	*RAYMOND 858-679-1800 3 HANDLING SOLUTIONS INC	X FIORI DR	821 XXXX 00 822 XXXX 00 823 •WAGNER Justin 00 0	12058 • SCHACHNE Joel 00 1 12071 • KITABJIAN Paul 00 2 12072 • LELING Stephen 00 9	2020 XXXX OO 2022 • JACKSON Kimberly OO 4
*LOWE 858-668-1720 3 ENTERPRISES RSDNTL ADVSRS *RESTORED TRUSTS 858-486-8886 4 *SANDERS SUSAN J 760-788-5668 4	13821 *AZTEC 858-513-4350 2 MANUFACTURING GROUP 13830 *ANYTIME TOWING 858-486-0664 8	2202 XXXX OO 2203 • BAZA Great 760-597-9596 +6	824 • SHEFRIN Gene 760-431-1142 7 825 • PALLIA Donald 00 0 826 COMEON Robert 780-930-4692	12078 • MORRAN Alan OO 4 12079 • SAVATT Mark 858-486-3232 0	★ 0 BUS 8 RES 0 NEW
*SANDERS SUSAN J 760-788-5668 4 ATTY *SANDERS SUSAN J 858-486-8886 4 ATTY AT LAW	*ANYTIME TOWING 760-742-2071 8 *ANYTIME TOWING 760-788-7003 8	2209 • WHITMAN Patricla OO e 0 2214 • SANCHEZ Richard 760-727-2392	827 XXXX 00 828 • DEMAIO Ralph 00 4	12084 • MAYNARD Gregory OO 8	S DARIEN DR 92024 ENCINITAS
*SIGE 858-668-3541 4	*ANYTIME TOWING 858-693-1898 8 *RANCHO PENSQ 858-484-4426 9 TOWING	2215 • PEIRCE Juliana 00 0 2219 • SHOEMAKER Chase 00 4	★ 0 BUS 15 RES 0 NEW DAPHNE ST 92024	12095 XXXX 00 12096 • CONE Donald 00 9 * 0 BUS 61 RES 1 NEW	WEALTH CODE 4
*STEPHEN GOULD 858-668-3042 3 CORPORATION 13100 *HARBOR 858-513-1800 9 PACKAGING	13831 ★MASTERPIECE 858-391-3344 3 LEADED WINDOWS ★MASTERPIECE 619-229-1557 3 LIMOUSINE SERVICE	2226 XXXX 00 2232 • PATINO Karla 00 0	ENCINITAS	DARBY ST 92025	X VALLEYDALE LN
13125 *ANDMORE 858-513-1835 +6 PRODUCTS	*MASTERPIECE 760-291-1953 3	2238 • HARRELL Christine 760-599-5804 8 2241 XXXX OO 2244 • GUTIERREZ OO +6	WEALTH CODE 3	ESCONDIDO	108 • LOVEJOY Clndy Phd 780-438-1301 4
*ANDMORE 858-513-6352 +6 PRODUCTS *PAC WRITING 858-513-3653 +6 INSTRUMENTS	13851 *COAST IMAGING 858-375-0139 4 SYSTEMS *PROTEL 858-218-2000 3	Magdalena 2250 ● HARRINGTON Dean OO 1 2256 ● BELL Shannon OO 0	X NEPTUNE AVE 120 • VIOLI Frank 00 1	WEALTH CODE 6	119 O JEFFREYS M.R. 760-753-2621 1
★PDICOATINGS 858-679-0742 +6 ★SAGE SYSTEMS 858-530-8038 +6	*PROTEL COMMUNICATIONS	2262 • DEBONA Romaine OO 9 2265 • SIGAFOOSE David OO 3 2268 • MCDONALD Gregory OO 0	124 ADAMS Robert 760-487-1823 4 • VIOLI Frank 00 2 128 • FURMAN Grace 760-633-4274 3	X MONTVIEW DR 2101 • PATE Christopher 00 4 2102 • SAL SBERRY Laslie 760-745-5678	128 • ANSEDE Richard OO 4 131 SANDERS C M 760-753-4640
13135 *CAVALRY SYSTEMS 858-513-3958 +6 *CLEAN BEGINNINGS 858-513-2558 +6 DISTBN INC *EASY TO GET 858-486-9859 +6 WIRELESS	13861 *DYNASTY 858-486-0120 0 PRODUCTS *DYNASTY 858-513-3857 0 PRODUCTS	2269 • BELL Andrew OO 0 2274 • CHEN Lek OO 4 PIID BARTI Cortile 780-727-7162 4	132 ■ DINSMORE Roger 00 ⊕ 0 134 ■ MILLENACKER 00 0 Michael	2108 • TANIELU Robert CO 4 2109 • EVANS Eric R 760-745-9321 2	132 LINDE Chuck 760-753-1436 135 • GINSBERG Ana OO 4 136 ANDO A 760-634-1454 4
* HYDRO SCIENTIFIC 858-486-8825 +6	PRODUCTS 13871 *COBRA PRECISION 858-391-9224 2 13881 *DEPUTY SHEFIFF'S 858-486-9009 2 ASSN	2277 • BOWE Marilyn 00 0 2280 • SUNNANONTA 00 3 Poosana	135 HESSELING Ross 750-436-7577 • KELLY Scott OO 9	2114 MATTHEW Shade 760-781-1428 4 • SHADE Matthew OO 4 2120 • ROSS Leonard OO 0	140 • DUVEL William CO 1 MARTIN Terry 760-436-5845 4 144 • FISCHER Douglas CO 4
WEST INC ★HYDRO SCIENTIFIC 858-530-9007 +6 WEST INC	X BLAISDELL PL	2283 ● SONBOLEH Larry 00 0 2289 ● GLEIFORST Ami 00 4	LAUER Crystal 760-943-1924 136 ● BROWN Darrin OO 2 147 XXXX OO	2120 • ROSS Leonard CO 0 2121 • PASCUAN Michael R 780-738-3711 1 2126 • SIDDIQUI Adnan CO 0 2129 • WEDDLETON Mark CO 4	148 • ANDERSON John CO +6
*IMAJINE LLC 858-748-8480 +6 *UNDERGROUND 858-679-9551 +6	X STOWE DR	★ 0 BUS 25 RES 2 NEW DANUBE LN 92126	161 • BROGI Esther 760-753-5144 1 181 HUEBNER John 760-436-6993 4	2132 • HINDS Luz 00 +6 X CHARISE ST	149 • ALTOUNIAN Mary OO 0 153 • HARLOFF Kathryn OO 4 157 • HARLOFF Kathryn OO 0
13200 *BOWE BELL 858-513-7847 +6	14040 *RES MED 858-679-2811 2 *RESMED 858-746-2400 2	SAN DIEGO	★ 0 BUS 13 RES 0 NEW DAPPER CT 92126	2138 • TAYLOR Jason 760-741-0182 0 2144 • SAVEDRAR 760-745-7588 3 2150 • WITT Julie A 760-735-9860 4	★ 0 BUS 19 RES 2 NEW DARKWOOD RD 92129
DISTRIBUTION CENTER	14100 *APW ELECTRONIC 858-679-4550 1 SOLUTIONS *APW ELECTRONIC 858-375-2200 1 SOLUTIONS 858-375-2200 1	WEALTH CODE 6	SAN DIEGO	2156 ● EVERS Steven OO 8 2162 ● OKONSKI John 760-743-4448	SAN DIEGO
13225 *CORPORATE 858-859-6767 3 EXPRESS EXPRESS MART	SOLUTIONS *MEDVANTX INC 858-748-3909 +6 14111 *GEICO INSURANCE 858-513-9262 0	X PEGASUS AVE 9001 • PADUA Aveilna 00 3	WEALTH CODE 5	2168 • DORMAN Wirt H 760-741-9327 2174 • MANTHE Justin 760-740-0661 2 2180 • JONES Deboreh OO 0	WEALTH CODE 8
*CORPORATE 858-859-6780 3 EXPRESS ICGS *CORPORATE 858-859-6790 3 EXPRESS OFC PRODUCTS	*GEICO INSURANCE 858-848-8200 0 14145 *MITCHELL REPAIR 858-391-5000 1	9006 XXXX OO 9007 • ANDERSON Tomes OO 8 9010 • GLASSMAN Matthew OO +6	X JONNY LN 8404 XXXX 00 8414 • SAMOT Cessir 00 2	2186 • BACAL Marie OO 8 2204 • VORWITH Cary OO 1	X PARK VILLAGE RD
EXPRESS OFC PRODUCTS X THATCHER CT	14255 *SOUTHWST 858-513-2484 4 BAPTIST	ZUNIGA Eva 858-549-3324 4 9016 • DODSON Ralph OO 0	8424 • BYOUS William OO 0 8434 • Al MADO Melvon OO 2	2210 • RICHARDSON Edwina OO 1 2216 • MELBO Wayne 760-489-9339 2222 • ONTIVEROS Lynne OO +6 2228 • CHITTAPHONG Steve 760-743-8667	Saishankar 12110 • PIPES Derek 858-484-2288 8
13400 ★MESA LABEL 858-668-2820 4	14259 *PARADIGM CORP 858-668-3104 +6 ** ** ** ** ** ** ** ** ** ** ** ** **	9020 • PRZYWARA Jim 858-588-0472	8435 XXXX OO 8444 CEREZO Gibert 858-693-6193 3	2234 • BUCHHOLZ Mark OD & 0 X CARA ST	12115
★SATCOM 858-486-6600 4 ELECTRONICS INC ★UNDERWATER 858-513-9100 2 KINETICS	14261 ★BRIAN SHIN 858-413-0194 +6 INSURANCE AGENCY ★KERSHEK AND 858-435-2188 +6		8454 • POMA Shawn OO 4 8464 • CONGER George OO 0 8465 • LEAR Harold CO 0 8474 • JANZEM Philib OO 8	★ 0 BUS 26 RES 2 NEW	12125 • WION Hae 858-760 9396 4 12126 • CAPO Arthur OO 8 12134 • BONDOC Elwin OO 8 12135 • ANCHETA Jackson OO 0
	SHULAR *KERSHEK DENNY 858-435-2188 +6	9031 XXXX OO 3 9035 LIPIN Howard OO 3 9040 BREWER John OO 0 9041 BRARE William OO 0	8475 • TOENNIES Larry 858-578-0705 9	DARCY LN 92065 RAMONA	
1345 *COLEMAN AMERCN 858-679-0414 4 MVG SERV 13475 BUILDING * 2197 CENTURY 858-218-1410 4 MORTGAGE BANKERS	*SHULAR MARK 858-435-2188 +6 ATTY 14265 *AMEIA DEALTY 8 958-679-7900 +6	X ELBERT WAY	MOON J 858-566-6039 +6 8494 • SHOOP Robin D 858-271-6335 2 8495 • MCGILLIVRAY OO 0 Shiftporn	WEALTH CODE 7	12145 • KE Trang CO 3 12150 • ADELNIA Ramin 858-464-3770 4 12155 • WILLIAMS John CO 4 12158 • SIU Staven CO 2
BANKERS *CHILCOTE & 858-486-5270 +6 COMPANY INC *DATA STRATEGIES 858-514-0300 +6 INC	14265 ** AMEIA REALTY & 858-679-7800 +6 LOANS ** AUS-VISA EXPRT 858-679-7800 +6 DBRH 858-679-7800 +6	9047 • OMABTANG Romeo 858-566-4492 9053 • DELUNA Tomas OO 0	★ 0 BUS 15 RES 1 NEW	X VIXEN DR	X BORZOI WAY
*DATA STRATEGIES 858-514-0300 +6 INC *LT CREATIVE 858-499-0290 4 COMMUNICATIONS	*CHEW DEBORAH & 858-638-1500 +6 ASSOCIATES *CHEW DEBORAH & 858-679-7800 +6 ASSOCIATES	Christopher 9060 ◆ ESKEW Lawrence OO 8	DAPPLE CT 92128 SAN DIEGO	1320 XXXX 00	12165 XXXX OD 12166 ◆ XIA Gang 858-484-2984 3 12174 ◆ BRATT Lars OO 2
COMMUNICATIONS *LI CREATIVE 858-748-0777 4 COMMUNICATIONS *MARCAP VENDOR 858-218-1660 4 FMC CORP	*CHEW DEBURAH & 858-638-9008 +6 ASSOCIATES *CHEW DEBURAH & 858-638-9008 +6 LAW OFFICES OF 14269 **RRR INVESTMENTS 858-391-5530 4	9066 • RAVARRA Shirley 858-537-9488 4 9069 • BUI Ha OO 0	WEALTH CODE 8	VARGAS Chris 760-788-6902 4 1382 BIGGS Wm A 760-789-0595	GEACH-BRATT Krisin 858-538-8960 4 M 12179 •LOPEZ Thomas 00 0
	14269 *RRR INVESTMENTS 858-391-5530 4 LLC 14280 *CAD DESIGN INC 858-668-3505 4	9075 • BAUTISTA Norman 858-566-4212 9076 • MADIGAN Thomas OO 4	11950 XXXX 00	BIGGS Wm A 760-789-6886 ★ 0 BUS 6 RES 0 NEW	12182 • KWONG Andrew CO 8 12189 • DAVIS Joshua CO 2 12190 • HOELSCHER David R 858-538-5521 9
★PROTOCOL 855-391-2701 +6 ★SILICON BORDER 855-748-9700 4 DEVELOPMENT		9080 • ROMERO Emest OD 0 9081 • ERICKSON Steve 858-578-4128 7 9085 • TRIEU Tonl 858-695-8659 3	11951 • BONOMI John OO 8 11961 • DELAROSA Arturo OO 2 11962 • PINE Tamara 858-513-2698 4		HOELSCHER M 858-538-3488 9 12195 WIGGINS Danald OO 4
1		l ⊕≅∩∩ N	OT MAIL	I	I
© HAINES & CO.,	INC, INFORMATION ON THIS PAGE MAY NOT B	E KEYPUNCHED, ENTERED INTO A COMPUTER (OR PHOTOCOPIED, IN ANY MANNER WHATSOEV	ER EXCEPT AS AUTHORIZED IN WRITING BY HA	UNES & CO., INC

<u>TP</u>

Adjoining

<u>Source</u> Haines Company, Inc.

LARRY LN 2006

60 ARKDALE AVE	SAN DIEGO NORTH	THE HAINES	DIRECTORY	2006	
LARKDALE AVE 92123	13228 • CURRIE Richie 00 +6 13241 • HOLST Michael 00 ÷ 1 13242 • VOLSKY Joel 00 9	2876 XXXX 00 2886 • SEDILLO Phyllis 00 0	11422 • MANZUK Charles OO 4 11426 • GELLER Susan OO 4 11429 • WEINER Richard OO 4	1595 ●JETT Charles OO 0 ★ 0 BUS 7 RES 0 NEW	1610 • LUNDBERG Robert OO 3 1612 PORTER Key 760-767-7748 3 1614 • ROWEJ 760-767-4369 4
SAN DIEGO WEALTH CODE 0.6	13255 • BAO Gang 00 0	X KEIR ST 2904 • GANDOLFO Paul P 858-278-4690	11429 • WEINER Richard OO 4 11430 • CRISOSTOMO OO 4 Norterto 00 4 11436 • RANGEL Pedro 858-547-1805 9	LAS ARBOLEDAS (05)	1616 • OAKES William J 760-767-7444 9
	13267 • AHN Sung OO 4 13268 • WANG Shlouming OO 2 13281 • RHIM Hyung J 858-523-0208 4	2905 • SEDILLO David 00 0 2910 • SLOAN Jeffrey 00 7 2911 • TANKSLEY Gerard 00 0	11441 XXXX 00 11442 • SMITH Stephen 00 0	92067 RANCHO SANTA FE	1620 • LUERS Larry 1622 • EDWARDS Carol Pel 750-767-5927 + 6 1624 • SANDS Cynthia Ann 750-767-3454 4
X NEVA AVE 8210 LI Xue 858-694-0361 8 • QUAN Chat K 858-279-7238	13282 XXXX OO 13293 • BEHBOODY Farded OO 3 13294 • ESPINO Sandy 858-793-0893 1	2911 • TANKSLEY Gerard OO 0 0 2916 CANSECO Barbara 858-278-2785 +6 • WILLARD John OO 4 2917 • JESSOP Charles OO 8	11447 • NOURI Zakaria 00 4 11448 • BATALLER Adonis 00 4 MORIMOTO Punishi 858-578-3984 3	WEALTH CODE 9	1624 SANDS Cynthia Ann 780-767- 3454 4 1626 • KRATZ Hugh 780-767- 4878 1628 HOLT Maxine 760-767- 3229 1630 • BENDANIEL David 780-767- 5715 1
8220 • CHAVEZ Blas OO 0 JESSOP Heidi 858-268-9989 + 6	★ 0 BUS 15 RES 1 NEW	NATIONS Judith 858-292-0402 4 2923 • FLORES Randal 00 +6 2924 • BEST Brian 00	11453 • KIM Chang Song 858-549-4818 11454 • JOSLIN Richard OO 0 11459 • FRANK Barbara OO 1	P O BOXES ONLY NO DELIVERY BY ADDRESS	1632 • SCHORERT OO 3 1634 • ESPARZA David OO 4 1636 • DELLARIPA Tony OO 0
8231 • GREDVIG Jane OO 4 8240 BIDDLE R W 858-292-9302	LARKHAVEN GLN 92026 ESCONDIDO	2929 *BRAZILIAN 858-654-1029 4 DAYCARE 2930 MENNIS Richard A 858-560-9842	11460 JIRON Stone 858-537-0981 4 • MEIER William OO 4 11466 • NGUYEN Chan OO 9	6635 KLAUS J 858-759-4026 2 KLAUS Lg 858-759-4026 2	1638 CONWAY Rita A 750-767-4851 4 1640 NATHAN Ari OO 4 1642 O'BRIEN Dee 760-767-4804 4
8251 XXXX OO 8252 ESCARCEGA Luís 858-292-4284 4 MCCRARY Naomi 858-277-0233	WEALTH CODE 5	2936 • DIERCKS Chris 858-277-7923 • DIERCKS Pathy 858-277-7923	11471 • LITJEN William 00 0 1 11477 • VANHORN Francis 00 9 11483 • TSUI Hsin 00 9	6654 • SIMON Benjamin OO 6675 • OCAMPO Carolina 858-759-0487 4	OBRIEN John
8264 • WORTHAM Edswell OO 0 X MACAWA AVE	1702 RACK Jeanne 760-745-5056 4 1705 • VOLZ William OO 9 1706 • CHERNISH George OO 8	2942 • DAO Ninh OO 0 2943 CUNNINGHAM Dillion 858-278-2106	11484 • HADDAD Elad 858-549-2021 3 11489 • OHAIR John OO 0 11495 • SIEGEL Joel OO 0	★ 0 BUS 5 RES 1 NEW	ORLANDER Milton 760-767-7406 +6 1646 • LOIZOS Bonnie 760-767-5698 8 1648 • GLASGOW Mary OO 4
8275 • WONG William 858-565-0318 0 8276 • GUERRERO Peter 858-569-0292 3 8288 • HOVEY Thomas A 858-560-7068 2	1709 • VERMEYS Carllon 760-745-8385 8 1710 • HALL Eric OO 4 1713 SEHRT Ed 760-737-8970 4	X GERALDINE PL 2952 ● CARICLA Sharon 858-277-6559 2960 ● SEMTNER Eric 00 ⊕ 1	X SPRING CANYON RD	LAS BANDERAS DR 92075 SOLANA BEACH	1650 • MOCERI Dominic OO 4 1652 • PETRAVICIUS Stasys 750-767-4919 1654 • COLEMAN Clardy 760-767-9999 4
8290 LAGOS Cristina 858-309-8204 +6 PANESSA Crystal 858-300-7466 +6 8295 XXXX OO	1714 HOFFNER James 760-747-1315 1717 • WOOD Brian OO 4 1718 • ANDREWS Franklin OO 0	2968 KAMRATH Leroy A 858-277-9031 2978 • GRAHAM J 858-576-7439	★ 0 BUS 31 RES 1 NEW LARRABEE AVE 92123	WEALTH CODE 8	1656 • PERLIAMN Gregory OO 4 1658 • PERLIAMN Joanna CO 4 1660 • PERLIAMN Joanna CO +6 1660 • PERLIAMN JO
X KRENZ ST 8301 HENRY Cody 858-874-0767 4	1722 o O'TOOLE James R 760-745-8947 7 1723 • RAHNAMAIE Akram OO 9 1726 • TODD Bob 760-294-3419 4	X ROHR PL 2988 • HUBELE Thomas 00 3 3012 BEE Mike 858-569-5668 1	SAN DIEGO	X LOMAS SANTA FE DR	1666 • FRASER Robert 760-767-3160 4 1668 • HUTCHINSON Mary 750-767-5190 4
8302 XXXX OO 8303 PEREZ Nelly 858-569-8631 4 8305 STEPANIAK Craig 858-573-0145 3	1734 • HENNIG C 760-233-2776 2 1738 • SCARD Thomas OO 1 1739 STOREY Harold L 760-480-6112	 BERTHAUME Michael CO 4 SELZER Julie 858-569-5068 1 3022 BLAKE C E 858-277-7348 	WEALTH CODE 4	150 KELLY Richard T 858-793-1280 7 152 HOPTON Douglas E 858-792-7242 154 COMINA Kennith P 858-259-8420 +6	1670 • ZANE Adam CO +6 1672 *RAMS HILL COMMUNITY ASCTN 1674 DAHI REPG Polytics 750,767-1269 2
8303 PEREZ Nelly 858-569-8831 4 8305 STEPANIAK Craig 858-673-0145 3 8307 XXXX OO 8308 XXXX OO 8310 XXXX OO 83110 XXXX OO 8314 ORTIZ Gilberto 858-665-1495 4	1742 • CUNNINGHAM OO 9 Tatters 1743 • SCHNEIDER Ardth 760-747-3838	3031 • SMITH Jeffrey OO 4 3032 • MAGSARILI Elvira 858-278-3837 4	X HARCOURT DR 9452 • ABBOTT Saily 00 3 9466 • MILLER Jeraid 00 4	156 DEBLIS Nicholas 858-755-4522 158 ● ORCURKE Robert OO 4 160 ● KONTOFF Philip S 858-259-6534	1674 DAHLBERG Patricia 760-767-1269 2 1675 *RAMS HILL 760-767-5595 9 PROPERTIES 1676 = PARKES Silveyo OO 3
8317 MCADOO Clifford 858-576-0988 2 8337 MCCORMICK George 858-751-0380 + 6	SCHNEIDER Geo H 760-460-8572 1746 • BRYAN Dennis CO 2 1747 • COMPTON James OO 0	3042 • ZIZZO Louis OO 9 3051 • CARDOSO Joan 858-560-8337 2	X PALACE DR	162 GUTZMAN Gerald D 858-755-2846e 164 • KENYON Shari OO 4 166 • GRAPF Jacklyn OO 4	1702 • HERMAN Daniel CO 0
8338 ABRIGO Clyde 858-292-7434 4 8341 XXXX OO 8343 BINGHAM Antonette 858-715-3870 4	1750 • MURPHEY Miriam OO e 0 1751 LANDIS D E 760-294-6854 + 6	3061	9480 BOYLE Donald M 858-268-9501 4 9494 •TRAN Walki 858-576-4378 8 9502 •DELAVEGA Ruben OO +6	168 • MATSUMOTÓ Samuel 858-755-4998 8 N 170 • MOORELAND OO 0	1708 • BALSAVICH Mary OO 4 1710 • HOPE Kathlens OO 4
8344 LANSFORD Erika 858-268-9656 4 8355 DEMING John 858-278-1216 4 8356 XXXX OO	1755 • COLTON Shella CO 0 SCHOENBERG Dani 760-294-6544 + 6	X MOBLEY ST	X LARRABEE PL 9516 • FARADJOLLAHI 00 8	X SAN ANDRES DR	1712 ■ MCMANUS John 760-767-3567 3 1716 ■ FUGARD Athol 760-767-5586 ★ 2 BUS 45 RES 8 NEW
8359 XXXX OO 8361 XXXX OO 8362 GREEN Kelvin 858-874-0575 +6	1759 o JONES Hywel 760-743-2343 2 1761 o LUTZ Albert W 760-781-3766 9	★ 1 BUS 85 RES 3 NEW LARKSPUR CT 92078	9530	★ 0 BUS 11 RES 1 NEW LAS BRISAS CT 92009	LAS COLINAS 92067
8367 XXXX OO 8369 XXXX OO 8371 LEUA Adriana 858-974-3965 2	OLUTZ Albert W 760-781-3764 9 1762	SAN MARCOS	9552 XXXX OO 9562 • JAMES Gregory OO 8	CARLSBAD	RANCHO SANTA FE WEALTH CODE 9
RIOJAS Adriana 858-751-0744 2 8398 GRICE Raymond 858-569-8249 +6 X LARKDALE PL	1765 • CHEUNG-QUON OO 3 Jerraldeane 1766 XOOX OO 1769 • MATTOS Michael OO 3	WEALTH CODE 7 643 • VALDEZ Jennifer 760-510-8368 4	9563 • RICHARDSON John OO 0 SHRIVER G 858-300-7734 + 6 9570 • STARK Staven OO 8 9571 • SHRIVER Greg OO 0	WEALTH CODE 8	P O BOXES ONLY
8400 CHISHAM Yvonne 858-874-8704 4 8418 EVANS Lisa 858-715-0023 + 6	1777 • COLFORD Steven OD 2 1781 • SCHARTON Denise OD 4 1789 • SAMPERE Mary 750-741-7369 1	648 • WANG Xiangun 760-591-4937 4 649 • MARTIN Jimmy OO 0 652 • KELSO Richard OO 2	9579 GAMBILL Dennis 858-650-0344 4 • RICHARDSON John OO 0 9582 • HAHN Rob 858-492-9988 0	X FOSCA ST 7321 • MARINELLO Fred 00 3	NO DELIVERY BY ADDRESS 6317 ● MORET Joan 858-759-2215 1
8419 SIPES Dawn 888-277-0088 D 8429 BRANSON Jason 858-569-2445 4 8434 XXXX OO 8435 XXXX OO	1793 RUTTER Daniel 760-294-3912 4 1797 • BRANTNER Thomas 760-739-7209 3 1801 • ENGELKRAUT Theda 760-741-1639 0	655 • WHITE Laura 760-471-7352 4 659 • RABAGO Sandra CO 2 660 • PHEI PS John CO 2	9587 • LUDWIG Kevin OO 9 9592 • COIL ING Brian OO 4	7322 • BEDOLLA Lance 760-635-1511 4 7323 ZERLAUT Frederick E 760-942-1639 7324 • SULLIVAN Timothy OO 8 7325 • NITO/NITZ Harold OO 0	6345 • COX Jameson OO 4 6347 • LUSTIG Michael OO 4
8437 GULLY Jonathon 858-571-2096 + 6	★ 0 BUS 40 RES 2 NEW	663 • MITCHELL David OO 4 664 • ADESSA A J 760-744-5703 2 671 • LUKICH Michael 760-744-0093 4	9595 • RICHARDSON John 858-279-4647 W	7326 • KILKENNY Patrick J 760-753-5023 7327 • CHASE Kenneth OO 3	8409 • COX Mary CO 4 6427 DOYLE Charles 858-756-5580 5 6449 • BACA Jack 858-759-0737 0 • BACA Jack 858-759-6889 0
8457 XXXX OO 8460 CORRALEF Dennis 858-300-7420 + 6	LARKHILL DR 92084 VISTA	X WINDRIDGE CIR 712 • PADUA Allen 00 2	X RONDA AVE ★ 0 BUS 22 RES 3 NEW	7328 ◆LECLAIR Jay 760-436-5068 7330 ◆KANE Donna OO 4 7331 ◆NOLAN F J 760-436-9547⊕	6465 • BERGMAN C E 858-756-3372 6465 • PENNOCK David 858-759-0859 6533 • OLDFIELD David CO 4 6557 • SZATHMARY Susan 858-759-2594
8469 XXXX OO 8477 XXXX OO 8481 BUDD John E 858-278-2461 4 8489 MARTINEZ Jenil 858-292-1565 4	WEALTH CODE 4	722 • PORTER Debble 760-744-1916 2 726 • BRISCOE Helma 760-752-8630 9	LARRABEE PL 92123 SAN DIEGO	★ 0 BUS 10 RES 0 NEW LAS BRISAS DR 92027	8557 o SZATHMARY Susan 858-759-2594 1 8576 o DAWLEY Tomisu F 858-759-8866 1 8616 LANISCHE RICHART K 858-759-8866
8490 JENKINS C 858-277-7909 +6 X AFTON RD	X E VISTA WAY 1133 • BANKS Charles 00 0	730 • GENERALES Stefan OO 3 734 • DECKER Russel OO 2 738 • SANTUCCI Midhael OO 2 742 • TÜÜCK Diam OO 1	WEALTH CODE 4	ESCONDIDO	8622 BARTOW G W Jr 858-756-1965 4 BARTOW Gordon W 858-756-2888 4
8501 HENNESSY Brianna 858-715-1757 +6 8505 XXXX OO 8506 DEERING Tiffary 858-492-1325 4	1144 • YEIDE Joy 00 4 1148 XXXX 00	★ 0 BUS 17 RES 0 NEW	2467 XXXX OO 2468 • BUXBAUM Melvin E 858-277-2056	WEALTH CODE 3	DELEON Alberto 858-756-2721 1 6658 • DUNN Skeets 858-756-2236 4 6673 • HILLGREN Gregory CO 4
8509 BRANDENBERG 858-715-1615 4 Melissa 8512 LITZINGER Chris 858-292-5257 +6	1160 • SPADA Athena 00 +6 1161 • CALVERT Daniel 00 1	LARKSPUR LN 92008 CARLSBAD	2479 • MCCARTHY Dan 858-277-9716 2482 • BYERS Carol 858-514-8353 1 2494 XXXX OO	440 • AGUAYO Jose 760-735-5139 4 442 XXXX OO 444 • SCHRIJN B J 760-489-1540	SAAVEDRA Marks 858-759-9751 4 6676 • JUNGE John P 858-756-1345
8523 PAJAK Mary Jane 858-277-7383 4 8528 TATUM T S 858-496-0692 4 8529 FLEWELLING David 858-309-8328 4	1166 • DAMIAN Maria CO +6	WEALTH CODE 5	X LARRABEE AVE	446 •VANSICKLE John OO 8 448 •LEE Robert OO 4 449 •WINKLEPLECK OO 8	6776 • VOELZ Joan 858-756-2680 4 6706 • LUBENOW Terry OC 0 6739 • LUSTIG Michael OC 4 6748 • CLARK Cralg 858-756-2348 0
8531 XXXX OO 8533 XXXX OO 8534 LUSK Kendrey B 858-268-1093 3	1168 KIRK John 760-724-9085 1173 • TENUTA Domenico CO 4 1180 COLLINS Tamara 760-758-1324	X ADAMS ST 1125 HOOK John G 780-729-4508	LARRY LN 92025	450 • DELGADILLO Jose OO 8 451 • WALLACE Carolyn 760-745-1530 0	CLARK Craig 858-756-4000 0 CLARK lan 858-756-2348 0
8535 DUNN Josh 858-571-7910 + 6 8536 VOLOBUYEV Serbiy 858-277-8326 + 6 8539 CARTER Tim 858-715-0343 4	■ PARKS Christopher CO 3 1181 TENUTA Domenico 760-724-0254 1188 ■ WICKSTROM Lori 760-806-3853 0	1126 • CAVENEY Yvonne OO 0 1135 XXXX OO	ESCONDIDO	452	6773 SIMO Mark 858-756-8815 1 • VIELLIEU Amy CO 4 6871 • GRADINGER L 858-759-9518 8
8550 BROWN Kizzy 858-496-0783 2 8567 MARTINEZ Liss 858-974-1552 4 8574 MARSHALL Michael 858-560-4046 + 6	★ 0 BUS 15 RES 3 NEW LARKIN PL 92123	1136 • MILLER John OO 0 1145 PETERSEN Bobby 780-434-6684 Lee 1146 TORRENCE John 780-730-9976 +6	WEALTH CODE 5 1 BOURDEAU April 760-737-3592 +6	454 ●KING Steven OO 0 455 XXXX OO 456 ●LICHLYTER Gideon OO 8	8896 ● NEICHIN Barry 00 0 X ZUMAQUE ST
8575 XXXX 00 8580 HUDSON Erica 858-292-1714 + 6 8581 JONES Robert Emily 858-300-5918 + 6	SAN DIEGO	1155 • MORSE Carol OO 9 1156 • DOMPE Joyce 760-730-3936 8 • DOMPE Lee 760-730-3936 8	2 XXXX OO 3 XXXX OO 4 DION Daniel 760-743-0259 4	X SOLEDAD PL 458 • MORLEY Stephen C 760-743-4630	6924 ENGEL Herbart 858-756-9698 6977 • GURTIN BII 858-759-3337 4 7018 COBRDA Carol C 858-756-8853 + 6
8597 XXXX UU 8592 PEACOK Eric 858-715-8367 +6 8593 GALETTA Anni 858-585-7983 +6	WEALTH CODE 6	1166 • MAST Dean 760-434-9903 0 1176 • HORTON James OO +6	5 PEET Melvin H 760-745-1618 7 XXXX OO 8 NOBLE William 760-839-9194 3	460 ● BAUTISTA Salvador OO 4 461 XXXX OO 462 ● PLUZDRAK Walter F 760-747-6986	7035 ALLISON Roesser 858-756-0621 7143 • HALLSTROM Charles OO 1
8615 FRANCOS Stanley 858-874-643 4 8650 RODRIGUEZ G 858-874-6939 + 6 RODRIGUEZ Junko 858-874-6939 + 6	X WINEN WAY 2601 • SILCOX John 00 0	1186 ● BYRNE Richard 780-729-0889 7 1196 COATS Donald G 780-729-5119 ★ 0 BUS 13 RES 2 NEW	9 XXXX OO 11 KRAUSE Robert 760-747-4203 +6 12 LOWRY Gary 760-735-5858 +6 13 RODRIGUEZ Max J 760-489-1954 +6	463 • KING Steven OO 0 464 • MARTINEZ Humberto 760-480-1922 4 465 • YOKOMIZO Jim OO 0	★ 0 BUS 35 RES 1 NEW + LAS COLINAS DR (06)
8651 PERALES Jim 858-292-7746 3 8667 HENDRICKS Karen 858-277-5308 4 8671 ALVAREZ Jason 858-503-1498 4	2609 • KAMRATH Allan 00 0 2617 • JOHNSON Randail 00 0 2618 • RICHARDSON John 00 0	LARKSPUR LN 92028	13 RODRIGUEŽ Max J 760-489-1954 +6 X CREST DR	X AMANECER PL	92029 ESCONDIDO 605 THOMAS Johnny 760-747-4133 +6
8678 BRESLIN Brian 858-277-4534 +6 X MURRAY RIDGE RD	2625 DARLING Frank R 858-279-6899 2630 BERLIN Jack M 858-278-8228 BERLIN P M 858-278-8228	FALLBROOK WEALTH CODE 6	★ 0 BUS 11 RES 4 NEW LARRY ST 92064	467 • TURNER Mike OO 1 469 • KELLER John OO 8 470 • HUNTLEY Timothy OO 0	613 MEJICA Jon 750-745-7530 +6 614 VINTAYEN Lourdes 750-738-C494 +6
8701 • WORSHAM Karen 619-327-1384 1 8703 XXXX OO 8706 XXXX OO	2633 • GARRISON 858-292-4375 4 Redemcion 2640 • LARCEVAL Robert 00 0	V DODDVIN	POWAY	472 BLACK Richard 760-839-6739 3 • SCOTT Jeffrey OO 0 474 XXXX OO	★ 0 BUS 3 RES 3 NEW LAS CONICAS 92129
8707 SCOTT Brooke D 858-268-4574 3 8721 PAYNE Diane 858-560-5014 3	2649 • CHIU Yu Ying 858-715-1328 4	3725 • COPPOCK Donald OO 4 * COPPOCK JUDY 760-728-6672 4	WEALTH CODE 8	476 ●BAYLOR Allen 00 9 X E VALLEY PKY	SAN DIEGO
8722 XXXX OO 8723 ALARCON Fernando 885-855-2352 4 8728 HANEL Danielle 888-288-4792 + 6 8729 GREEN Miwa 858-292-8816 4	2656 • KELDERHOÜSE OO 0 Roger 2657 • GEHA Nadim 858-669-4174 2	★ 1 BUS 2 RES 1 NEW	15107 • PAKER Kenneth OO O	★ 0 BUS 29 RES 0 NEW LAS BRISAS WAY 92007	WEALTH CODE 8
8737 FISHER Eric 858-565-2830 4 8744 XXXX 00 8752 XXXX 00	2664 • CONDRA Josephine CO 4 2665 • PERU John W 858-665-0915 2672 • HARTMAN Gerald CO 0 2680 • LUCERO Gary CO 8	LARKWOOD CT (00) 92028 FALLBROOK	15119 • DUNBAR Howard G 858-679-9133 15123 • GARROW William OO 4	CARDIFF BY THE SEA	9944 • CHAVEZ Carlos OO 3 9945 • MULOCK Mark 858-538-4487 4 9950 • HERBERT Melody OO 2 9951 • JAMSHIDI Jahan OO 9
8753 COFIELD Ivan 858-565-6267 4 8761 XXXX OO 0	2880 • LUCERO Gary CO 8 2683 • WARDEN Sleven CO 8 2693 • LOVE Affed CO 8	WEALTH CODE 7	15127 • CORD Daniel T 858-748-6967 • CORD Yana 858-486-1348 15131 • PALACIOS Luder OO 4	WEALTH CODE 7	# 0 BUS 5 RES 0 NEW
8768 NEWMAN Zachary 858-715-1707 4 X GREYLING DR	X DOLLY PL	X CEDAR VALE WAY	15132 • DUFVA Mark OO 9 FONG Raynard 858-668-3060 + 6 15135 • ELLIS Steve 858-748-7889 8	X PLAYA RIVERA DR 909 ●COWDRICK Joseph OO 8 919 BARZIN Azar 760-632-6301 4	LAS CRUCES AVE 92078 SAN MARCOS
8805 • MAYOL Joe 00 1 X CABRILLO MESA DR	2712 JACKSON Howard E 858-278-9748 2723 • FLORES Adam 858-874-0655 2 2724 • WEDEMEYER OO 0	3110 • MEDOFF M OO 4 3122 • GEREGHTY William 760-451-2940 2 3133 • DEGROFF Pamela 780-731-9796 2		929 • SALZHANDLER 760-944-8027 8	
0 BUS 103 RES 23 NEW	2735 • KINNEY James R 858-292-5917 0 2747 • PALMER Jack OO 8 2748 • KOON Parid	3133 ODEGROFF Pamela 769-731-9796 2 3134 *K W 769-731-929 0 INTERNATIONAL CO *KIMMEL R O 769-731-9229 0 ASSOCIATES INC	15143 *CHEMICAL 858-748-6329 0 PROFESSIONAL INC *CHEMICAL 858-748-0021 0 PROFESSIONAL INC	X PARIVA DR	X LA SIERRA DR 3901 • SANCHEZ Gabriel 760-599-4498 3 3902 • GATICA Armando CO 2
LARKDALE CT (05) 92123 SAN DIEGO	2759 XXXX 00 2760 NEFF Joseph 858-694-0310 2	ASSOCIATES INC KIMMEL Robert 0 760-723-9896 2 3146 • TORTORICI Victor CO 4 3158 ROSE Jeffrey 760-723-0629 4	DAY Daniel CO 9	★ 0 BUS 4 RES 0 NEW LAS CANAS CT 92075	3902 • GATICA Armando CO 2 3906 CHAVEZ Artenio 760-734-6586 4 • MELCHOR Francisco CO 4 3907 XXXX OO
3104 XXXX 00 3110 XXXX 00	2776 SLOBEN Marvin 858-277-5063 • SLOBEN Marvin 619-239-2828	3161 XXXX CO 3170 ●BARLOW Edwin CO 4	15148 • DEBLOIS Ellen OO 4 15151 • OU Roxana OO 4	SOLANA BEACH	3907 XXXX
3111 ANDRADE Johanna 858-712-1332 +6 3116 XXXX OO 3117 KAHANA Daryl 858-505-9184 4	2785 XXXX 00 2788 • RAGGIO Matthew 00 8 X WALKER CT	CHURCH Margaret 760-728-4129 0	15152 • PARK David OO 0 15155 • BELGUM Terry 858-679-8332 4 15156 • KRULL-LIAN Alice OO 4	WEALTH CODE 9	3919 ● DOERING Stephen OO 0 3925 ● BALDERAS-PEREZ OO 3
3129 XXXX 00 3135 MUELLER Tamara 858-565-4028⊕ 4 3140 KENNEDY Francesca 858-300-7147 +6	2801 LAWRENCE Marilyn 858-277-9845 2802 BELLMAN Edna 858-277-5890 3	★ 2 BUS 11 RES 0 NEW LARMIER CIR 92131	15159 ◆MCMASTERS Tonga 00 0 ★ 2 BUS 22 RES 1 NEW	X JALAPA CT	Carlos 926 • AMADOR Eleuterio CO +6 3930 • DEALVAREZ Lucia CO +6 3931 • DANG Phat CO 0
3146 XXXX OO 3181 IRIZARRY Minerva 858-565-1431 4	2818 • NOLAN Randolph 858-569-9477	SAN DIEGO	LARSON LN 92028 FALLBROOK	184 ● CITARELLA Joe 858-793-1970 ★ 0 BUS 2 RES 0 NEW	3934 • WHITE Wm E 780-727-6041 0 3937 • GRACIANO Ruben M 780-727-3132
0 BUS 10 RES 2 NEW LARKFIELD CT (99)	VILLALOBOS Mary 00 0	WEALTH CODE 8	WEALTH CODE 6	LAS CASITAS DR 92004 BORREGO SPRINGS	X LONITA WAY 3943 VALE Julio 780-727-7477 4 3949 • TIEP Sem CO 0 3854 • WHARTON Louis 780-727-7820
92130 SAN DIEGO	2833 • THOMASON Ronald 00 0 2834 XXXX 00	11402 • LYCAN Paul 00 0 11405 HIGHTOWER Terri M 858-693-0321 7 • VANDERMAR 00 4	X S STAGE COACH LN	WEALTH CODE 1	3958 XXXX OO
WEALTH CODE 9	2842 • SILVA Dulcs 00 3 2849 • MARTINEZ David 00 0 2850 • WILLIAMSON Leslie 00 8 2858 • CHILDS Kenneth 00 0	Kenneth 11406	1541 • BARLOW Elaine 760-728-9208 9 1573 • OCHS Michael OO 8 1575 • FEYKA Rasha 760-728-8171 3	X RAMS HILL RD	3961 ◆SALAS Elisa CO ⊕+6 X S RANCHO SANTA FE
3204 • ZHOU Jiemin OO 0	2858 • CHILDS Kerneth 00 0 2866 • STINNER William 00 8	11411 XXXX CO 11414 • ELBAYADI Moudy CO +6 11417 • HANSEN Phillip 858-693-1781 O	• FEYKA Daniel 760-728-2643 3 1591 • GISSING Paul OO 4 1593 • MURRAY B 760-728-7834 1	1602 • WALTERS G David 760-767-4216 4 1604 • MCGUIRE Margaret 760-767-5015 +6	R

<u>Source</u>

Haines Company, Inc.

S CENTRE CITY PKY 2006

90			5		
CENTRE CITY PKWY	SAN DIEGO NORTH	THE HAINES	DIRECTORY	2006	
* VENUS 8 MARS	COOPER Peter M 760-751-0249 0 28490 • MUSSATTI David OO 8 28401 • DAMATZ Personalis 780 740 2323 4	32106 RICHARDS Swanson 760-782-1919 4	157 XXXX	24211 XXXX 00 0 24212 •MORSE Joseph 00 4 24216 •SUMMERLOTT Lee 00 4 24217 •HOOGES Robert 00 4 24220 •PEPIN Methew 00 7	10626 *ELKINS Bert 780-749-1047 10635 *SIDLAUSKAS Peter 00 0 10650 *REARCH Paul 00 9 10676 DEGROOT Lee 780-749-2054 **D BUS 19 RES 7 NEW
1855 **MAJOR MARKET INC 769-741-7827 3 **MAJOR MKT INC ST 769-741-7827 NO 3-ESCONDO 1855 **LEAD DITE INC 769-747-7827	CERAMIC LN 92028	32123 BANTZ Devid A 760-782-3771 3 32130 e-HLE Lloyd OO 32137 MURPHY Imma Lee 760-782-3283 9 32145 e-ZENT Gary 760-782-0837 4 32158 e-FISHKIN Gerald 760-782-0338 3 -FISHKIN Kathy 760-782-0336 3	211	24223 • JIMENEZ Jose OO 8 24224 • ABARCA Raul OO # 4 24228 • GULLI Lucille OO 2 24229 • ROPER G A 760-789-4354 24234 • STODDART Richard OO 0 24235 • GALE Michael OO 9	CESPED DR 92124 SAN DIEGO
M DMD *CINGULAR 769-737-3400 3 WIRELESS PCS STORE *CUPS 'N CONES 769-737-9475	X W DOUGHERTY ST	★ 0 BUS 12 RES 1 NEW CERRO AVE 92056 OCEANSIDE	● SCHULTZ Michael OO ● 1 X PLACERITA ST 228 ● MEIER Andy & 780-753-0576 229 ● NACHBAR Ronald OO +6	24240 • KELLEY Kevin 760-789-4051 4 24241 • CARROLL charles 00 - 9422 +6 24246 • STALINAKER Greg 760-788-9423 +6 STALINAKER Greg 760-788-9423 +6 24247 • FREEDLEY William 00 2 24252 • FICK Terrence 00 1	WEALTH CODE 7 11456 • LETH Gay/in 00 2 11464 • PIETRSON Shalla 00 3 11472 • NEIS William 0 8 11448 • OLUPINEVILLES 858-776-9211
* DENTAL CARE OF 769-737-8100 S ESCONDIDO * EVER AFTER 769-737-8100 T MARTINEZ IRMINA B 769-737-8100 T DMD * NORTH CO INLAND 769-737-8100 T DENTAL CARE	728 • NELSON Joy 00 4	WEALTH CODE 5.9 X CIELO AVE	235 CHIWAH C 760-943-9313 2 ★INFINITE WINDS CTR 760-435-6595 9 CORALLO PHD LOPEZ Affonso 760-632-4911 ±6 CSCRIO Marfinez 760-479-1759 4	24253 •WADE Thomas	11488 • PALOMAS Fernands 00 8 11498 • PISCHER Dewey 00 4 X PAVO REAL DR 11506 • REYNOLDS Jason 0 3 11514 • MILLER Soots 88-571-6500 8
* PAC TACO SHOP 769-735-9443 * PICK UP STIX 768-480-0229 1885 * ESCONDO GOLF SHOP * HEAVEN ON EARTH 769-233-4000 GIFTS & BOOKS	760 AMIGANO Deser DO 0	3807	RAMOS Yesenia 760-635-3448 +6 • SEGRE Fernando OO 4 236 • CREMIN Richsed OO 2 241 BAXTER D A 760-438-4876 WARE G N 760-438-4876 246 • WASLENNIKOV Joor 760-479-1866 2	CERROS REDONDOS 92067 RANCHO SANTA FE	11550 • WALKER Lynn 0 0 3 11538 • SAMPAS Justin 0 0 +6 11538 • SAMPAS Justin 0 0 4 11546 • CYRAN Jeffrey 0 0 3 11554 • REDDELL Robert 0 0 4 11562 • MERRILL Jeanne 0 0 4 11578 • TRANFAGLIA Frank 0 0 4
*TRADER JOE'S 768-233-4020 1895 *BILL&TRI GRCA 760-747-9110 2 PRONTL CLFRNI A *KONCZAL NORMA 760-743-4560 9 PRUDENTIAL RLTR	* 0 BUS 12 RES 0 NEW	X LA TIERA DR 3627 • HANSON William A 760-945-9716 0 3629 • HANSON Jess OO 8 3631 • FRATE Donald 760-930-8912 0	247	WEALTH CODE 9 P O BOXES ONLY NO DELIVERY BY ADDRESS	11589 SXXXX 00 0 11594 BROWNRIDGE 858-277-2154 4 Aurola
CALIFORNIA REALTY * SMIAR SHARON 760-839-8229 \$ 2329 * WOODY'S SPORTS 760-735-8589 \$	WEALTH CODE 4 2 130 XXXX OO 131 GARCIA Lindsey 780-738-1284 4 • SHEPHARD Robert OO 4	3633 • KINANE RO 760-758-1018 3635 • MILLER Richard K 760-631-7047 3637 • ORCCKER William OO 8 3639 • FOSTER Burl OO 4 3640 • OTTENBERG Thomas OO 9 3641 XXXX OO	RYCROFT Kathryn 760-753-6334 4 265 ● ELLIS Robert 760-634-9744 4 270 ● RUIZ Caroline OO ⊕+6 271 ● SPIESS Joachim OO 9 X CHARRO ST	3123 MALIN Randall 858-759-4284 4 3128 MCDONALD Bridget 858-756-6155 4 3144 LENNARTZ William 858-755-9548 • RTICHIE R D 858-756-6909 3160 • TONER Stephen OO 0	BORREGO SPRINGS WEALTH CODE 1
LEARNING CT ESCONDO 2427 **ESCONDO BRIDGE 760-747-6092 (CENTER 2439 **SD 1ST FINDING 760-504-0230 +#	132	3642 • HAGE William OO 4 3643 • COSTA Richard OO 2 3644 XXXXX OO X AZURE LADO DR 3646 • CI FARY Keyln OO 11	282 • ROLLO Randall OO 0 304 • FALLER Timothy OO +6 309 • DAVIS John OO 0 310 • MELDAHL Keith 760-832-5140 4 315 • KWOA 750-942-2962 • KWOTT 760-942-0388	3207	X BORREGO AIR RANCH R 4211 • CAMPBELL Thomas 00 2 4253 • STEINFUCK Wade 760-767-3252
2443 * CANDY HAIR	144 XXXX OO 145 e KOCH Jeyce OO 0 150 e SHARP Carol A 760-743-6899 152 e BOYER Benjamin O +6 154 e OPER-GEPLL M A 760-741-5586	3647 ● KREBS Ed 760-941-5990 0 3648 ★DEVLIN AL 760-940-2784 0 ● DEVLIN Albert OO 4 3649 ● RAMOS Magdaleno OO 4 3650 ● BENNER Scott OO 4 3651 ● KARCH Pater OO +6	X WILLOWSPRING DR S 316 •LOOS Richard 00 0 325 •ASAMOTO Brian 00 0 331 •STANK Boris 00 3 333 •HALL David 00 4	3247	★ 0 BUS 2 RES 0 NEW CESSNA ST 92117 SAN DIEGO
*DALY BROOK 760-7932 INSURANCE AGENCY 2449 *CALVARY CHAPEL HIDDEN VALLEY 2525 MAURER Ben P 760-745-8520	162 • VAUGHAN Robert 00 4 170 • BOND Saan 00 4 172 • LUEDEKE George 00 1 174 • ROMAN Michael 00 4 176 • GARCIA Sabino 00 2	3852	337 XXXX OO 344 • PECK Joy 760-436-5683 0 347 • AGUIRRE Jose OO 3 350 • CARTRIGHT Dallas OO 3 353 • GARDNER Jon 760-943-8536 9 256 • KENT Laslie 760-230-2034 4	★ 0 BUS 17 RES 0 NEW CERULEAN WAY (04) 92057 OCEANSIDE	WEALTH CODE 5.4 X CHICAGO ST 4205 ● YEARGIN A W 819-275-4258
2617 BISHOP Howard A 760-747-9228 2619 XXXX OO 2715 AGHSANI Arash 760-739-8875 + 6 • SAMANDARI Shahnaz OO 2733 COUTURE John 760-743-0772	181 • SIGSTAD Jettery OC 3 182 × XXXX OC OC 3 183 • JAMES Katherine OC 3 184 • DOUGLAS Wavne OC +6	3658	359 • KIRKMAN Edward C 760-635-0978 1 362 XXXX OO OO 383 • RIVES John OO 8 369 • CHOCKALINGAM 760-436-1520 3 Garapathy 374 • SAPONIUL & Chels OO 7	5152	4221 • RHEUBOTTOM Kyle 619-275-1458 2 4241 • VILLARGEL Ramön 0 0 4261 • PENN John W 619-278-7-7841 X DENVER ST 4221 • SCHULTZ Byan 0 0 3 4243 • WEISH SH Röen 0 00 9
2769 • SINSAY EM 760-432-8187 • 2843 • DAIGLE Emest OO (2851 * MCDANNALD PUMP 760-741-5555 SYSTEMS INC MCDANNALD R Bruce 760-741-6666 MCDANNALD R Bruce 760-741-5555	192 • SHAPIRO Michael 760-294-2922 3 193 • GUILMET Edward 760-432-8127 194 XXXXX	★ 2 BUS 32 RES 1 NEW CERRO BONITA 92069 SAN MARCOS	380 SCARAMOZZINO 760-753-8054 Emanuel 388 e-ItelNEN Peter 760-438-7294 0 402 e-ARMAS E-win OO 3 408 e-EATON Jeff 760-944-9143 +6 414 **RANCH AND COVE 765-944-2330 3	5165 • SILLS Hubert 760-967-9391 4 5168 XXXX OO 5172 • NAVARRE Roderic OO +6 5173 • BRAUN Arthur OO 5176 • LOPEZ Guedeluna OO	4351 LORENZ Allyson 519-276-0262 4 X MOONEY ST ★ 0 BUS 7 RES 0 NEW
28/5 CATALINE Geo P 760-480-8108 4 68 BUS 12 RES 4 NEW S CENTRE CITY PKWY 92029 ESCONDIDO	204 • CARRETA ROgelio OO 0 210 • GOERES Dennis OO 0 212 • SMITH Michael OO 0 220 • MCNUTT Babara OO 2 *NEW VISION 768-745-1721 0 VENDING	WEALTH CODE 4 722 NOVET Jean R 760-746-1557 727 • GCMEZ Angel Jr 760-745-2313 732 • RADTKE Gary Lee 760-743-6910	MAGAZINE ★RED ROCKET 766-753-9303 3 STUDIO ● STEFANKO Collette 760-290-1272 3 420 ● JEKKALS Brian 760-943-0209 4 ● JEKKALS Brian 760-943-1015 4	5180 LOPEZ Bertina 760-439-0836 4 ■ MACEDA Andres OO 4 SALAZARLOPEZ Juan 760-722-7825 4 5181 ■ LABAGNOY Euseblo OO +6 5184 ■ MARCY'L Maria 760-439-0685	CETUS RD 92126 SAN DIEGO WEALTH CODE 5
WEALTH CODE 6 3018 XXXX 00 3021 9 OIEN Palmer H 760-294-3969 4	222 • GARCIA John 760-294-2984 0 230 XXXX OO 2312 • HAMERDINGER OO 3 Dabra 240 • JARMILLO Adrian 760-383-0721 4 MARTINEZ L 760-233-4050 +6	745 ● PARKS Margle 760-480-1751 7 746 ● KAISER Cheryl 760-748-3565 0 ★ 0 BUS 5 RES 0 NEW CERRO DE ORO (99)	426 ◆SCARAMOZZINO OO 4 James 432 ◆DOOYEMA Darnel 760-944-6122 ◆DOOYEMA Darnel 760-944-1989 438 MODRE Joshua Paul 760-733-1367 0 ★TIGERTAIL FOODS 760-634-1183 4	5185 • FERSENFELD Curlis OO 3 5188 • GILLINGHAM-KAU OO 4 Todd 5189 • WHIEELER Dennis OO 5192 • WALTERS John A 760-722-5514 4 5193 • JENKINS Michaele OO	X SPICA DR 8607 • KAUFMAN Dennis 858-693-1860 8613 • ROCHA Federico 00 8
J044 • KROEKER Jack 760-743-1765 3067 XXXX 00 NEW CENTURION PL 92026	242 • GARCIA Juana 760-339-1852 4 244 • GUERRERO Cecilia 760-294-6885 +6 250 • GILMOUR Jacqueline OO 9 252 • MIKOLOV Hristo OO +6 46 • RAMIREZ Defina OO 1	92084 VISTA 1556 • HUGHES Laurel 760-630-4177 9 X ARROW WOOD LN	LLC X JERRILYNN PL 444 • KLIKAS Peter 760-753-3906 • KLIKAS Peter 760-438-3957 450 • DAMON Horses B 760-438-3894	\$197 ■\$MITH Jeffrey 00 4 ★ 0 BUS 23 RES 3 NEW CERVEZA BAJA DR 92026 ESCONDIDO	X VELA DR 8619 #PEDERSEN Mchael 00 4 8625 * KORNSTEN Novaer 00 9 8630 * LALLAM-STEVEN 858-647-5942 1 18886 8631 * HOLTGRAVER 00 0
ESCONDIDO WEALTH CODE 3	★ 1 BUS 47 RES 6 NEW CEREUS CT 92011 CARLSBAD	CERRO LARGO DR 92075 SOLANA BEACH	456	WEALTH CODE 6 X MOUNTAIN MEADOW	Charles 8637 • CHAVEZ Sylvia 00 +6 8638 • MARVIN Michael 00 4 8643 • MERIRARA Tonelle 00 4 8646 • RIPLEY Larry 858-658-4598
Name	1729 • OKEEFE Timothy OO 8 1730 • NELSON June OO 0	WEALTH CODE 8 X PUNTA BAJA DR 1021 PETRE Thos 858-755-3948	527 • HEATHERLY William OO 8 528 • MAGARO Sandy OO 4 536 • MARGARO Lorraine 760-438-2993 543 • LOUIS William OO 9 544 • ROSIN Linda OO 0 551 • ROLLINEY Devid	RD 10222	8854 • PATTERSON Expers 00 0 8855 • GILLAM Damiel 00 8 8861 • BLUE Robert 00 8 8862 • WHITE Robt E 88-695-9102 8867 • SELL Linden 00 0 8873 • CARPENTER Kim 00 9
926 e SISK Robert OO 2 927 e LESO B 760-746-8884 • LESO B 760-233-2053 934 • COLON Artenio OO DAGOBERTO Colon 760-746-9572 Artenio 935 • GREPE Chris 760-233-8980	1733 • SAUER Dean 760-433-8457e 3 • SAUER Dean 760-603-9639e 3 1734 • BARRINGER Jerry 00 1 1736 • TERRY-LLOYD Simon 00 +6	1027 LAWSON Charles 858-792-0957 X LA BARRANCA DR 1039 CARLSON IIm 858-755-0211 CARLSON MB 858-481-5379 SMOOT S 859-481-5379	552 • PATYNA Shem 760-632-1373 4 593 • KOUTROUBIS Jill 760-436-8126 560 • GASPERONI NICole 760-943-9162 2 X APPLERIDGE DR 601 • REINHARDT Fred R 760-753-0265	10291 SCHIAVONI Gina 780-749-2041 4 10328 PRINS Rorald 780-749-2480 X CROOKED OAK LN 10380 • MULLER Frank Lit 780-751-8573 1 X CERVEZA DR	8674 ◆PEREZ Jalme 00 8 8679 XXXX 00 8682 ◆ESCAMILLA Jalme 888-865-0321 0 8680 ◆SACHEL Fabrod 00 0 8686 ◆CHACON Jose 00 0 8690 ◆SACHEL Fabrod 00 2
943 •CLAXTON Daniel J 760-432-8891 k 0 BUS 11 RES 0 NEW CENTURY WAY 92026	**PIERCE REAL 760-438-4488 0 ESTATE PIERCE Steven A 760-438-2146 0 1738 • RENNA Dean OO 3 1739 • BEROH Stephen M 760-431-5338 9 1740 • AUALA Danny OO 0	1051 • SUNNEN John W 858-481-6877 1103 • MILLER Johnes OO 8 1109 • WILHELM Robert OO 4 1115 FILLER John R 858-481-2979 1121 • WILLEY Richard OO 3 1129 • WALCFARLANE Ivor OO 0	● REINHARDT Nathalee 780-753-1894 606 ● PETROVSKI Marjan OO 0 609 ● OAKES William ★ PAC COAST FLYERS 780-496-1200 4 ★ TB MEMORY 780-435-1333 4	★ 0 BUS 7 RES 0 NEW CERVEZA CT 92026 ESCONDIDO	8705 ◆GANNOD Celear 0 0 0 0 0 0 0 0 0 0 0 0 0 0 0 0 0 0 0
ESCONDIDO WEALTH CODE 6 X CHARLOTTA WAY	1742	1135 • MONG Seymour 00 8 1141 • SCHERLER Kurt 00 4 X CERRO VERDE DR 1153 XXXX 00 1159 • BEARD Stan 888-785-3781 7	● WALTER Norma	WEALTH CODE 6 X CERVEZA DR 28421 ● ADAMS Lynn 00 +6	X WESTONHILL DR ★ 0 BUS 29 RES 2 NEW CHABAD WAY (04)
1820 • UPPAL Sukhmeet OO 9 1828 XXXX OO 9 1832 XXXX OO 0 1840 • KOPF Joseph 760-489-2967 1 1848 • ATTAR Amer OO 0	1747 • FINN Gregory 00 +6 1749 • RHEE Jasung 760-438-4138 X COLUMBINE DR	■ BEARD Stan	541 SILBERTSON Bradley 760-436-9247 X OAKBRANCH DR ★ 6 BUS 109 RES 7 NEW	28421 SARRON Teresa 760-761-4381 + 6 9FONSECA Medor OO + 6 28452 SWOORE Kenneth OO 2 28475 SELLIOTT Faye 780-749-8386 7 28490 STRASK Ronald 780-761-2884e 9 28493 SOUBION Jorge OO 0	92064 POWAY` WEALTH CODE 9
X GILMORE PL 1856 • MITCHELL William 00 760-747-7596 0 • NORTH Sundes 760-747-7596 0 • TRUJILLO Rick 00 9 4	CEREUS ST 92024	WEALTH CODE 8 19903 PETITMERMET R 760-510-1639 PETITMERMET ROM 760-744-0640	CERRO VERDE DR 92075 SOLANA BEACH WEALTH CODE 8	22499 • \$104FER Darren 00 4 ★ 0 BUS 8 RES 3 NEW CERVEZA DR 92026 ESCONDIDO	X OLD ESPOLA RD 16934 ★ 18984 ST PRINS
1876 • ANDERSON Mark J 760-748-6891 1 1882 • STANFORD Thos H 760-741-7783• 7 SHINLY PL 1896 • FIKSE Alfred Michael 760-738-1245 2 1902 • JAUREGUI Victor 00 0	X HERMES AVE 208 BRYSK Alison 780-943-1312 2 • FREEMAN Mark 780-943-1312 2	19948 • WIRTH Steven CO 0 19978 • GARMAN David CO 0 ★ 0 BUS 4 RES 0 NEW CERRO ST 92024	1001 YAROS Kenneth Dds 858-792-0689 1013 • DEBOUCAUD Michele 858-755-9795 3 1019 • NAUMANN James O O 0 1025 • KELLEY Jack 858-481-6533 4 1031 • TAYMAN Steven P Dr 858-755-5016 4 1037 • KRIESEL Johann 858-259-9007 4	WEALTH CODE 6 10240 • AVALOS Victorino OD 3 HERBERA Laura 760-751-2592 + 6	CHABLIS CT (02) 92029 ESCONDIDO
X GRAHAM PL 1918 • FIKSE Cindey(ou 00 1 1928 • ASCHERL Thomas 00 8 1932 • KREGER Gary 00 00 1938 • TROSTEL Todd 760-741-7918	212 • GORTEN David CO 4 222 • ELDON John 760-942-9406 227 MURPHY Kevin 760-230-2461 4 234 XXXX CO 237 XXXX CO 240 • ASPELL Lou 760-944-5784	ENCINITAS WEALTH CODE 7.5	1043 ZIMDARS Ed E 858-481-0614 1049 ■ ROGERS G 858-792-8249 1055 XXXX OO 1061 ■ KELLER George OO 8 ★KELLER GEORGE R 858-523-1136 +6	10266 9-10/MRD Paul V 750-749-7492 10296 9-YOUNGDALE K 760-749-8220 1 10330 XXXX OO 10360 XXXX OO X CERVEZA CT	WEALTH CODE 2 2121 ** PULSE STAGING 769-739-0300 +6
X LINSAY PL O BUS 17 RES 0 NEW CEPIN DR 92082	248 A ⊕ BULAT William OO 1 LYONS Holly 760-635-0049 + 6 X HYGEIA AVE ★ 0 BUS 10 RES 1 NEW	X ENCINITAS BLVD 102 FATCHETT TIM 780-438-0539 108 • KNIGHT Lavy 114 • BASSIR Iral 20 XXXX 00 126 • BARABAS Orsika 00 2	1067 ● HANSON Katherine 858-350-0910 4 X CERRO LARGO DR ★ 1 BUS 11 RES 1 NEW	X CAVALIER CT 10448 • DIAL Dennis 00 +6 X YUCCA TRL	** COLORED INK 76-741-1010 4 ** COLORED INK 76-231-0171 4 ** CROWN WEST INC 76-741-2055 4 ** D E ANDERSEN 10-741-5864 4 CONSTRUCTION **ISLANDER POOLS 760-871-7846 4
VALLEY CENTER WEALTH CODE 7	CERRADA DEL COYOTE 92086 WARNER SPRINGS	X OLMEDA ST 127 • COLANGELI Filippo 00 4 132 • ARVIZU Miguel 00 0 138 • COOK James 00 4	CERRO VISTA WAY 92065 RAMONA WEALTH CODE 7	X CERVEZA BAJA DR 10530 ◆ORTA Reyna OO +6 SERRANO J 760-749-7355 +6 10541 ◆CRABB Marilyn OO 8 10549 DRISCOLL Joseph 760-749-7766 1	★ MARKY SPARKY INC 760-737-7380 4 ★ OUTDOOR MEDIA 760-741-7383 4 GROUP ★ OUTDOOR MEDIA 760-871-2121 4
X BETSWORTH RD 8331 FLORA Laurence 780-749-7098 8438 • RAMIREZ Rafael 780-751-0630 + 6 8453 • LENOS John 00 0	WEALTH CODE 3 32101 WALCHEF Luben S 780-782-9207 Md	139	24201 • POLSINELLI Slephen OO 4 24202 XXXX OO 24205 • BOONE Edward OO 0 24206 • SYVERSON Christa OO 8	JACKSON Greg 760-749-9484 +6 10551 WILCOX Ralph 760-749-7508 10605 • CRUZ Cirlio 9+6 10611 • KILGORE Daniel 760-749-7655 +6	GROUP *QUALITY SEALANTS 760-738-1143 4 *RDR MACHINE INC 760-489-7889 4 *SOLAN 760-754-1531 4 ARCHITECTURAL STONE

2222 S. Escondido Blvd 2222 S. Escondido Blvd Escondido, CA 92025

Inquiry Number: 5442079.3

October 02, 2018

Certified Sanborn® Map Report



6 Armstrong Road, 4th floor Shelton, CT 06484 Toll Free: 800.352.0050 www.edrnet.com

Certified Sanborn® Map Report

10/02/18

Site Name: Client Name:

2222 S. Escondido Blvd Hillmann Environmental Co.
2222 S. Escondido Blvd 1745 W Orangewood Avenue
Escondido, CA 92025 Orange, CA 92868-0000
EDR Inquiry # 5442079.3 Contact: Kristine Savona



The Sanborn Library has been searched by EDR and maps covering the target property location as provided by Hillmann Environmental Co. were identified for the years listed below. The Sanborn Library is the largest, most complete collection of fire insurance maps. The collection includes maps from Sanborn, Bromley, Perris & Browne, Hopkins, Barlow, and others. Only Environmental Data Resources Inc. (EDR) is authorized to grant rights for commercial reproduction of maps by the Sanborn Library LLC, the copyright holder for the collection. Results can be authenticated by visiting www.edrnet.com/sanborn.

The Sanborn Library is continually enhanced with newly identified map archives. This report accesses all maps in the collection as of the day this report was generated.

Certified Sanborn Results:

Certification # 75FA-4464-B56C

PO# NA

Project C3-7308

UNMAPPED PROPERTY

This report certifies that the complete holdings of the Sanborn Library, LLC collection have been searched based on client supplied target property information, and fire insurance maps covering the target property were not found.



Sanborn® Library search results

Certification #: 75FA-4464-B56C

The Sanborn Library includes more than 1.2 million fire insurance maps from Sanborn, Bromley, Perris & Browne, Hopkins, Barlow and others which track historical property usage in approximately 12,000 American cities and towns. Collections searched:

✓ Library of Congress

University Publications of America

▼ EDR Private Collection

The Sanborn Library LLC Since 1866™

Limited Permission To Make Copies

Hillmann Environmental Co. (the client) is permitted to make up to FIVE photocopies of this Sanborn Map transmittal and each fire insurance map accompanying this report solely for the limited use of its customer. No one other than the client is authorized to make copies. Upon request made directly to an EDR Account Executive, the client may be permitted to make a limited number of additional photocopies. This permission is conditioned upon compliance by the client, its customer and their agents with EDR's copyright policy; a copy of which is available upon request.

Disclaimer - Copyright and Trademark Notice

This Report contains certain information obtained from a variety of public and other sources reasonably available to Environmental Data Resources, Inc. It cannot be concluded from this Report that coverage information for the target and surrounding properties does not exist from other sources. NO WARRANTY EXPRESSED OR IMPLIED, IS MADE WHATSOEVER IN CONNECTION WITH THIS REPORT. ENVIRONMENTAL DATA RESOURCES, INC. SPECIFICALLY DISCLAIMS THE MAKING OF ANY SUCH WARRANTIES, INCLUDING WITHOUT LIMITATION, MERCHANTABILITY OR FITNESS FOR A PARTICULAR USE OR PURPOSE. ALL RISK IS ASSUMED BY THE USER. IN NO EVENT SHALL ENVIRONMENTAL DATA RESOURCES, INC. BE LIABLE TO ANYONE, WHETHER ARISING OUT OF ERRORS OR OMISSIONS, NEGLIGENCE, ACCIDENT OR ANY OTHER CAUSE, FOR ANY LOSS OF DAMAGE, INCLUDING, WITHOUT LIMITATION, SPECIAL, INCIDENTAL, CONSEQUENTIAL, OR EXEMPLARY DAMAGES. ANY LIABILITY ON THE PART OF ENVIRONMENTAL DATA RESOURCES, INC. IS STRICTLY LIMITED TO A REFUND OF THE AMOUNT PAID FOR THIS REPORT. Purchaser accepts this Report "AS IS". Any analyses, estimates, ratings, environmental risk levels or risk codes provided in this Report are provided for illustrative purposes only, and are not intended to provide, nor should they be interpreted as providing any facts regarding, or prediction or forecast of, any environmental risk for any property. Only a Phase I Environmental Site Assessment performed by an environmental professional can provide information regarding the environmental risk for any property. Additionally, the information provided in this Report is not to be construed as legal advice.

Copyright 2018 by Environmental Data Resources, Inc. All rights reserved. Reproduction in any media or format, in whole or in part, of any report or map of Environmental Data Resources, Inc., or its affiliates, is prohibited without prior written permission.

EDR and its logos (including Sanborn and Sanborn Map) are trademarks of Environmental Data Resources, Inc. or its affiliates. All other trademarks used herein are the property of their respective owners.

page 2

2222 S. Escondido Blvd 2222 S. Escondido Blvd Escondido, CA 92025

Inquiry Number: 5442079.4

October 02, 2018

EDR Historical Topo Map Report

with QuadMatch™



EDR Historical Topo Map Report

10/02/18

Site Name: Client Name:

2222 S. Escondido Blvd 2222 S. Escondido Blvd Escondido, CA 92025 EDR Inquiry # 5442079.4 Hillmann Environmental Co. 1745 W Orangewood Avenue Orange, CA 92868-0000 Contact: Kristine Savona



EDR Topographic Map Library has been searched by EDR and maps covering the target property location as provided by Hillmann Environmental Co. were identified for the years listed below. EDR's Historical Topo Map Report is designed to assist professionals in evaluating potential liability on a target property resulting from past activities. EDRs Historical Topo Map Report includes a search of a collection of public and private color historical topographic maps, dating back to the late 1800s.

Search Res	ults:	Coordinates:	
P.O.#	NA	Latitude:	33.095495 33° 5' 44" North
Project:	C3-7308	Longitude:	-117.070697 -117° 4' 15" West
•		UTM Zone:	Zone 11 North
		UTM X Meters:	493402.90
		UTM Y Meters:	3661875.83
		Elevation:	613.82' above sea level
Mans Provid	led:		

waps Provided:

2012 1893 1996 1975 1968 1949 1948 1947 1901

Disclaimer - Copyright and Trademark Notice

This Report contains certain information obtained from a variety of public and other sources reasonably available to Environmental Data Resources, Inc. It cannot be concluded from this Report that coverage information for the target and surrounding properties does not exist from other sources. NO WARRANTY EXPRESSED OR IMPLIED, IS MADE WHATSOEVER IN CONNECTION WITH THIS REPORT. ENVIRONMENTAL DATA RESOURCES, INC. SPECIFICALLY DISCLAIMS THE MAKING OF ANY SUCH WARRANTIES, INCLUDING WITHOUT LIMITATION, MERCHANTABILITY OR FITNESS FOR A PARTICULAR USE OR PURPOSE. ALL RISK IS ASSUMED BY THE USER. IN NO EVENT SHALL ENVIRONMENTAL DATA RESOURCES, INC. BE LIABLE TO ANYONE, WHETHER ARISING OUT OF ERRORS OR OMISSIONS, NEGLIGENCE, ACCIDENT OR ANY OTHER CAUSE, FOR ANY LOSS OF DAMAGE, INCLUDING, WITHOUT LIMITATION, SPECIAL, INCIDENTAL, CONSEQUENTIAL, OR EXEMPLARY DAMAGES. ANY LIABILITY ON THE PART OF ENVIRONMENTAL DATA RESOURCES, INC. IS STRICTLY LIMITED TO A REFUND OF THE AMOUNT PAID FOR THIS REPORT. Purchaser accepts this Report "AS IS". Any analyses, estimates, ratings, environmental risk levels or risk codes provided in this Report are provided for illustrative purposes only, and are not intended to provide, nor should they be interpreted as providing any facts regarding, or prediction or forecast of, any environmental risk for any property. Only a Phase I Environmental Site Assessment performed by an environmental professional can provide information regarding the environmental risk for any property. Additionally, the information provided in this Report is not to be construed as legal advice.

Copyright 2018 by Environmental Data Resources, Inc. All rights reserved. Reproduction in any media or format, in whole or in part, of any report or map of Environmental Data Resources, Inc., or its affiliates, is prohibited without prior written permission.

EDR and its logos (including Sanborn and Sanborn Map) are trademarks of Environmental Data Resources, Inc. or its affiliates. All other trademarks used herein are the property of their respective owners.

Topo Sheet Key

This EDR Topo Map Report is based upon the following USGS topographic map sheets.

2012 Source Sheets



Escondido 2012 7.5-minute, 24000

1996 Source Sheets



Escondido 1996 7.5-minute, 24000 Aerial Photo Revised 1996

1975 Source Sheets



Escondido 1975 7.5-minute, 24000 Aerial Photo Revised 1967

1968 Source Sheets



Escondido 1968 7.5-minute, 24000 Aerial Photo Revised 1967

Topo Sheet Key

This EDR Topo Map Report is based upon the following USGS topographic map sheets.

1949 Source Sheets




Escondido 1949 7.5-minute, 24000 Aerial Photo Revised 1947

1948 Source Sheets



Escondido 1948 7.5-minute, 24000 Aerial Photo Revised 1947

1947 Source Sheets



ESCONDIDO 1947 15-minute, 50000

1901 Source Sheets



Escondido 1901 15-minute, 62500

Topo Sheet Key

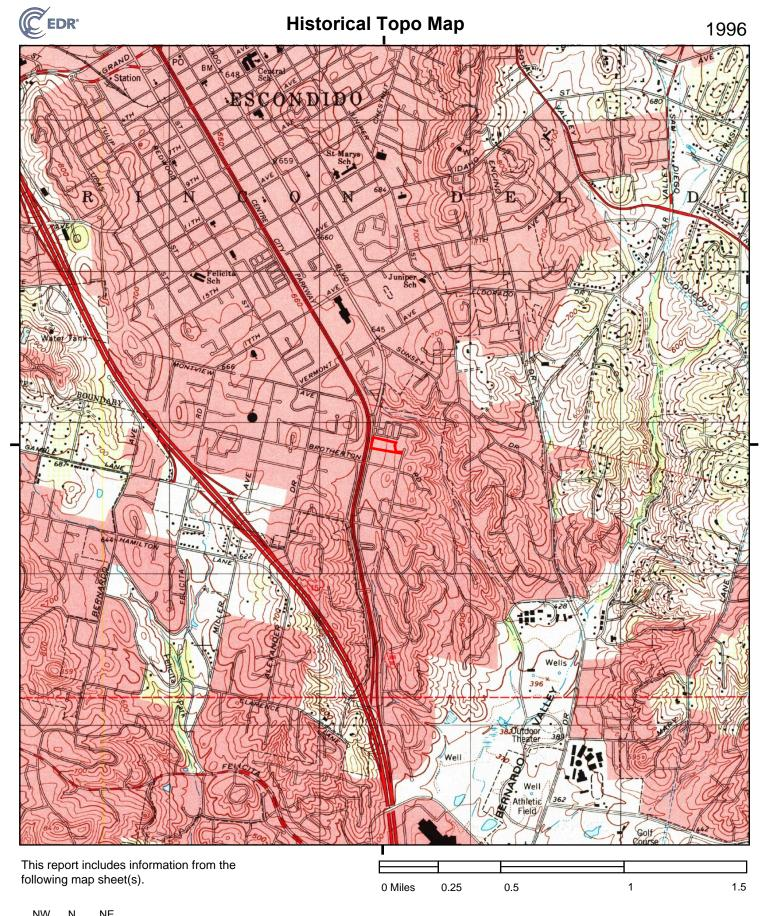
This EDR Topo Map Report is based upon the following USGS topographic map sheets.

1893 Source Sheets



Escondido 1893 15-minute, 62500

S



TP, Escondido, 1996, 7.5-minute

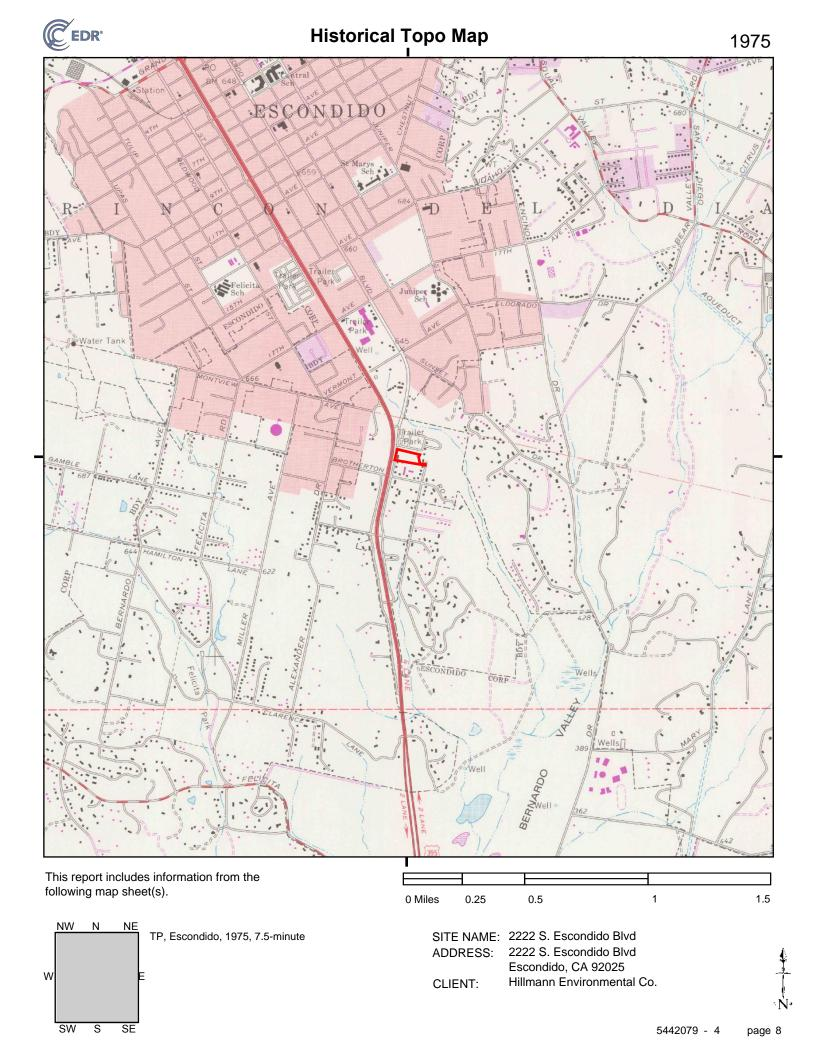
SITE NAME: 2222 S. Escondido Blvd ADDRESS: 2222 S. Escondido Blvd

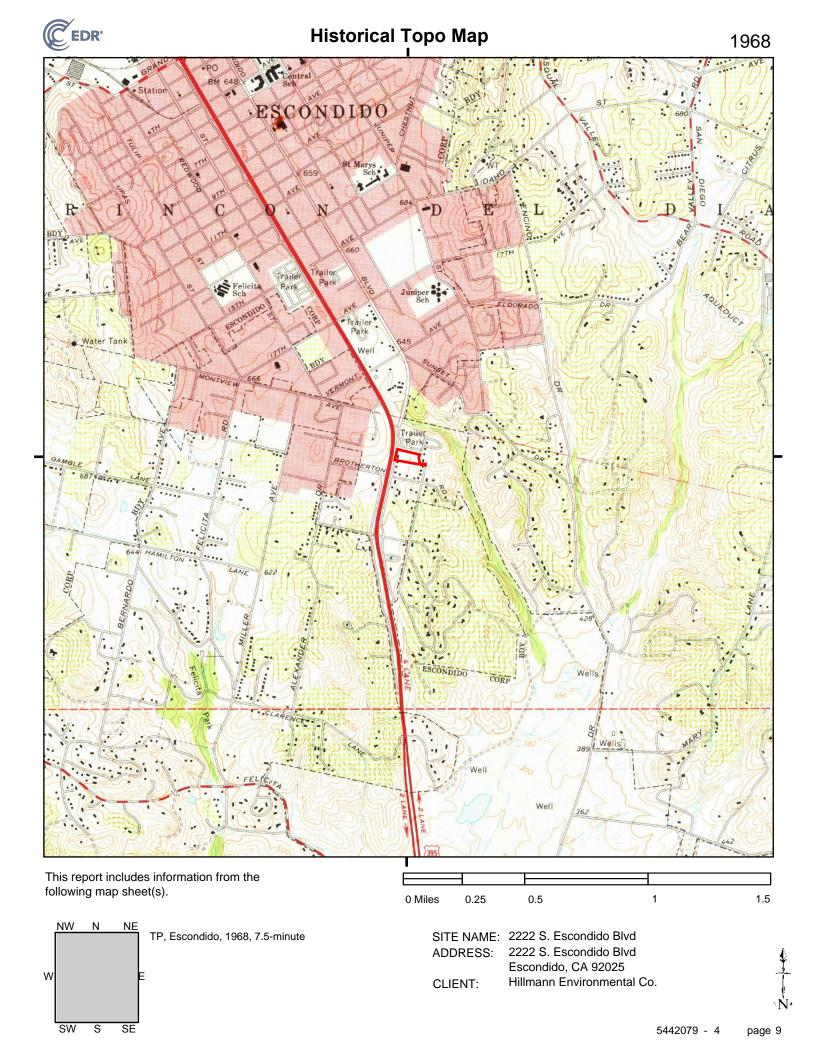
Escondido, CA 92025

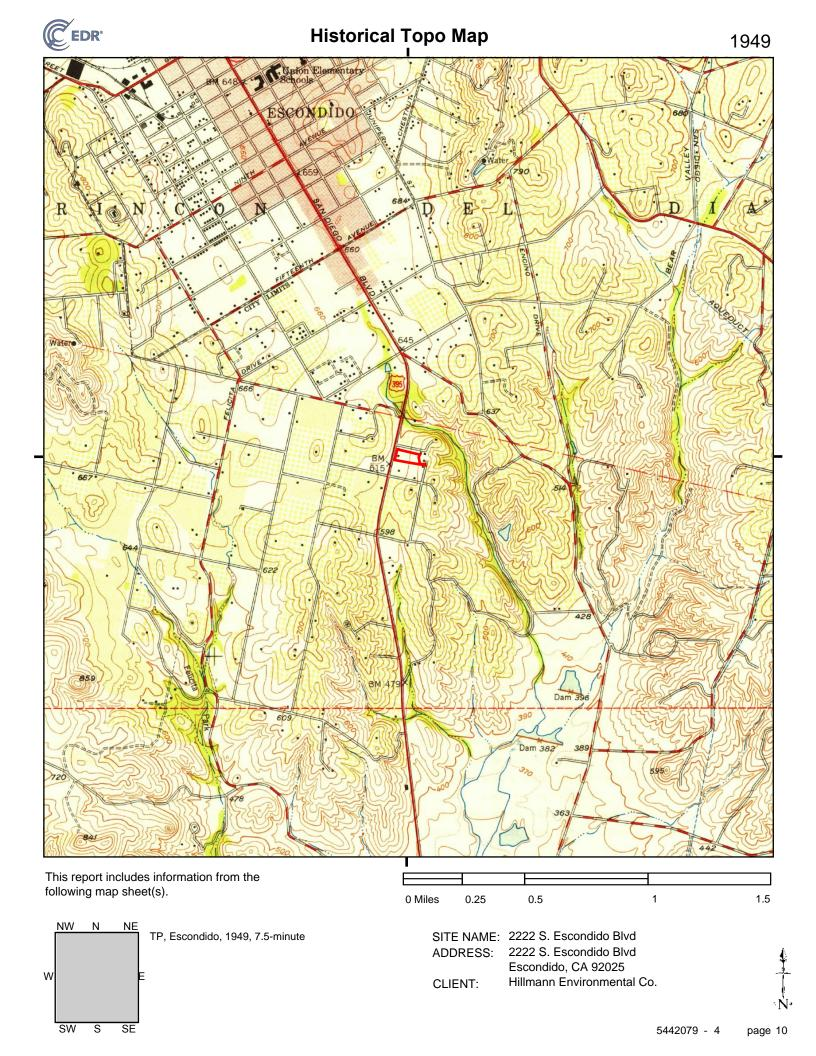
CLIENT: Hillmann Environmental Co.

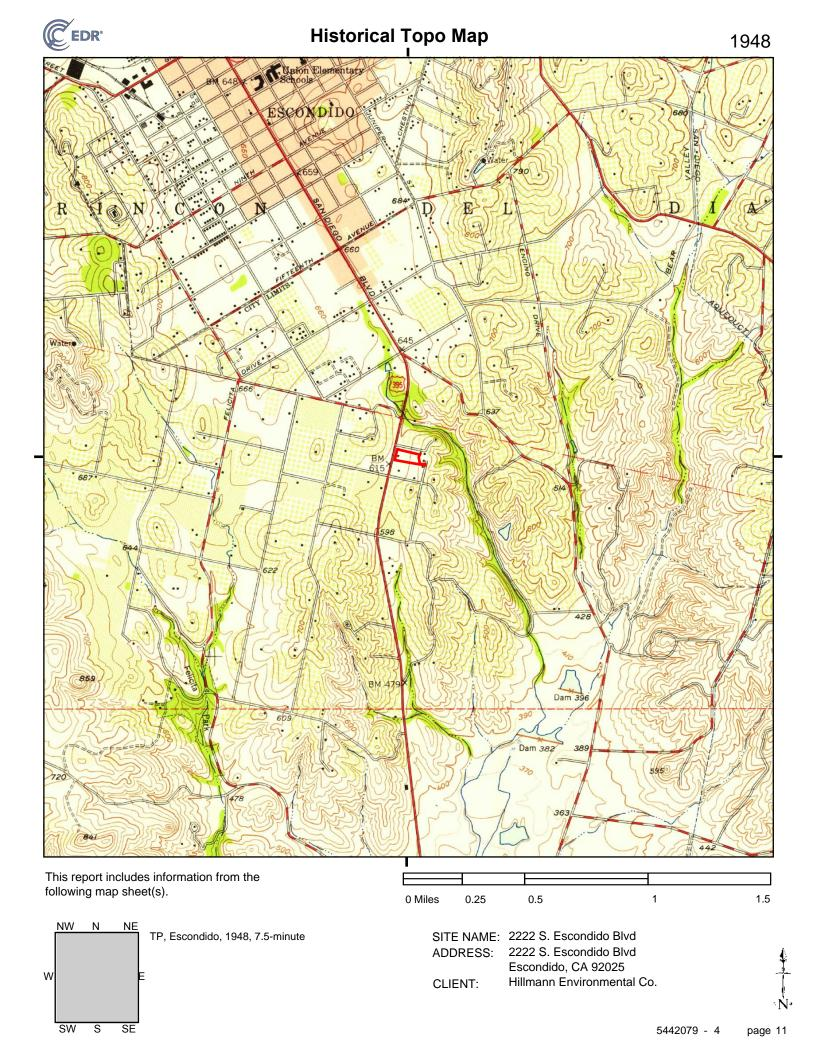


page 7









0 Miles

0.25

NW N NE TP, ESCONDIDO, 1947, 15-minute

This report includes information from the

following map sheet(s).

SITE NAME: 2222 S. Escondido Blvd ADDRESS: 2222 S. Escondido Blvd

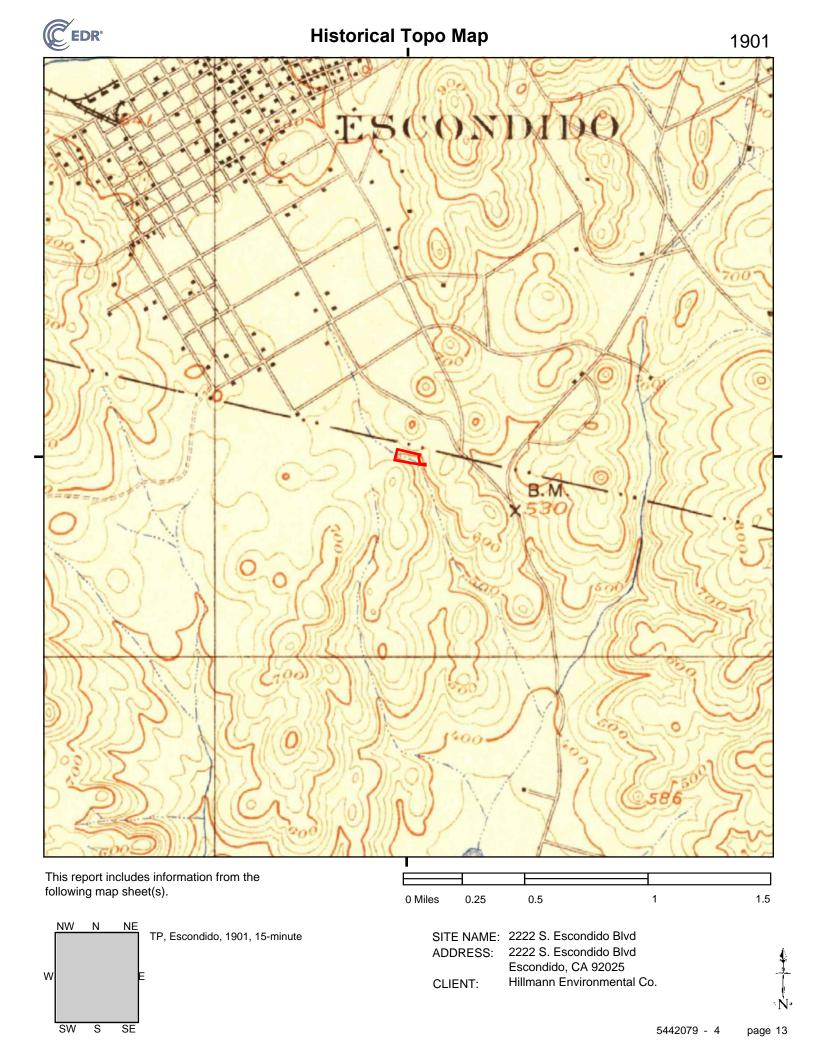
0.5

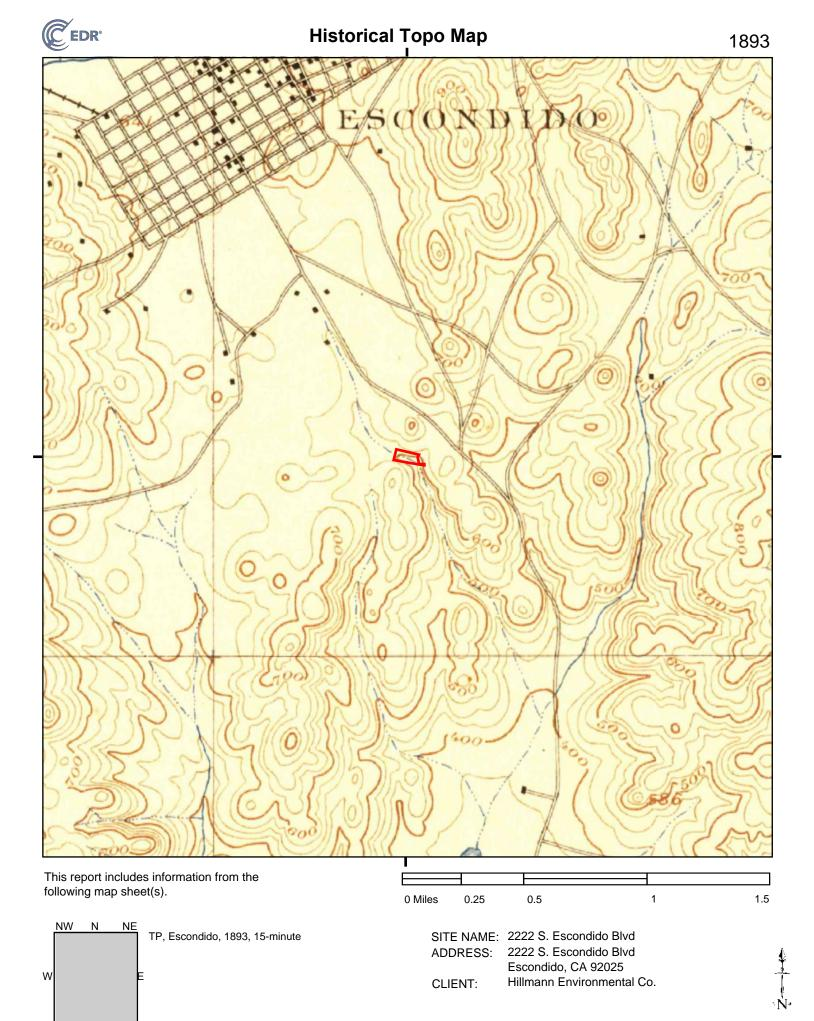
Escondido, CA 92025

CLIENT: Hillmann Environmental Co.

page 12

1.5





APPENDIX E REGULATORY RECORDS DOCUMENTATION

2222 S. Escondido Blvd

2222 S. Escondido Blvd Escondido, CA 92025

Inquiry Number: 05442079.2r

October 02, 2018

The EDR Radius Map™ Report with GeoCheck®



6 Armstrong Road, 4th floor Shelton, CT 06484 Toll Free: 800.352.0050 www.edrnet.com

TABLE OF CONTENTS

SECTION	PAGE
Executive Summary	ES1
Overview Map.	2
Detail Map.	3
Map Findings Summary.	4
Map Findings	
Orphan Summary.	46
Government Records Searched/Data Currency Tracking	GR-1
GEOCHECK ADDENDUM	·
Physical Setting Source Addendum	A-1
Physical Setting Source Summary	A-2
Physical Setting SSURGO Soil Map.	A-5
Physical Setting Source Map	A-17
Physical Setting Source Map Findings.	A-19
Physical Setting Source Records Searched	PSGR-1

Thank you for your business.
Please contact EDR at 1-800-352-0050
with any questions or comments.

Disclaimer - Copyright and Trademark Notice

This Report contains certain information obtained from a variety of public and other sources reasonably available to Environmental Data Resources, Inc. It cannot be concluded from this Report that coverage information for the target and surrounding properties does not exist from other sources. NO WARRANTY EXPRESSED OR IMPLIED, IS MADE WHATSOEVER IN CONNECTION WITH THIS REPORT. ENVIRONMENTAL DATA RESOURCES, INC. SPECIFICALLY DISCLAIMS THE MAKING OF ANY SUCH WARRANTIES, INCLUDING WITHOUT LIMITATION, MERCHANTABILITY OR FITNESS FOR A PARTICULAR USE OR PURPOSE. ALL RISK IS ASSUMED BY THE USER. IN NO EVENT SHALL ENVIRONMENTAL DATA RESOURCES, INC. BE LIABLE TO ANYONE, WHETHER ARISING OUT OF ERRORS OR OMISSIONS, NEGLIGENCE, ACCIDENT OR ANY OTHER CAUSE, FOR ANY LOSS OF DAMAGE, INCLUDING, WITHOUT LIMITATION, SPECIAL, INCIDENTAL, CONSEQUENTIAL, OR EXEMPLARY DAMAGES. ANY LIABILITY ON THE PART OF ENVIRONMENTAL DATA RESOURCES, INC. IS STRICTLY LIMITED TO A REFUND OF THE AMOUNT PAID FOR THIS REPORT. Purchaser accepts this Report "AS IS". Any analyses, estimates, ratings, environmental risk levels or risk codes provided in this Report are provided for illustrative purposes only, and are not intended to provide, nor should they be interpreted as providing any facts regarding, or prediction or forecast of, any environmental risk for any property. Only a Phase I Environmental Site Assessment performed by an environmental professional can provide information regarding the environmental risk for any property. Additionally, the information provided in this Report is not to be construed as legal advice.

Copyright 2018 by Environmental Data Resources, Inc. All rights reserved. Reproduction in any media or format, in whole or in part, of any report or map of Environmental Data Resources, Inc., or its affiliates, is prohibited without prior written permission.

EDR and its logos (including Sanborn and Sanborn Map) are trademarks of Environmental Data Resources, Inc. or its affiliates. All other trademarks used herein are the property of their respective owners.

A search of available environmental records was conducted by Environmental Data Resources, Inc (EDR). The report was designed to assist parties seeking to meet the search requirements of EPA's Standards and Practices for All Appropriate Inquiries (40 CFR Part 312), the ASTM Standard Practice for Environmental Site Assessments (E 1527-13), the ASTM Standard Practice for Environmental Site Assessments for Forestland or Rural Property (E 2247-16), the ASTM Standard Practice for Limited Environmental Due Diligence: Transaction Screen Process (E 1528-14) or custom requirements developed for the evaluation of environmental risk associated with a parcel of real estate.

TARGET PROPERTY INFORMATION

ADDRESS

2222 S. ESCONDIDO BLVD ESCONDIDO, CA 92025

COORDINATES

Latitude (North): 33.0954950 - 33° 5' 43.78" Longitude (West): 117.0706970 - 117° 4' 14.50"

Universal Tranverse Mercator: Zone 11 UTM X (Meters): 493402.8 UTM Y (Meters): 3661684.2

Elevation: 614 ft. above sea level

USGS TOPOGRAPHIC MAP ASSOCIATED WITH TARGET PROPERTY

Target Property Map: 5641298 ESCONDIDO, CA

Version Date: 2012

AERIAL PHOTOGRAPHY IN THIS REPORT

Portions of Photo from: 20140530 Source: USDA

MAPPED SITES SUMMARY

Target Property Address: 2222 S. ESCONDIDO BLVD ESCONDIDO, CA 92025

Click on Map ID to see full detail.

MAP	SITE NAME	ADDRESS	DATABASE ACRONIVAGE	RELATIVE ELEVATION	DIST (ft. & mi.)
ID A1	FRANK'S WELDING SERV	2224 S ESCONDIDO BLV	DATABASE ACRONYMS San Diego Co. HMMD	Lower	DIRECTION 1 ft.
A2	FRANK'S WELDING SERV	2224 S ESCONDIDO BLV	FINDS	Lower	1 ft.
A3	FRANKS WELDING SERVI	2224 S ESCONDIDO BLV	HAZNET	Lower	1 ft.
A4	CONTINENTAL CLEANERS	2250 S ESCONDIDO BLV	EDR Hist Cleaner	Lower	190, 0.036, SSW
A5	BROTHERTON PLAZA	2250 S ESCONDIDO BL	ENVIROSTOR, SAN DIEGO CO. SAM, CPS-SLIC, San D	iego Lower	190, 0.036, SSW
A6	PITCHER WAYNE	2258 S ESCONDIDO BL	EDR Hist Auto	Higher	209, 0.040, SSW
B7	ARCO SERVICE STATION	2306 ESCONDIDO	HIST CORTESE	Higher	445, 0.084, SSW
B8	ARCO SERVICE STATION	2306 ESCONDIDO BLVD	LUST	Higher	445, 0.084, SSW
B9	VARSO GAS	2306 S ESCONDIDO BLV	UST	Higher	445, 0.084, SSW
B10	BLUE RIBBON INVESTME	2306 S ESCONDIDO BL	LUST, SAN DIEGO CO. SAM, CPS-SLIC, HAZNET, SAN	Higher	445, 0.084, SSW
B11	ARCO AM PM	2306 S ESCONDIDO BLV	SWEEPS UST	Higher	445, 0.084, SSW
B12	DAVID V TOLLISON	2306 S ESCONDIDO BLV	HIST UST	Higher	445, 0.084, SSW
B13	MITCHELL JEFFERY L	2306 S ESCONDIDO BL	EDR Hist Auto	Higher	445, 0.084, SSW
B14	ARCO GASOLINE STATIO	2306 SO. ESCONDIDO B	Notify 65	Higher	445, 0.084, SSW
15	LIFT STATION 3	2045 SO. ESCONDIDO B	Notify 65	Higher	1128, 0.214, North
16	CENTAX HOMES, VACANT	0 CITRICADO	SAN DIEGO CO. SAM, CPS-SLIC	Higher	1450, 0.275, SW
17	CENTEX HOMES	2500 S ESCONDIDO BLV	LUST, SAN DIEGO CO. SAM, SAN DIEGO CO LOP	Lower	1826, 0.346, SSW
18	INTERCAL EQUITIES IN	2021 HELEN WY	LUST, CPS-SLIC, SWEEPS UST, HIST CORTESE	Higher	2128, 0.403, NE
C19	2698 SO. ESCONDIDO B	PS NO2	Notify 65	Lower	2708, 0.513, South
C20	2698 SO. ESCONDIDO B	PS NO2	Notify 65	Lower	2708, 0.513, South
21	CAMP ESCONDIDO		ENVIROSTOR	Higher	4142, 0.784, WNW
22	NEW URBAN WEST/ESCON	815 HAMILTON LANE	ENVIROSTOR, VCP	Lower	4521, 0.856, WSW
23	VACANT LOT	1401 SOUTH ESCONDIDO	ENVIROSTOR	Higher	4684, 0.887, NNW

TARGET PROPERTY SEARCH RESULTS

The target property was not listed in any of the databases searched by EDR.

DATABASES WITH NO MAPPED SITES

No mapped sites were found in EDR's search of available ("reasonably ascertainable ") government records either on the target property or within the search radius around the target property for the following databases:

STANDARD ENVIRONMENTAL RECORDS

NPL	National Priority List
Proposed NPL	. Proposed National Priority List Sites
NPL LIENS	Federal Superfund Liens

Federal Delisted NPL site list

Federal CERCLIS list

FEDERAL FACILITY	Federal Facility Site Information listing
SEMS	Superfund Enterprise Management System

Federal CERCLIS NFRAP site list

SEMS-ARCHIVE	Superfund	Enterprise	Manage	ement S	vstem Archive

Federal RCRA CORRACTS facilities list

CORRACTS Correct	ctive	Action	Report
------------------	-------	--------	--------

Federal RCRA non-CORRACTS TSD facilities list

RCRA-TSDF RC	CRA - Treatment,	Storage and Disposal
--------------	------------------	----------------------

Federal RCRA generators list

RCRA-LQG	RCRA - Large Quantity Generators
RCRA-SQG	RCRA - Small Quantity Generators
RCRA-CESQG	RCRA - Conditionally Exempt Small Quantity Generator

Federal institutional controls / engineering controls registries

LUCIS	Land Use Control Information System
US ENG CONTROLS	Engineering Controls Sites List

US INST CONTROL..... Sites with Institutional Controls

Federal ERNS list

ERNS..... Emergency Response Notification System

State- and tribal - equivalent NPL

RESPONSE...... State Response Sites

State and tribal landfill and/or solid waste disposal site lists

SWF/LF..... Solid Waste Information System

State and tribal leaking storage tank lists

INDIAN LUST..... Leaking Underground Storage Tanks on Indian Land

State and tribal registered storage tank lists

FEMA UST..... Underground Storage Tank Listing

AST..... Aboveground Petroleum Storage Tank Facilities

INDIAN UST...... Underground Storage Tanks on Indian Land

State and tribal voluntary cleanup sites

...... Voluntary Cleanup Program Properties INDIAN VCP..... Voluntary Cleanup Priority Listing

State and tribal Brownfields sites

BROWNFIELDS..... Considered Brownfieds Sites Listing

ADDITIONAL ENVIRONMENTAL RECORDS

Local Brownfield lists

US BROWNFIELDS..... A Listing of Brownfields Sites

Local Lists of Landfill / Solid Waste Disposal Sites

WMUDS/SWAT..... Waste Management Unit Database

SWRCY..... Recycler Database

HAULERS...... Registered Waste Tire Haulers Listing

INDIAN ODI...... Report on the Status of Open Dumps on Indian Lands DEBRIS REGION 9..... Torres Martinez Reservation Illegal Dump Site Locations

Local Lists of Hazardous waste / Contaminated Sites

US HIST CDL..... Delisted National Clandestine Laboratory Register

HIST Cal-Sites Database

SCH...... School Property Evaluation Program

US CDL...... National Clandestine Laboratory Register

CERS HAZ WASTE..... CERS HAZ WASTE

Local Lists of Registered Storage Tanks

CA FID UST..... Facility Inventory Database

CERS TANKS..... California Environmental Reporting System (CERS) Tanks

Local Land Records

LIENS Environmental Liens Listing
LIENS 2 CERCLA Lien Information
DEED Deed Restriction Listing

Records of Emergency Release Reports

HMIRS...... Hazardous Materials Information Reporting System CHMIRS..... California Hazardous Material Incident Report System

Other Ascertainable Records

RCRA NonGen / NLR______ RCRA - Non Generators / No Longer Regulated

FUDS...... Formerly Used Defense Sites DOD...... Department of Defense Sites

SCRD DRYCLEANERS...... State Coalition for Remediation of Drycleaners Listing

US FIN ASSUR..... Financial Assurance Information

EPA WATCH LIST..... EPA WATCH LIST

2020 COR ACTION...... 2020 Corrective Action Program List

TSCA...... Toxic Substances Control Act

TRIS...... Toxic Chemical Release Inventory System

RAATS______RCRA Administrative Action Tracking System

ICIS...... Integrated Compliance Information System

FTTS......FIFRA/ TSCA Tracking System - FIFRA (Federal Insecticide, Fungicide, & Rodenticide

Act)/TSCA (Toxic Substances Control Act)

COAL ASH EPA..... Coal Combustion Residues Surface Impoundments List

PCB TRANSFORMER...... PCB Transformer Registration Database

RADINFO...... Radiation Information Database

HIST FTTS..... FIFRA/TSCA Tracking System Administrative Case Listing

DOT OPS..... Incident and Accident Data

CONSENT..... Superfund (CERCLA) Consent Decrees

INDIAN RESERV..... Indian Reservations

FUSRAP..... Formerly Utilized Sites Remedial Action Program

UMTRA..... Uranium Mill Tailings Sites

LEAD SMELTERS..... Lead Smelter Sites

US AIRS..... Aerometric Information Retrieval System Facility Subsystem

US MINES..... Mines Master Index File ABANDONED MINES..... Abandoned Mines

UXO...... Unexploded Ordnance Sites

DOCKET HWC Hazardous Waste Compliance Docket Listing ECHO Enforcement & Compliance History Information

FUELS PROGRAM_____ EPA Fuels Program Registered Listing

CA BOND EXP. PLAN..... Bond Expenditure Plan

Cortese "Cortese" Hazardous Waste & Substances Sites List

CUPA Listings_____ CUPA Resources List DRYCLEANERS_____ Cleaner Facilities

EMI______ Emissions Inventory Data ENF._____ Enforcement Action Listing

Financial Assurance Information Listing

ICE.....ICE

HWP..... EnviroStor Permitted Facilities Listing

HWT...... Registered Hazardous Waste Transporter Database

MINES..... Mines Site Location Listing

MWMP..... Medical Waste Management Program Listing

NPDES Permits Listing

PEST LIC...... Pesticide Regulation Licenses Listing

PROC..... Certified Processors Database

UIC......UIC Listing

WASTEWATER PITS..... Oil Wastewater Pits Listing WDS..... Waste Discharge System

WIP..... Well Investigation Program Case List

UIC GEO......UIC GEO (ĞEOTRACKER)

SAMPLING POINT..... SAMPLING POINT (GEOTRACKER)

PROJECT.....PROJECT (GEOTRÀCKER)

PROD WATER PONDS...... PROD WATER PONDS (GEOTRACKER)
OTHER OIL GAS....... OTHER OIL & GAS (GEOTRACKER)
NON-CASE INFO...... NON-CASE INFO (GEOTRACKER)
WELL STIM PROJ...... Well Stimulation Project (GEOTRACKER)

CERS..... CERS

MILITARY PRIV SITES..... MILITARY PRIV SITES (GEOTRACKER)

SAN DIEGO CO LOP..... Local Oversight Program Listing

CIWQS...... California Integrated Water Quality System WDR...... Waste Discharge Requirements Listing

EDR HIGH RISK HISTORICAL RECORDS

EDR Exclusive Records

EDR MGP..... EDR Proprietary Manufactured Gas Plants

EDR RECOVERED GOVERNMENT ARCHIVES

Exclusive Recovered Govt. Archives

RGA LF...... Recovered Government Archive Solid Waste Facilities List

RGA LUST...... Recovered Government Archive Leaking Underground Storage Tank

SURROUNDING SITES: SEARCH RESULTS

Surrounding sites were identified in the following databases.

Elevations have been determined from the USGS Digital Elevation Model and should be evaluated on a relative (not an absolute) basis. Relative elevation information between sites of close proximity should be field verified. Sites with an elevation equal to or higher than the target property have been differentiated below from sites with an elevation lower than the target property.

Page numbers and map identification numbers refer to the EDR Radius Map report where detailed data on individual sites can be reviewed.

Sites listed in **bold italics** are in multiple databases.

Unmappable (orphan) sites are not considered in the foregoing analysis.

STANDARD ENVIRONMENTAL RECORDS

State- and tribal - equivalent CERCLIS

ENVIROSTOR: The Department of Toxic Substances Control's (DTSC's) Site Mitigation and Brownfields Reuse Program's (SMBRP's) EnviroStor database identifes sites that have known contamination or sites for which there may be reasons to investigate further. The database includes the following site types: Federal Superfund sites (National Priorities List (NPL)); State Response, including Military Facilities and State Superfund; Voluntary Cleanup; and School sites. EnviroStor provides similar information to the information that was available in CalSites, and provides additional site information, including, but not limited to, identification of formerly-contaminated properties that have been released for reuse, properties where environmental deed restrictions have been recorded to prevent inappropriate land uses, and risk characterization information that is used to assess potential impacts to public health and the environment at contaminated sites.

A review of the ENVIROSTOR list, as provided by EDR, and dated 07/30/2018 has revealed that there are 4 ENVIROSTOR sites within approximately 1 mile of the target property.

Equal/Higher Elevation	Address	Direction / Distance	Map ID	Page
CAMP ESCONDIDO Facility Id: 80000213 Status: Inactive - Needs Evaluation		WNW 1/2 - 1 (0.784 mi.)	21	38
VACANT LOT Facility Id: 37000038 Status: Refer: 1248 Local Agency	1401 SOUTH ESCONDIDO	NNW 1/2 - 1 (0.887 mi.)	23	44
Lower Elevation	Address	Direction / Distance	Map ID	Page
BROTHERTON PLAZA Facility Id: 37000025 Status: Refer: 1248 Local Agency	2250 S ESCONDIDO BL	SSW 0 - 1/8 (0.036 mi.)	A5	15
NEW URBAN WEST/ESCON Facility Id: 60001961 Status: Active	815 HAMILTON LANE	WSW 1/2 - 1 (0.856 mi.)	22	39

State and tribal leaking storage tank lists

SAN DIEGO CO. SAM: The listing contains all underground tank release cases and projects pertaining to properties contaminated with hazardous substances that are actively under review by the Site Assessment and Mitigation Program.

A review of the SAN DIEGO CO. SAM list, as provided by EDR, and dated 03/23/2010 has revealed that

there are 4 SAN DIEGO CO. SAM sites within approximately 0.5 miles of the target property.

Equal/Higher Elevation	Address	Direction / Distance	Map ID	Page
BLUE RIBBON INVESTME Case Number: H05186-001 Case Number: H05186-002 Case Number: H05186-003 Case Number: H05186-004 Facility Status: Remedial Investigation Facility Status: Closed Case	2306 S ESCONDIDO BL	SSW 0 - 1/8 (0.084 mi.)	B10	19
CENTAX HOMES, VACANT Case Number: H39670-001 Facility Status: Preliminary Assessment	0 CITRICADO	SW 1/4 - 1/2 (0.275 mi.)	16	33
Lower Elevation	Address	Direction / Distance	Map ID	Page
BROTHERTON PLAZA Case Number: H39422-001 Facility Status: Closed Case	2250 S ESCONDIDO BL	SSW 0 - 1/8 (0.036 mi.)	A5	15
CENTEX HOMES Case Number: 2546108 Facility Status: Closed Case	2500 S ESCONDIDO BLV	SSW 1/4 - 1/2 (0.346 mi.)	17	34

LUST: Leaking Underground Storage Tank (LUST) Sites included in GeoTracker. GeoTracker is the Water Boards data management system for sites that impact, or have the potential to impact, water quality in California, with emphasis on groundwater.

A review of the LUST list, as provided by EDR, has revealed that there are 4 LUST sites within approximately 0.5 miles of the target property.

Equal/Higher Elevation	Address	Direction / Distance	Map ID	Page
ARCO SERVICE STATION Database: LUST REG 9, Date of Go Status: Preliminary site assessment Case Number: 9UT2425		SSW 0 - 1/8 (0.084 mi.)	B8	18
BLUE RIBBON INVESTME Database: LUST, Date of Governme Status: Open - Remediation Global Id: T0607301190	2306 S ESCONDIDO BL ent Version: 06/11/2018	SSW 0 - 1/8 (0.084 mi.)	B10	19
INTERCAL EQUITIES IN Database: LUST REG 9, Date of Go Closed Date: 1/25/88 Status: Case Closed Case Number: 9UT848	2021 HELEN WY evernment Version: 03/01/2001	NE 1/4 - 1/2 (0.403 mi.)	18	35
Lower Elevation	Address	Direction / Distance	Map ID	Page
CENTEX HOMES Database: LUST, Date of Government	2500 S ESCONDIDO BLV	SSW 1/4 - 1/2 (0.346 mi.)	17	34

Database: LUST, Date of Government Version: 06/11/2018

Status: Completed - Case Closed

Global Id: T06019718811

CPS-SLIC: Cleanup Program Sites (CPS; also known as Site Cleanups [SC] and formerly known as Spills, Leaks, Investigations, and Cleanups [SLIC] sites) included in GeoTracker. GeoTracker is the Water Boards data management system for sites that impact, or have the potential to impact, water quality in California, with emphasis on groundwater.

A review of the CPS-SLIC list, as provided by EDR, has revealed that there are 4 CPS-SLIC sites within approximately 0.5 miles of the target property.

Equal/Higher Elevation	Address	Direction / Distance	Map ID	Page
BLUE RIBBON INVESTME Database: CPS-SLIC, Date of Gover Facility Status: Completed - Case Cle Global Id: T0608119285 Global Id: T0608177469 Global Id: T0608107392		SSW 0 - 1/8 (0.084 mi.)	B10	19
CENTAX HOMES, VACANT Database: CPS-SLIC, Date of Gover Facility Status: Completed - Case Clo Global Id: T06019712312		SW 1/4 - 1/2 (0.275 mi.)	16	33
INTERCAL EQUITIES IN Database: CPS-SLIC, Date of Gover Facility Status: Completed - Case Cla Global Id: T0607303094		NE 1/4 - 1/2 (0.403 mi.)	18	35
Lower Elevation	Address	Direction / Distance	Map ID	Page
BROTHERTON PLAZA Database: CPS-SLIC, Date of Gover	2250 S ESCONDIDO BL rnment Version: 06/11/2018	SSW 0 - 1/8 (0.036 mi.)	A5	15

Facility Status: Completed - Case Closed

Global Id: T0608141457

State and tribal registered storage tank lists

UST: The Underground Storage Tank database contains registered USTs. USTs are regulated under Subtitle I of the Resource Conservation and Recovery Act (RCRA). The data come from the State Water Resources Control Board's Hazardous Substance Storage Container Database.

A review of the UST list, as provided by EDR, has revealed that there is 1 UST site within approximately 0.25 miles of the target property.

Equal/Higher Elevation	Address	Direction / Distance	Map ID	Page
VARSO GAS	2306 S ESCONDIDO BLV	SSW 0 - 1/8 (0.084 mi.)	В9	19
Database: UST, Date of Government \	/ersion: 06/11/2018			

Facility Id: H05186 Facility Id: 37-000-208004

ADDITIONAL ENVIRONMENTAL RECORDS

Local Lists of Hazardous waste / Contaminated Sites

San Diego Co. HMMD: The Hazardous Materials Management Division Database comes from the Hazardous Materials Management Division.

A review of the San Diego Co. HMMD list, as provided by EDR, and dated 06/04/2018 has revealed that there is 1 San Diego Co. HMMD site within approximately 0.001 miles of the target property.

Lower Elevation	Address	Direction / Distance	Map ID	Page
FRANK'S WELDING SERV	2224 S ESCONDIDO BLV	0 - 1/8 (0.000 mi.)	A1	8
Record ID: DEH2002-HUPFP-139085				

Local Lists of Registered Storage Tanks

SWEEPS UST: Statewide Environmental Evaluation and Planning System. This underground storage tank listing was updated and maintained by a company contacted by the SWRCB in the early 1990's. The listing is no longer updated or maintained. The local agency is the contact for more information on a site on the SWEEPS list.

A review of the SWEEPS UST list, as provided by EDR, and dated 06/01/1994 has revealed that there is 1 SWEEPS UST site within approximately 0.25 miles of the target property.

Equal/Higher Elevation	Address	Direction / Distance	Map ID	Page
ARCO AM PM Status: A Tank Status: A Comp Number: 5186	2306 S ESCONDIDO BLV	SSW 0 - 1/8 (0.084 mi.)	B11	28

HIST UST: Historical UST Registered Database.

A review of the HIST UST list, as provided by EDR, and dated 10/15/1990 has revealed that there is 1 HIST UST site within approximately 0.25 miles of the target property.

Equal/Higher Elevation	Address	Direction / Distance	Map ID	Page
DAVID V TOLLISON	2306 S ESCONDIDO BLV	SSW 0 - 1/8 (0.084 mi.)	B12	31
Facility Id: 00000026676				

Other Ascertainable Records

FINDS: The Facility Index System contains both facility information and "pointers" to other sources of information that contain more detail. These include: RCRIS; Permit Compliance System (PCS); Aerometric Information Retrieval System (AIRS); FATES (FIFRA [Federal Insecticide Fungicide Rodenticide Act] and TSCA Enforcement System, FTTS [FIFRA/TSCA Tracking System]; CERCLIS; DOCKET (Enforcement Docket used to

manage and track information on civil judicial enforcement cases for all environmental statutes); Federal Underground Injection Control (FURS); Federal Reporting Data System (FRDS); Surface Impoundments (SIA); TSCA Chemicals in Commerce Information System (CICS); PADS; RCRA-J (medical waste transporters/disposers); TRIS; and TSCA. The source of this database is the U.S. EPA/NTIS.

A review of the FINDS list, as provided by EDR, and dated 02/21/2018 has revealed that there is 1 FINDS site within approximately 0.001 miles of the target property.

Lower Elevation	Address	Direction / Distance	Map ID	Page
FRANK'S WELDING SERV	2224 S ESCONDIDO BLV	0 - 1/8 (0.000 mi.)	A2	13
Registry ID:: 110065063424				

HAZNET: The data is extracted from the copies of hazardous waste manifests received each year by the DTSC. The annual volume of manifests is typically 700,000-1,000,000 annually, representing approximately 350,000-500,000 shipments. Data from non-California manifests & continuation sheets are not included at the present time. Data are from the manifests submitted without correction, and therefore many contain some invalid values for data elements such as generator ID, TSD ID, waste category, & disposal method. The source is the Department of Toxic Substance Control is the agency. This database begins with calendar year 1993.

A review of the HAZNET list, as provided by EDR, and dated 12/31/2016 has revealed that there is 1 HAZNET site within approximately 0.001 miles of the target property.

Lower Elevation	Address	Direction / Distance	Map ID	Page
FRANKS WELDING SERVI	2224 S ESCONDIDO BLV	0 - 1/8 (0.000 mi.)	А3	13
GEPAID: CAP000063644				

HIST CORTESE: The sites for the list are designated by the State Water Resource Control Board [LUST], the Integrated Waste Board [SWF/LS], and the Department of Toxic Substances Control [CALSITES]. This listing is no longer updated by the state agency.

A review of the HIST CORTESE list, as provided by EDR, and dated 04/01/2001 has revealed that there are 2 HIST CORTESE sites within approximately 0.5 miles of the target property.

Equal/Higher Elevation	Address	Direction / Distance	Map ID	Page
ARCO SERVICE STATION Reg Id: 9UT2425	2306 ESCONDIDO	SSW 0 - 1/8 (0.084 mi.)	B7	18
INTERCAL EQUITIES IN Reg Id: 9UT848	2021 HELEN WY	NE 1/4 - 1/2 (0.403 mi.)	18	35

Notify 65: Listings of all Proposition 65 incidents reported to counties by the State Water Resources Control Board and the Regional Water Quality Control Board. This database is no longer updated by the reporting agency.

A review of the Notify 65 list, as provided by EDR, and dated 06/18/2018 has revealed that there are 4 Notify 65 sites within approximately 1 mile of the target property.

Equal/Higher Elevation	Address	Direction / Distance	Map ID	Page
ARCO GASOLINE STATIO LIFT STATION 3	2306 SO. ESCONDIDO B 2045 SO. ESCONDIDO B	SSW 0 - 1/8 (0.084 mi.) N 1/8 - 1/4 (0.214 mi.)	B14 15	32 33
Lower Elevation	Address	Direction / Distance	Map ID	Page
2698 SO. ESCONDIDO B	PS NO2	S 1/2 - 1 (0.513 mi.)	C19	37

Lower Elevation	Address	Direction / Distance	Map ID	Page
2698 SO. ESCONDIDO B	PS NO2	S 1/2 - 1 (0.513 mi.)	C20	37

EDR HIGH RISK HISTORICAL RECORDS

EDR Exclusive Records

EDR Hist Auto: EDR has searched selected national collections of business directories and has collected listings of potential gas station/filling station/service station sites that were available to EDR researchers. EDR's review was limited to those categories of sources that might, in EDR's opinion, include gas station/filling station/service station establishments. The categories reviewed included, but were not limited to gas, gas station, gasoline station, filling station, auto, automobile repair, auto service station, service station, etc. This database falls within a category of information EDR classifies as "High Risk Historical Records", or HRHR. EDR's HRHR effort presents unique and sometimes proprietary data about past sites and operations that typically create environmental concerns, but may not show up in current government records searches.

A review of the EDR Hist Auto list, as provided by EDR, has revealed that there are 2 EDR Hist Auto sites within approximately 0.125 miles of the target property.

Equal/Higher Elevation	Address	Direction / Distance	Map ID	Page
PITCHER WAYNE	2258 S ESCONDIDO BL	SSW 0 - 1/8 (0.040 mi.)	A6	18
MITCHELL JEFFERY L	2306 S ESCONDIDO BL	SSW 0 - 1/8 (0.084 mi.)	B13	32

EDR Hist Cleaner: EDR has searched selected national collections of business directories and has collected listings of potential dry cleaner sites that were available to EDR researchers. EDR's review was limited to those categories of sources that might, in EDR's opinion, include dry cleaning establishments. The categories reviewed included, but were not limited to dry cleaners, cleaners, laundry, laundromat, cleaning/laundry, wash & dry etc. This database falls within a category of information EDR classifies as "High Risk Historical Records", or HRHR. EDR's HRHR effort presents unique and sometimes proprietary data about past sites and operations that typically create environmental concerns, but may not show up in current government records searches.

A review of the EDR Hist Cleaner list, as provided by EDR, has revealed that there is 1 EDR Hist Cleaner site within approximately 0.125 miles of the target property.

Lower Elevation	Address	Direction / Distance	Map ID	Page
CONTINENTAL CLEANERS	2250 S ESCONDIDO BLV	SSW 0 - 1/8 (0.036 mi.)	A4	15

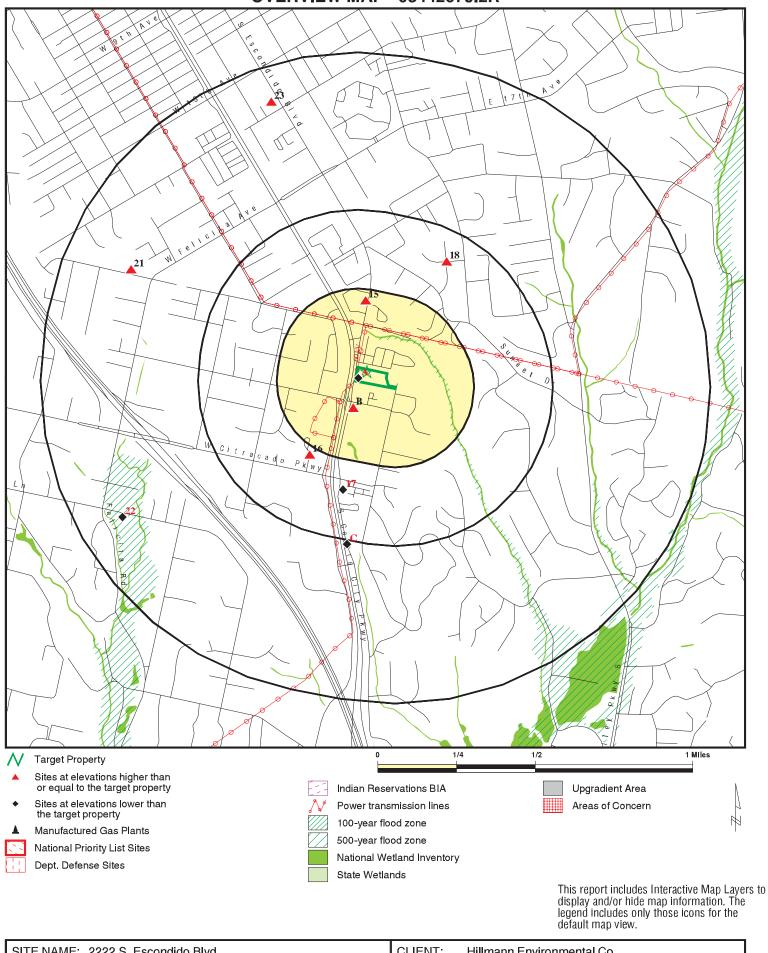
Due to poor or inadequate address information, the following sites were not mapped. Count: 4 records.

Site Name Database(s)

SANTA YSABEL CREEK GROUNDWATER CON DIXON DAM INTERCAL EQUITIES INC

CDL SEMS SWF/LF SAN DIEGO CO. SAM, San Diego Co.

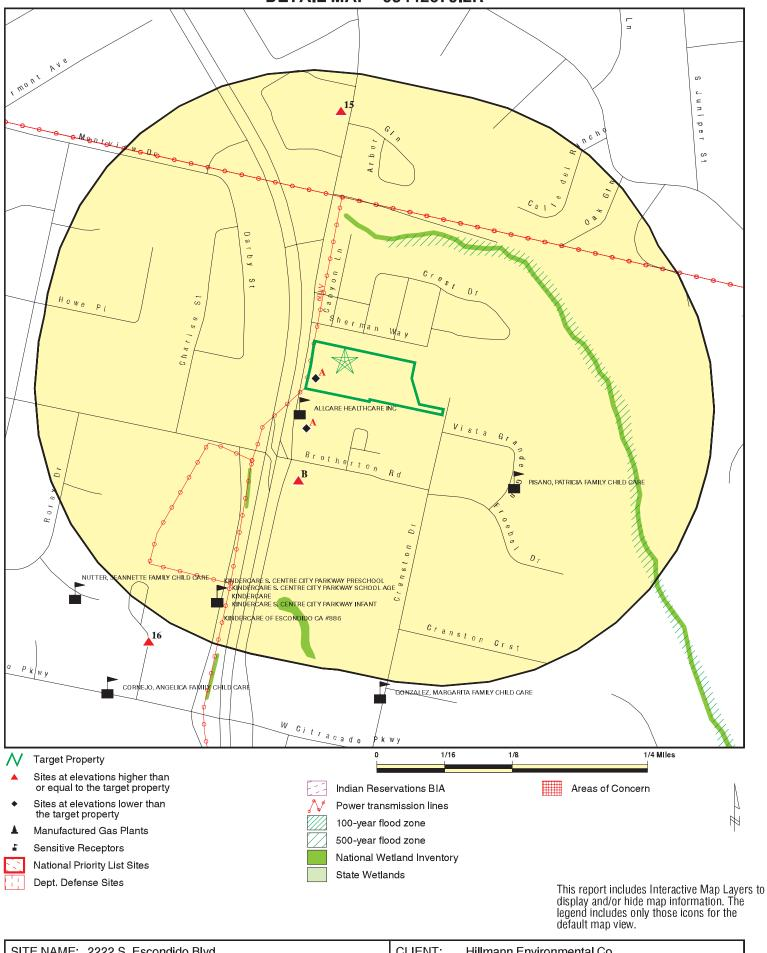
OVERVIEW MAP - 05442079.2R



SITE NAME: 2222 S. Escondido Blvd
ADDRESS: 2222 S. Escondido Blvd
Escondido CA 92025
LAT/LONG: 33.095495 / 117.070697

CLIENT: Hillmann Environmental Co.
CONTACT: Kristine Savona
INQUIRY #: 05442079.2r
DATE: October 02, 2018 8:31 pm

DETAIL MAP - 05442079.2R



SITE NAME: 2222 S. Escondido Blvd
ADDRESS: 2222 S. Escondido Blvd
Escondido CA 92025
LAT/LONG: 33.095495 / 117.070697

CLIENT: Hillmann Environmental Co.
CONTACT: Kristine Savona
INQUIRY #: 05442079.2r
DATE: October 02, 2018 8:31 pm

Database	Search Distance (Miles)	Target Property	< 1/8	1/8 - 1/4	1/4 - 1/2	1/2 - 1	> 1	Total Plotted
STANDARD ENVIRONMENT	TAL RECORDS							
Federal NPL site list								
NPL Proposed NPL NPL LIENS	1.000 1.000 0.001		0 0 0	0 0 NR	0 0 NR	0 0 NR	NR NR NR	0 0 0
Federal Delisted NPL sit	e list							
Delisted NPL	1.000		0	0	0	0	NR	0
Federal CERCLIS list								
FEDERAL FACILITY SEMS	0.500 0.500		0 0	0 0	0 0	NR NR	NR NR	0 0
Federal CERCLIS NFRA	P site list							
SEMS-ARCHIVE	0.500		0	0	0	NR	NR	0
Federal RCRA CORRAC	TS facilities li	st						
CORRACTS	1.000		0	0	0	0	NR	0
Federal RCRA non-COR	RACTS TSD f	acilities list						
RCRA-TSDF	0.500		0	0	0	NR	NR	0
Federal RCRA generator	rs list							
RCRA-LQG RCRA-SQG RCRA-CESQG	0.250 0.250 0.250		0 0 0	0 0 0	NR NR NR	NR NR NR	NR NR NR	0 0 0
Federal institutional con engineering controls reg								
LUCIS US ENG CONTROLS US INST CONTROL	0.500 0.500 0.500		0 0 0	0 0 0	0 0 0	NR NR NR	NR NR NR	0 0 0
Federal ERNS list								
ERNS	0.001		0	NR	NR	NR	NR	0
State- and tribal - equiva	lent NPL							
RESPONSE	1.000		0	0	0	0	NR	0
State- and tribal - equiva	lent CERCLIS	;						
ENVIROSTOR	1.000		1	0	0	3	NR	4
State and tribal landfill a solid waste disposal site								
SWF/LF	0.500		0	0	0	NR	NR	0
State and tribal leaking s	storage tank l	ists						
SAN DIEGO CO. SAM	0.500		2	0	2	NR	NR	4

Database	Search Distance (Miles)	Target Property	< 1/8	1/8 - 1/4	1/4 - 1/2	1/2 - 1	> 1	Total Plotted
	<u>(</u>	<u> </u>					<u> </u>	
LUST INDIAN LUST CPS-SLIC	0.500 0.500 0.500		2 0 2	0 0 0	2 0 2	NR NR NR	NR NR NR	4 0 4
State and tribal registere	ed storage tal	nk lists						
FEMA UST UST AST INDIAN UST	0.250 0.250 0.250 0.250		0 1 0 0	0 0 0 0	NR NR NR NR	NR NR NR NR	NR NR NR NR	0 1 0 0
State and tribal voluntar	y cleanup site	es						
VCP INDIAN VCP	0.500 0.500		0 0	0 0	0 0	NR NR	NR NR	0 0
State and tribal Brownfie	elds sites							
BROWNFIELDS	0.500		0	0	0	NR	NR	0
ADDITIONAL ENVIRONMEN	ITAL RECORD	<u>s</u>						
Local Brownfield lists								
US BROWNFIELDS	0.500		0	0	0	NR	NR	0
Local Lists of Landfill / S Waste Disposal Sites	Solid							
WMUDS/SWAT SWRCY HAULERS INDIAN ODI DEBRIS REGION 9 ODI IHS OPEN DUMPS	0.500 0.500 0.001 0.500 0.500 0.500 0.500		0 0 0 0 0 0	0 0 NR 0 0 0	0 0 NR 0 0 0	NR NR NR NR NR NR	NR NR NR NR NR NR	0 0 0 0 0 0
Local Lists of Hazardous Contaminated Sites	s waste /							
US HIST CDL HIST Cal-Sites SCH CDL San Diego Co. HMMD Toxic Pits US CDL CERS HAZ WASTE	0.001 1.000 0.250 0.001 0.001 1.000 0.001 0.250		0 0 0 0 1 0 0	NR 0 0 NR NR 0 NR	NR 0 NR NR NR 0 NR	NR 0 NR NR 0 NR	NR NR NR NR NR NR NR	0 0 0 0 1 0 0
Local Lists of Registered	d Storage Tar	nks						
SWEEPS UST HIST UST CA FID UST CERS TANKS	0.250 0.250 0.250 0.250		1 1 0 0	0 0 0 0	NR NR NR NR	NR NR NR NR	NR NR NR NR	1 1 0 0
Local Land Records								
LIENS	0.001		0	NR	NR	NR	NR	0

Database	Search Distance (Miles)	Target Property	< 1/8	1/8 - 1/4	1/4 - 1/2	1/2 - 1	> 1	Total Plotted
LIENS 2 DEED	0.001 0.500		0	NR 0	NR 0	NR NR	NR NR	0 0
Records of Emergency I	Release Repo	rts						
HMIRS CHMIRS LDS MCS SPILLS 90	0.001 0.001 0.001 0.001 0.001		0 0 0 0	NR NR NR NR NR	NR NR NR NR NR	NR NR NR NR NR	NR NR NR NR NR	0 0 0 0
Other Ascertainable Rec	cords							
RCRA NonGen / NLR FUDS DOD SCRD DRYCLEANERS US FIN ASSUR EPA WATCH LIST 2020 COR ACTION TSCA TRIS SSTS ROD RMP RAATS PRP PADS ICIS FTTS MLTS COAL ASH DOE COAL ASH EPA PCB TRANSFORMER RADINFO HIST FTTS DOT OPS CONSENT INDIAN RESERV FUSRAP UMTRA LEAD SMELTERS	0.250 1.000 1.000 0.500 0.001 0.001 0.001 0.001 1.000 0.001			0 0 0 0 NR 0 RR N 0 R R R R R R R R R R	NOOORRRRR ORRRRR ORRORS	NOORRE REED OR OR SEE SEE SEE SEE SEE SEE SEE SEE SEE SE	N	000000000000000000000000000000000000000
US AIRS US MINES ABANDONED MINES FINDS UXO DOCKET HWC ECHO FUELS PROGRAM CA BOND EXP. PLAN Cortese CUPA Listings	0.001 0.250 0.001 0.001 1.000 0.001 0.250 1.000 0.500 0.250		0 0 0 1 0 0 0 0	NR 0 NR NR 0 NR 0 0 0	NR NR NR O NR NR NR O O NR	NR NR NR O NR NR NR NR	NK NR NR NR NR NR NR NR NR NR	0 0 1 0 0 0 0 0

Database	Search Distance (Miles)	Target Property	< 1/8	1/8 - 1/4	1/4 - 1/2	1/2 - 1	> 1	Total Plotted
DRYCLEANERS	0.250		0	0	NR	NR	NR	0
EMI	0.001		0	NR	NR	NR	NR	0
ENF	0.001		Ö	NR	NR	NR	NR	Ő
Financial Assurance	0.001		0	NR	NR	NR	NR	Ō
HAZNET	0.001		1	NR	NR	NR	NR	1
ICE	0.001		0	NR	NR	NR	NR	0
HIST CORTESE	0.500		1	0	1	NR	NR	2
HWP	1.000		0	0	0	0	NR	0
HWT	0.250		0	0	NR	NR	NR	0
MINES	0.001		0	NR	NR	NR	NR	0
MWMP	0.250		0	0	NR	NR	NR	0
NPDES	0.001		0	NR	NR	NR	NR	0
PEST LIC	0.001		0	NR	NR	NR	NR	0
PROC	0.500		0	0	0	NR	NR	0
Notify 65	1.000		1	1	0	2	NR	4
UIC	0.001		0	NR	NR	NR	NR	0
WASTEWATER PITS WDS	0.500		0	0 NR	0 NR	NR NB	NR NB	0
WIP	0.001 0.250		0 0	0	NR NR	NR NR	NR NR	0 0
UIC GEO	0.230		0	NR	NR NR	NR	NR	0
SAMPLING POINT	0.001		0	NR	NR	NR	NR	0
PROJECT	0.001		0	NR	NR	NR	NR	0
PROD WATER PONDS	0.001		0	NR	NR	NR	NR	0
OTHER OIL GAS	0.001		Ö	NR	NR	NR	NR	Ő
NON-CASE INFO	0.001		Ö	NR	NR	NR	NR	Ö
WELL STIM PROJ	0.001		Ō	NR	NR	NR	NR	Ö
CERS	0.001		0	NR	NR	NR	NR	0
MILITARY PRIV SITES	0.001		0	NR	NR	NR	NR	0
SAN DIEGO CO LOP	0.001		0	NR	NR	NR	NR	0
CIWQS	0.001		0	NR	NR	NR	NR	0
WDR	0.001		0	NR	NR	NR	NR	0
EDR HIGH RISK HISTORICA	AL RECORDS							
EDR Exclusive Records								
EDR MGP	1.000		0	0	0	0	NR	0
EDR Hist Auto	0.125		2	NR	NŘ	NR	NR	2
EDR Hist Cleaner	0.125		1	NR	NR	NR	NR	1
								-
EDR RECOVERED GOVERN	IMENT ARCHI	<u>VES</u>						
Exclusive Recovered Go	vt. Archives							
RGA LF	0.001		0	NR	NR	NR	NR	0
RGA LUST	0.001		Ő	NR	NR	NR	NR	Ő
			-					-
- Totals		0	18	1	7	5	0	31

NOTES:

TP = Target Property

NR = Not Requested at this Search Distance

Sites may be listed in more than one database

MAP FINDINGS Map ID

Direction Distance

Elevation Site Database(s) **EPA ID Number**

Α1 FRANK'S WELDING SERVICE, INC. San Diego Co. HMMD S106065832 N/A

2224 S ESCONDIDO BLVD ESCONDIDO, CA 92025

< 1/8 1 ft.

Site 1 of 6 in cluster A

HMMD SAN DIEGO: Relative: Lower

Permit Number: Not reported Not reported Business Type: Actual: EPA Id Number: Cal000214980 613 ft. Not reported

Last HMMD Inspection: Not reported 760-745-3711 Facility Telephone: Permit Status: Permit Renewed Permit Expiration: Not reported Date Last Updated: 05/04/2018 Facility Owner: Not reported

Facility Mailing Address: 2224 S ESCONDIDO BL, ESCONDIDO, CA 92025

Facility Mailing City: Not reported Facility Mailing State: Not reported Facility Mailing Zip: Not reported

UST Owner: Ν

Handle Regulated Hazmat: Not reported Own Or Operate UST: Not reported Subject To APSA: Not reported

Generate Haz Waste: Ν Treat Haz Waste: Ν

Generate Medical Waste: Not reported

Inspection Violation:

Record ID: DEH2002-HUPFP-139085

Permit Status: Permit Renewed

Active Permit:

Facility Id Number: 37-000-139085

Program Element: Hazardous Waste Generator

Inspection Type: Routine Inspection Number: 5547556

Return To Compliance Date: 2016-09-15T00:00:00.000 No

Nov:

Violation Classification: Minor Underground Storage Tank Id: Not reported Container/Tank Id: Not reported

Last Update: 2018-05-04T01:05:26.000 Inspection Date: 2016-09-15T16:11:51.000

Violation Code: 3010002 Failed to obtain and/or maintain an active EPA ID. 22 CCR

66262.12

Waste and Materials:

Record ID: DEH2002-HUPFP-139085

Permit Status: Permit Renewed

Active Permit:

Child Record Id: DEH2018-HCHEM-0181894

Trade Secret: Ν Hazardous Material Type: Pure

2018-05-04T01:05:30.000 Last Updated: Chemical Name: **OXYGEN COMPRESSED GAS: OXYGEN COMPRESSED GAS:** Common Name:

Case Number: 7782-44-7 **EDR ID Number**

Map ID MAP FINDINGS

Direction Distance

Elevation Site Database(s) EPA ID Number

FRANK'S WELDING SERVICE, INC. (Continued)

Record ID: DEH2002-HUPFP-139085

Permit Status: Permit Renewed

Active Permit:

Child Record Id: DEH2018-HCHEM-0181895

Trade Secret: N Hazardous Material Type: Pure

Last Updated: 2018-05-04T01:05:30.000

Chemical Name: ACETYLENE COMPRESSED GAS:
Common Name: ACETYLENE COMPRESSED GAS:

Case Number: 74-86-2

Record ID: DEH2002-HUPFP-139085

Permit Status: Permit Renewed

Active Permit: Y

Child Record Id: DEH2015-HCHEM-0085677

Trade Secret: N Hazardous Material Type: Pure

Last Updated: 2018-03-02T02:31:00.000
Chemical Name: OXYGEN COMPRESSED GAS:
Common Name: OXYGEN COMPRESSED GAS:

Case Number: 7782-44-7

Record ID: DEH2002-HUPFP-139085

Permit Status: Permit Renewed

Active Permit:

Child Record Id: DEH2015-HCHEM-0085678

Trade Secret: N Hazardous Material Type: Pure

Last Updated: 2018-03-02T02:31:00.000

Chemical Name: ACETYLENE COMPRESSED GAS: Common Name: ACETYLENE COMPRESSED GAS:

Case Number: 74-86-2

Record ID: DEH2002-HUPFP-139085

Permit Status: Permit Renewed

Active Permit: Y

Child Record Id: DEH2015-HWAST-0068261

Trade Secret: N

Hazardous Material Type: Not reported

Last Updated: 2018-03-02T02:31:00.000

Chemical Name: WASTE 221 WASTE OIL & MIXED OIL

Common Name: USED OIL
Case Number: Not reported

Permit Number: 139085 Business Type: 6HK35

EPA Id Number: CAL000214980 APN: 236-390-12-00 Last HMMD Inspection: 09/13/2010 Facility Telephone: 760-745-3711 Permit Status: **OPEN** Permit Expiration: 03/31/2013 Date Last Updated: 11/02/2012 Facility Owner: JIM ETEM

Facility Mailing Address: 2224 S ESCONDIDO BL

Facility Mailing City: ESCONDIDO

EDR ID Number

S106065832

MAP FINDINGS Map ID

Direction Distance

EDR ID Number Elevation Site Database(s) **EPA ID Number**

FRANK'S WELDING SERVICE, INC. (Continued)

S106065832

Facility Mailing State: CA Facility Mailing Zip: 92025-UST Owner: Not reported

Handle Regulated Hazmat:

Own Or Operate UST: Not reported Subject To APSA: Not reported Generate Haz Waste: Not reported Treat Haz Waste: Not reported Generate Medical Waste: Not reported

Inventory Active Permits (not SQG Medical): Permit Number: 139085 Update Date: 11/02/2012 Case Number: 74-86-2

ACETYLENE COMPRESSED GAS: Name:

Other Information: Not reported Material Waste: Material Hazardous Categories 1: **FIRE** Hazardous Categories 2: Not reported

139085 Permit Number: 11/02/2012 Update Date: Case Number: 124-38-9

Name: CARBON DIOXIDE GAS

Other Information: Not reported Material Waste: Material

Hazardous Categories 1: PRESSURE RELEASE

Hazardous Categories 2: Not reported

Permit Number: 139085 Update Date: 11/02/2012 Case Number: 68476-34-6 Name: **DIESEL FUEL:** Other Information: Not reported Material Waste: Material Hazardous Categories 1: **FIRE** Hazardous Categories 2: Not reported

Permit Number: 139085 11/02/2012 Update Date: Case Number: 7782-44-7

OXYGEN COMPRESSED GAS: Name:

Other Information: Not reported Material Waste: Material Hazardous Categories 1: **FIRE** Hazardous Categories 2: Not reported

Permit Number: 139085 Update Date: 11/02/2012 68476-85-7 Case Number: PROPANE GAS Name: Other Information: Not reported Material Waste: Not reported Hazardous Categories 1: Not reported Hazardous Categories 2: Not reported

Permit Number: 139085 Update Date: 11/02/2012

MAP FINDINGS Map ID

Direction Distance

EDR ID Number Elevation Site Database(s) **EPA ID Number**

FRANK'S WELDING SERVICE, INC. (Continued)

S106065832

Case Number: Not reported

WASTE 221 WASTE OIL & MIXED OIL Name:

Other Information: **USED OIL** Material Waste: Waste Hazardous Categories 1: Not reported Hazardous Categories 2: Not reported

Permit Number: 139085 Update Date: 11/02/2012 Case Number: Not reported

WASTE 888 USED OIL FILTERS Name:

Other Information: Not reported Material Waste: Waste Hazardous Categories 1: Not reported Hazardous Categories 2: Not reported

Violations Active Permits:

Permit Number: 139085 Update Date: 11/02/2012 Inspection Date: 05/26/2004 Violation Code: 6HV0401

TRAINING RECORDS UNAVAILABLE Violation:

Violation Citation: Personnel training records are not maintained to document compliance

with requirements for current and former employees. CCR

66265.16(d)&(e)

Activity: **ACTIVE**

Permit Number: 139085 Business Type: 6HK35

EPA Id Number: CAL000214980 APN: 236-390-12-00 Last HMMD Inspection: 09/13/2010 Facility Telephone: 760-745-3711 Permit Status: **OPEN** Permit Expiration: 03/31/2013 Date Last Updated: 11/02/2012 Facility Owner: JIM ETEM

2224 S ESCONDIDO BL Facility Mailing Address:

Facility Mailing City: **ESCONDIDO**

Facility Mailing State: CA Facility Mailing Zip: 92025-**UST Owner:** Not reported

Handle Regulated Hazmat:

Own Or Operate UST: Not reported Subject To APSA: Not reported Generate Haz Waste: Not reported Treat Haz Waste: Not reported Generate Medical Waste: Not reported

Inventory Active Permits (not SQG Medical): Permit Number: 139085 11/02/2012 Update Date: 74-86-2 Case Number:

ACETYLENE COMPRESSED GAS: Name:

Other Information: Not reported Material Waste: Material

Map ID MAP FINDINGS

Direction Distance Elevation

vation Site Database(s) EPA ID Number

FRANK'S WELDING SERVICE, INC. (Continued)

S106065832

EDR ID Number

Hazardous Categories 1: FIRE
Hazardous Categories 2: Not reported

 Permit Number:
 139085

 Update Date:
 11/02/2012

 Case Number:
 124-38-9

Name: CARBON DIOXIDE GAS

Other Information: Not reported Material Waste: Material

Hazardous Categories 1: PRESSURE RELEASE

Hazardous Categories 2: Not reported

Permit Number: 139085 Update Date: 11/02/2012 68476-34-6 Case Number: Name: **DIESEL FUEL:** Other Information: Not reported Material Waste: Material Hazardous Categories 1: **FIRE** Hazardous Categories 2: Not reported

 Permit Number:
 139085

 Update Date:
 11/02/2012

 Case Number:
 7782-44-7

Name: OXYGEN COMPRESSED GAS:

Other Information: Not reported Material Waste: Material Hazardous Categories 1: FIRE Hazardous Categories 2: Not reported

Permit Number: 139085 Update Date: 11/02/2012 Case Number: 68476-85-7 Name: PROPANE GAS Not reported Other Information: Not reported Material Waste: Hazardous Categories 1: Not reported Hazardous Categories 2: Not reported

Permit Number: 139085 Update Date: 11/02/2012 Case Number: Not reported

Name: WASTE 221 WASTE OIL & MIXED OIL

Other Information: USED OIL

Material Waste: Waste

Hazardous Categories 1: Not reported

Hazardous Categories 2: Not reported

Permit Number: 139085 Update Date: 11/02/2012 Case Number: Not reported

Name: WASTE 888 USED OIL FILTERS

Other Information: Not reported Material Waste: Waste Hazardous Categories 1: Not reported Hazardous Categories 2: Not reported

MAP FINDINGS Map ID

Direction Distance

EDR ID Number Elevation Site Database(s) **EPA ID Number**

FRANK'S WELDING SERVICE, INC. (Continued)

S106065832

Violations Active Permits:

Permit Number: 139085 11/02/2012 Update Date: Inspection Date: 05/26/2004 Violation Code: 6HV0401

Violation: TRAINING RECORDS UNAVAILABLE

Violation Citation: Personnel training records are not maintained to document compliance

with requirements for current and former employees. CCR

66265.16(d)&(e)

Activity: **ACTIVE**

A2 FRANK'S WELDING SERVICENA INC. 2224 S ESCONDIDO BLVD

FINDS 1023220084

HAZNET

N/A

S113170599

N/A

ESCONDIDO, CA 92025 < 1/8

1 ft.

Site 2 of 6 in cluster A

Relative: FINDS:

Lower

Registry ID: 110065063424 Actual:

613 ft.

Environmental Interest/Information System

STATE MASTER

Click this hyperlink while viewing on your computer to access

additional FINDS: detail in the EDR Site Report.

А3 FRANKS WELDING SERVICE INC

2224 S ESCONDIDO BLVD

< 1/8 1 ft.

ESCONDIDO, CA 92025

Site 3 of 6 in cluster A

HAZNET: Relative: Lower envid:

S113170599 Year: 2000 Actual:

GEPAID: CAP000063644 613 ft.

Contact: Mr James Etem, Pres

Telephone: 7607453711 Mailing Name: Not reported

Mailing Address: 2224 S Escondido Blvd Mailing City, St, Zip: ESCONDIDO, CA 920250000

Gen County: Not reported CAD008252405 TSD EPA ID: TSD County: Not reported

Waste Category: Off-specification, aged or surplus organics

Disposal Method: **Transfer Station**

Tons: 0

Cat Decode: Not reported Method Decode: Not reported Facility County: San Diego

S113170599 envid: Year: 2000

Map ID MAP FINDINGS

Direction Distance

Elevation Site Database(s) EPA ID Number

FRANKS WELDING SERVICE INC (Continued)

S113170599

EDR ID Number

GEPAID: CAP000063644
Contact: Mr James Etem, Pres

Telephone: 7607453711 Mailing Name: Not reported

Mailing Address: 2224 S Escondido Blvd
Mailing City,St,Zip: ESCONDIDO, CA 920250000

Gen County: Not reported
TSD EPA ID: CAT080033681
TSD County: Not reported

Waste Category: Contaminated soil from site clean-up

Disposal Method: Disposal, Land Fill

Tons: 1.8

Cat Decode: Not reported Method Decode: Not reported Facility County: San Diego

envid: \$113170599 Year: 2000

GEPAID: CAP000063644
Contact: Mr James Etem, Pres

Telephone: 7607453711 Mailing Name: Not reported

Mailing Address: 2224 S Escondido Blvd
Mailing City, St, Zip: ESCONDIDO, CA 920250000

Gen County: Not reported
TSD EPA ID: CAT080033681
TSD County: Not reported

Waste Category: Off-specification, aged or surplus organics

Disposal Method: Disposal, Land Fill

Tons: 0.06

Cat Decode: Not reported Method Decode: Not reported Facility County: San Diego

envid: \$113170599 Year: 2000

GEPAID: CAP000063644
Contact: Mr James Etem, Pres

Telephone: 7607453711 Mailing Name: Not reported

Mailing Address: 2224 S Escondido Blvd
Mailing City,St,Zip: ESCONDIDO, CA 920250000

Gen County: Not reported
TSD EPA ID: CAD008252405
TSD County: Not reported

Waste Category: Unspecified organic liquid mixture

Disposal Method: Recycler Tons: 0.37

Cat Decode: Not reported Method Decode: Not reported Facility County: San Diego

Map ID MAP FINDINGS

Direction Distance

Distance EDR ID Number Elevation Site EDR ID Number Database(s) EPA ID Number

A4 CONTINENTAL CLEANERS EDR Hist Cleaner 1018564177
SSW 2250 S ESCONDIDO BLVD N/A

2250 S ESCONDIDO BLVD

N/A
ESCONDIDO, CA 92025

< 1/8 0.036 mi.

190 ft. Site 4 of 6 in cluster A

Relative: EDR Hist Cleaner

Lower

Actual: Year: Name: Type:

613 ft. 1994 QUALITY CLEANERS Garment Pressing And Cleaners' Agents

SUNSHINE CLEANERS Drycleaning Plants, Except Rugs 1995 2001 **CONTINENTAL CLEANERS** Drycleaning Plants, Except Rugs, NEC 2002 CONTINENTAL CLEANERS Drycleaning Plants, Except Rugs, NEC 2003 Drycleaning Plants, Except Rugs, NEC **CONTINENTAL CLEANERS** Drycleaning Plants, Except Rugs, NEC 2004 **CONTINENTAL CLEANERS** 2005 **CONTINENTAL CLEANERS** Drycleaning Plants, Except Rugs, NEC 2006 **CONTINENTAL CLEANERS** Drycleaning Plants, Except Rugs, NEC CONTINENTAL CLEANERS 2007 Drycleaning Plants, Except Rugs, NEC 2008 CONTINENTAL CLEANERS Drycleaning Plants, Except Rugs, NEC Drycleaning Plants, Except Rugs, NEC 2009 **CONTINENTAL CLEANERS** 2010 **CONTINENTAL CLEANERS** Drycleaning Plants, Except Rugs, NEC Drycleaning Plants, Except Rugs, NEC 2011 **CONTINENTAL CLEANERS** 2012 **CONTINENTAL CLEANERS** Drycleaning Plants, Except Rugs, NEC 2013 **CONTINENTAL CLEANERS** Drycleaning Plants, Except Rugs, NEC Drycleaning Plants, Except Rugs, NEC 2014 CONTINENTAL CLEANERS

A5 BROTHERTON PLAZA ENVIROSTOR S106065979
SSW 2250 S ESCONDIDO BL SAN DIEGO CO. SAM N/A

0.036 mi.

< 1/8

190 ft. Site 5 of 6 in cluster A

Relative: ENVIROSTOR:
Lower Facility ID: 37000025

ESCONDIDO, CA 92025

Actual: Status: Refer: 1248 Local Agency

613 ft. Status Date: 03/07/2001

Site Code: Not reported
Site Type: Evaluation
Site Type Detailed: Evaluation
Acres: Not reported

NPL: NO

Regulatory Agencies: NONE SPECIFIED Lead Agency: NONE SPECIFIED Program Manager: Not reported

Supervisor: Referred - Not Assigned Division Branch: Cleanup Cypress

Assembly: 75 Senate: 38

Special Program: Not reported

Restricted Use: NO

Site Mgmt Req: NONE SPECIFIED Funding: Not Applicable Latitude: 33.09456 Longitude: -117.0711

APN: NONE SPECIFIED
Past Use: NONE SPECIFIED
Potential COC: NONE SPECIFIED
Confirmed COC: NONE SPECIFIED
Potential Description: NONE SPECIFIED
Alias Name: T0608141457

CPS-SLIC

San Diego Co. HMMD

Direction Distance

Elevation Site Database(s) EPA ID Number

BROTHERTON PLAZA (Continued)

S106065979

EDR ID Number

Alias Type: GeoTracker Global ID

Alias Name: 37000025

Alias Type: Envirostor ID Number

Completed Info:

Completed Area Name: PROJECT WIDE
Completed Sub Area Name: Not reported
Completed Document Type: SB 1248 Notification

Completed Date: 03/07/2001

Comments: SB 1248 San Diego County

Future Area Name: Not reported Not reported Future Sub Area Name: Not reported Future Document Type: Future Due Date: Not reported Not reported Schedule Area Name: Not reported Schedule Sub Area Name: Schedule Document Type: Not reported Schedule Due Date: Not reported Schedule Revised Date: Not reported

SAN DIEGO CO. SAM:

Case Number: H39422-001

Agency: DEH Site Assessment & Mitigation

Funding: Private - VAP
Facility Type: Soils Only
Facility Status: Closed Case
Date: 4/5/2001
Date Began: 2/26/2001

CPS-SLIC:

Region: STATE

Facility Status: Completed - Case Closed

Status Date: 04/05/2001 Global Id: 04/05/2001 T0608141457

Lead Agency: SAN DIEGO COUNTY LOP

Lead Agency Case Number: H39422-001 Latitude: 33.094542 Longitude: -117.071077

Case Type: Cleanup Program Site

Case Worker: NS

Local Agency: SAN DIEGO COUNTY LOP

RB Case Number: N/A

File Location: Local Agency
Potential Media Affected: Not reported
Potential Contaminants of Concern: Not reported
Site History: Not reported

Click here to access the California GeoTracker records for this facility:

HMMD SAN DIEGO:

Permit Number: 139422
Business Type: Not reported
EPA Id Number: Not reported
APN: 236-390-50-00
Last HMMD Inspection: 01/03/2001

Direction Distance

Elevation Site Database(s) EPA ID Number

BROTHERTON PLAZA (Continued)

S106065979

EDR ID Number

Facility Telephone: Not reported Permit Status: INAC Permit Expiration: Not reported Date Last Updated: 11/02/2012 Facility Owner: Not reported Facility Mailing Address: Not reported Facility Mailing City: Not reported Facility Mailing State: Not reported Facility Mailing Zip: Not reported UST Owner: Not reported Handle Regulated Hazmat: Not reported Own Or Operate UST: Not reported Subject To APSA: Not reported Generate Haz Waste: Not reported Treat Haz Waste: Not reported Generate Medical Waste: Not reported

Permit Number: Not reported Business Type: Not reported EPA Id Number: Not reported APN: Not reported Last HMMD Inspection: Not reported Facility Telephone: 760-480-0028 Permit Status: Permit Renewed Permit Expiration: Not reported Date Last Updated: 03/06/2018 Facility Owner: Not reported

Facility Mailing Address: 2250 S. Escondido Blvd. Ste. 104, ESCONDIDO, CA 92025

Facility Mailing City:

Facility Mailing State:

Not reported

Not reported

Not reported

Not reported

Not reported

UST Owner: N

Handle Regulated Hazmat: Not reported Own Or Operate UST: Not reported Subject To APSA: Not reported

Generate Haz Waste: N Treat Haz Waste: N

Generate Medical Waste: Not reported

Waste and Materials:

Record ID: DEH2003-HUPFP-202565

Permit Status: Permit Renewed

Active Permit: Y

Child Record Id: DEH2016-HWAST-0083506

Trade Secret: N

Hazardous Material Type: Not reported

Last Updated: 2018-03-06T02:31:03.000

Chemical Name: WASTE 902 INFECTIOUS WASTE, SHARPS

Common Name: SHARPS
Case Number: Not reported

Direction Distance

EDR ID Number Elevation Site Database(s) **EPA ID Number**

A6 **PITCHER WAYNE EDR Hist Auto** 1021618618 SSW N/A

2258 S ESCONDIDO BL ESCONDIDO, CA 92025

< 1/8 0.040 mi.

209 ft. Site 6 of 6 in cluster A

Relative: Higher

EDR Hist Auto

Year: Name: Type: Actual: 1971

PITCHER WAYNE Gasoline Service Stations 614 ft. PITCHER WAYNE Gasoline Service Stations 1972

В7 **ARCO SERVICE STATION #194** HIST CORTESE S103644005

SSW 2306 ESCONDIDO

< 1/8 ESCONDIDO, CA 92025

0.084 mi.

445 ft. Site 1 of 8 in cluster B Relative: HIST CORTESE:

Higher Region: CORTESE Facility County Code: 37 Actual: Reg By: **LTNKA** 616 ft.

Reg Id: 9UT2425

S101301616 **B8 ARCO SERVICE STATION #1948** LUST SSW 2306 ESCONDIDO BLVD S N/A

< 1/8 ESCONDIDO, CA 92025

0.084 mi.

445 ft. Site 2 of 8 in cluster B

Local Case:

Relative: LUST REG 9: Higher Region:

Status: Preliminary site assessment underway Actual:

H05186-004

Case Number: 9UT2425 616 ft.

> Gasoline Substance: Qty Leaked: Not reported Abate Method: Not reported Local Agency: San Diego How Found: Tank Closure How Stopped: Close Tank Source: Unknown Cause: Unknown Lead Agency: Local Agency Case Type: Aquifer affected Date Found: 02/06/1990 Date Stopped: 02/06/1990 Confirm Date: 02/06/1990 Submit Workplan: Not reported 08/06/1990 Prelim Assess: Desc Pollution: Not reported

Remed Plan:

Remed Action: Not reported Began Monitor: Not reported Release Date: 01/24/1990 Enforce Date: Not reported Closed Date: Not reported Enforce Type: Not reported N/A

Direction Distance

EDR ID Number Elevation Site Database(s) **EPA ID Number**

ARCO SERVICE STATION #1948 (Continued)

S101301616

N/A

CPS-SLIC

Pilot Program: LOP Basin Number: 905.20 GW Depth: 11'

Beneficial Use: Municipal groundwater use

NPDES Number: Not reported

Priority: 2B

File Dispn: Not reported

Interim Remedial Actions: Yes

Cleanup and Abatement order Number: Not reported Waste Discharge Requirement Number: Not reported

В9 **VARSO GAS** UST U003789207

2306 S ESCONDIDO BLVD SSW ESCONDIDO, CA 92025 < 1/8

0.084 mi.

445 ft. Site 3 of 8 in cluster B

Relative: UST:

Higher 37-000-208004 Facility ID:

Permitting Agency: San Diego County Department of Environmental Health Actual:

Latitude: 33.09387 616 ft. Longitude: -117.07139

> Facility ID: H05186

Permitting Agency: SAN DIEGO COUNTY

Latitude: 33.095221 Longitude: -117.070036

B10 **BLUE RIBBON INVESTMENTS INC** LUST S105693311 SAN DIEGO CO. SAM N/A

SSW 2306 S ESCONDIDO BL ESCONDIDO, CA 92025 < 1/8

0.084 mi. **HAZNET** SAN DIEGO CO LOP 445 ft. Site 4 of 8 in cluster B

Relative: LUST:

Higher SAN DIEGO COUNTY LOP Lead Agency: Case Type: LUST Cleanup Site Actual:

Geo Track: http://geotracker.waterboards.ca.gov/profile_report.asp?global_id=T0607301190 616 ft.

Global Id: T0607301190 33.0939521 Latitude: Longitude: -117.0714622 Status: Open - Remediation 03/02/1990 Status Date:

Case Worker: ΕP RB Case Number: 9UT2425

Local Agency: SAN DIEGO COUNTY LOP

File Location: Local Agency H05186-004 Local Case Number:

Potential Media Affect: Aquifer used for drinking water supply

Potential Contaminants of Concern: Gasoline

Site History: Environmental assessments have been conducted on and off-site since

December 1989, resulting in the installation of 16 groundwater monitoring and two air sparging wells. The site data indicates the western and southwestern portions of the site appear to be the main source areas of hydrocarbon impact. Remedial options are currently be

assessed and evaluated for this site, and additional remedition

Direction Distance

EDR ID Number Elevation Site Database(s) **EPA ID Number**

BLUE RIBBON INVESTMENTS INC (Continued)

S105693311

activities are expected to be implemented. Please see the Environmental Data tab for additional site specific data.

LUST:

Global Id: T0607301190

Contact Type: Local Agency Caseworker

ED PAREDES Contact Name:

Organization Name: SAN DIEGO COUNTY LOP

P.O. Box 129261 Address: City: SAN DIEGO

Email: ed.paredes@sdcounty.ca.gov

Phone Number: 8585056806

LUST:

Global Id: T0607301190 Action Type: **ENFORCEMENT** Date: 09/22/2011

Action: Technical Correspondence / Assistance / Other

T0607301190 Global Id: Action Type: **ENFORCEMENT** Date: 05/30/2013

Action: Technical Correspondence / Assistance / Other

Global Id: T0607301190 Action Type: **ENFORCEMENT** Date: 07/15/2009 Action: Letter - Notice

Global Id: T0607301190 **ENFORCEMENT** Action Type: Date: 02/13/2015

Action: Technical Correspondence / Assistance / Other

Global Id: T0607301190 **RESPONSE** Action Type: Date: 01/30/2011

Action: Monitoring Report - Semi-Annually

Global Id: T0607301190 Action Type: **ENFORCEMENT** Date: 07/07/2017

Action: **Email Correspondence**

Global Id: T0607301190 Action Type: Other Date: 02/06/1990 Action: Leak Began

Global Id: T0607301190 Action Type: **RESPONSE** Date: 02/12/2015

Action: Monitoring Report - Semi-Annually

Global Id: T0607301190 Action Type: **RESPONSE** Date: 04/29/2009

Direction Distance

Elevation Site Database(s) EPA ID Number

BLUE RIBBON INVESTMENTS INC (Continued)

S105693311

EDR ID Number

Action: Monitoring Report - Semi-Annually

 Global Id:
 T0607301190

 Action Type:
 RESPONSE

 Date:
 01/05/2016

 Action:
 Correspondence

 Global Id:
 T0607301190

 Action Type:
 ENFORCEMENT

 Date:
 02/04/2010

Action: Technical Correspondence / Assistance / Other

Global Id: T0607301190
Action Type: ENFORCEMENT
Date: 10/26/2016

Action: Technical Correspondence / Assistance / Other

 Global Id:
 T0607301190

 Action Type:
 RESPONSE

 Date:
 04/20/2016

Action: Email Correspondence

 Global Id:
 T0607301190

 Action Type:
 ENFORCEMENT

 Date:
 07/26/2013

Action: Technical Correspondence / Assistance / Other

Global Id: T0607301190
Action Type: RESPONSE
Date: 01/30/2010

Action: Monitoring Report - Semi-Annually

Global Id: T0607301190
Action Type: RESPONSE
Date: 01/30/2016

Action: Monitoring Report - Semi-Annually

Global Id: T0607301190
Action Type: ENFORCEMENT
Date: 01/30/1990

Action: Notice of Responsibility

Global Id: T0607301190
Action Type: RESPONSE
Date: 11/10/2008

Action: Monitoring Report - Semi-Annually

 Global Id:
 T0607301190

 Action Type:
 RESPONSE

 Date:
 07/30/2010

Action: Monitoring Report - Semi-Annually

 Global Id:
 T0607301190

 Action Type:
 RESPONSE

 Date:
 07/30/2011

Action: Monitoring Report - Semi-Annually

Direction Distance

Elevation Site Database(s) EPA ID Number

BLUE RIBBON INVESTMENTS INC (Continued)

S105693311

EDR ID Number

Global Id: T0607301190
Action Type: RESPONSE
Date: 01/30/2017

Action: Monitoring Report - Semi-Annually

 Global Id:
 T0607301190

 Action Type:
 RESPONSE

 Date:
 07/17/2017

 Action:
 Correspondence

 Global Id:
 T0607301190

 Action Type:
 RESPONSE

 Date:
 01/30/2013

Action: Monitoring Report - Semi-Annually

Global Id: T0607301190
Action Type: RESPONSE
Date: 04/22/2011

Action: CAP/RAP - Feasibility Study Report - Regulator Responded

Global Id: T0607301190
Action Type: RESPONSE
Date: 11/21/2011

Action: Other Report / Document - Regulator Responded

Global Id: T0607301190
Action Type: RESPONSE
Date: 08/04/2015

Action: Monitoring Report - Semi-Annually

 Global Id:
 T0607301190

 Action Type:
 RESPONSE

 Date:
 07/30/2013

Action: Monitoring Report - Semi-Annually

 Global Id:
 T0607301190

 Action Type:
 RESPONSE

 Date:
 07/15/2015

Action: Well Destruction Workplan - Regulator Responded

 Global Id:
 T0607301190

 Action Type:
 RESPONSE

 Date:
 03/31/2012

Action: Site Assessment Report - Regulator Responded

Global Id: T0607301190
Action Type: RESPONSE
Date: 01/30/2018

Action: Monitoring Report - Semi-Annually

Global Id: T0607301190
Action Type: RESPONSE
Date: 01/30/2014

Action: Monitoring Report - Semi-Annually

Global Id: T0607301190
Action Type: RESPONSE

Direction Distance

EDR ID Number Elevation Site Database(s) **EPA ID Number**

BLUE RIBBON INVESTMENTS INC (Continued)

S105693311

07/30/2016 Date:

Action: Monitoring Report - Semi-Annually

Global Id: T0607301190 Action Type: **RESPONSE** Date: 07/30/2017

Action: Monitoring Report - Semi-Annually

Global Id: T0607301190 Action Type: **RESPONSE** 07/30/2014 Date:

Monitoring Report - Semi-Annually - Regulator Responded Action:

Global Id: T0607301190 Action Type: **RESPONSE** Date: 02/12/2015

CAP/RAP - Other Report - Regulator Responded Action:

Global Id: T0607301190 Action Type: **ENFORCEMENT** Date: 03/15/2010

Action: Technical Correspondence / Assistance / Other

Global Id: T0607301190 Action Type: Other 02/06/1990 Date: Action: Leak Discovery

Global Id: T0607301190 Action Type: Other 01/24/1990 Date: Action: Leak Reported

Global Id: T0607301190 **RESPONSE** Action Type: Date: 10/04/2007

Action: Site Assessment Report

T0607301190 Global Id: Action Type: **RESPONSE** Date: 10/26/2016

Correspondence - Regulator Responded Action:

Global Id: T0607301190 Action Type: **ENFORCEMENT** Date: 06/17/2015

Action: Technical Correspondence / Assistance / Other

Global Id: T0607301190 Action Type: **ENFORCEMENT** Date: 08/06/2008

Action: Technical Correspondence / Assistance / Other

Global Id: T0607301190 Action Type: **ENFORCEMENT** Date: 01/31/2012

Action: Technical Correspondence / Assistance / Other

Direction Distance

Elevation Site Database(s) EPA ID Number

BLUE RIBBON INVESTMENTS INC (Continued)

S105693311

EDR ID Number

Global Id: T0607301190
Action Type: RESPONSE
Date: 01/30/2012

Action: Monitoring Report - Semi-Annually

 Global Id:
 T0607301190

 Action Type:
 RESPONSE

 Date:
 12/07/2009

Action: Soil and Water Investigation Workplan

 Global Id:
 T0607301190

 Action Type:
 Other

 Date:
 02/06/1990

 Action:
 Leak Stopped

Global Id: T0607301190
Action Type: RESPONSE
Date: 07/03/2017

Action: Email Correspondence - Regulator Responded

Global Id: T0607301190
Action Type: RESPONSE
Date: 07/30/2012

Action: Monitoring Report - Semi-Annually

LUST:

Global Id: T0607301190

Status: Open - Case Begin Date

Status Date: 01/24/1990

Global Id: T0607301190
Status: Open - Remediation

Status Date: 03/02/1990

SAN DIEGO CO. SAM:

Case Number: H05186-001

Agency: DEH Site Assessment & Mitigation

Funding:Non BillableFacility Type:Failed Integrity TestFacility Status:Closed CaseDate:9/24/1987Date Began:8/7/1986

Case Number: H05186-002

Agency: DEH Site Assessment & Mitigation

Funding: Non Billable
Facility Type: Failed Integrity Test
Facility Status: Closed Case
Date: 6/9/1988
Date Began: 3/3/1988

Case Number: H05186-003

Agency: DEH Site Assessment & Mitigation

Funding: Non Billable
Facility Type: Failed Integrity Test

Direction Distance

Elevation Site Database(s) EPA ID Number

BLUE RIBBON INVESTMENTS INC (Continued)

S105693311

EDR ID Number

Facility Status: Closed Case
Date: 11/27/1989
Date Began: 8/18/1989

Case Number: H05186-004

Agency: DEH Site Assessment & Mitigation

Funding: LOP - State Fund

Facility Type: Drinking Water Aquifer Impacted

Facility Status: Remedial Investigation

Date: 3/2/1990 Date Began: 2/6/1990

CPS-SLIC:

Region: STATE

Facility Status: Completed - Case Closed

 Status Date:
 09/24/1987

 Global Id:
 T0608119285

Lead Agency: SAN DIEGO COUNTY LOP

Lead Agency Case Number: H05186-001 Latitude: 33.093893 Longitude: -117.071389

Case Type: Cleanup Program Site

Case Worker:

Local Agency:

RB Case Number:

File Location:

Potential Media Affected:

Potential Contaminants of Concern:

Site History:

Not reported

Not reported

Not reported

Not reported

Not reported

Click here to access the California GeoTracker records for this facility:

Region: STATE

Facility Status: Completed - Case Closed

 Status Date:
 11/27/1989

 Global Id:
 T0608177469

Lead Agency: SAN DIEGO COUNTY LOP

Lead Agency Case Number: H05186-003 Latitude: 33.093893 Longitude: -117.071389

Case Type: Cleanup Program Site

Case Worker:

Local Agency:

RB Case Number:

File Location:

Potential Media Affected:

Not reported

Not reported

Local Agency

Under Investigation

Potential Contaminants of Concern: Gasoline
Site History: Not reported

Click here to access the California GeoTracker records for this facility:

Region: STATE

Facility Status: Completed - Case Closed

 Status Date:
 06/09/1988

 Global Id:
 T0608107392

Lead Agency: SAN DIEGO COUNTY LOP

Lead Agency Case Number: H05186-002

Direction Distance

Elevation Site Database(s) EPA ID Number

BLUE RIBBON INVESTMENTS INC (Continued)

S105693311

EDR ID Number

Latitude: 33.093893 Longitude: -117.071389

Case Type: Cleanup Program Site

Case Worker: Not reported
Local Agency: Not reported
RB Case Number: Not reported
File Location: Local Agency
Potential Media Affected: Not reported
Potential Contaminants of Concern: Not reported
Site History: Not reported

Click here to access the California GeoTracker records for this facility:

HAZNET:

envid: \$105693311 Year: 2016 GEPAID: CAL000400733

Contact: NICHOLAS MATTI
Telephone: 7607431915
Mailing Name: Not reported

Mailing Address: 2306 S ESCONDIDO BLVD Mailing City,St,Zip: ESCONDIDO, CA 92025

Gen County: San Diego
TSD EPA ID: CAT080013352
TSD County: Los Angeles

Waste Category: Unspecified oil-containing waste

Disposal Method: Other Recovery Of Reclamation For Reuse Including Acid Regeneration,

Organics Recovery Ect

Tons: 0.72975

Cat Decode: Unspecified oil-containing waste

Method Decode: Other Recovery Of Reclamation For Reuse Including Acid Regeneration,

Organics Recovery Ect

Facility County: San Diego

 envid:
 \$105693311

 Year:
 2016

 GEPAID:
 CAL000400733

 Contact:
 NICHOLAS MATTI

 Telephone:
 7607431915

 Mailing Name:
 Not reported

Mailing Address: 2306 S ESCONDIDO BLVD Mailing City, St, Zip: ESCONDIDO, CA 92025

Gen County: San Diego TSD EPA ID: AZR000515924

TSD County: 99

Waste Category: Other organic solids

Disposal Method: Storage, Bulking, And/Or Transfer Off Site--No Treatment/Reovery

(H010-H129) Or (H131-H135)

Tons: 0.05

Cat Decode: Other organic solids

Method Decode: Storage, Bulking, And/Or Transfer Off Site--No Treatment/Reovery

(H010-H129) Or (H131-H135)

Facility County: San Diego

SAN DIEGO CO LOP:

Record ID: DEH1990-LSAM-H05186-004

Direction Distance

Elevation Site Database(s) EPA ID Number

03/02/1990

BLUE RIBBON INVESTMENTS INC (Continued)

Lead Agency Date:

Y MapCoord:

S105693311

EDR ID Number

 Record Status:
 Open

 Opened Date:
 01/24/1990

 Parcel Number:
 238-141-32-00

Case Type: LOP - Local Oversight Program

Historical Name: ARCO 1948
SWRCB Global ID: T0607301190
Funding: S - LOP State Fund
Lead Agency: DEH/SAM

Census Tract: 207.08 Community: Escondido **ESCONDIDO** Jurisdiction: Watershed Basin Number: 905.21 Water Purveyor: **ESCONDIDO ESCONDIDO** Fire Agency: Thomas Bros Map Page Grid: 1130 A 6 Latitude: 33.0938723 Longitude: -117.0713848 X MapCoord: 6310104.071 Y MapCoord: 1978780.826

Record ID: DEH1986-LSAM-H05186-001

Record Status: Completed 08/07/1986 Opened Date: 238-141-32-00 Parcel Number: Case Type: Not reported Historical Name: ARCO SWRCB Global ID: T0608119285 Funding: N - Non-Billable DEH/SAM Lead Agency: Lead Agency Date: 08/07/1986 Census Tract: 207.08 Community: Escondido Jurisdiction: **ESCONDIDO** Watershed Basin Number: 905.21 **ESCONDIDO** Water Purveyor: Fire Agency: **ESCONDIDO** Thomas Bros Map Page Grid: 1130 A 6 Latitude: 33.0938723 Longitude: -117.0713848 X MapCoord: 6310104.071

Record ID: DEH1988-LSAM-H05186-002

1978780.826

Completed Record Status: Opened Date: 03/03/1988 Parcel Number: 238-141-32-00 Case Type: Not reported Historical Name: DAVID V TOLLISON SWRCB Global ID: T0608107392 N - Non-Billable Funding: Lead Agency: DEH/SAM Lead Agency Date: 03/03/1988 Census Tract: 207.08 Community: Escondido Jurisdiction: **ESCONDIDO** Watershed Basin Number: 905.21

Direction Distance

EDR ID Number Elevation Site Database(s) **EPA ID Number**

BLUE RIBBON INVESTMENTS INC (Continued)

S105693311

Water Purveyor: **ESCONDIDO** Fire Agency: **ESCONDIDO** Thomas Bros Map Page Grid: 1130 A 6 Latitude: 33.0938723 Longitude: -117.0713848 X MapCoord: 6310104.071 Y MapCoord: 1978780.826

Record ID: DEH1989-LSAM-H05186-003

Record Status: Completed 08/18/1989 Opened Date: 238-141-32-00 Parcel Number: Case Type: Not reported Historical Name: **ARCO** SWRCB Global ID: T0608177469 Funding: N - Non-Billable Lead Agency: DEH/SAM Lead Agency Date: 08/18/1989 Census Tract: 207.08 Community: Escondido Jurisdiction: **ESCONDIDO** Watershed Basin Number: 905.21 **ESCONDIDO** Water Purveyor: Fire Agency: **ESCONDIDO** Thomas Bros Map Page Grid: 1130 A 6 Latitude: 33.0938723

Longitude: -117.0713848 X MapCoord: 6310104.071 Y MapCoord: 1978780.826

Not reported

B11 **ARCO AM PM** SWEEPS UST S106922778

2306 S ESCONDIDO BLVD 1948 SSW ESCONDIDO, CA 92025 < 1/8

0.084 mi.

445 ft. Site 5 of 8 in cluster B

Relative: SWEEPS UST: Higher Status:

5186 Comp Number: Actual: Not reported Number: 616 ft. Board Of Equalization: 44-000506 Referral Date: Not reported Action Date: Not reported Not reported Created Date: Not reported Owner Tank Id:

> SWRCB Tank Id: 37-000-005186-000001

Not reported Tank Status: 4000 Capacity: Active Date: Not reported Tank Use: M.V. FUEL **PRODUCT** STG: **REG UNLEADED** Content:

Number Of Tanks:

Status: Not reported Comp Number: 5186 Number: Not reported Board Of Equalization: 44-000506

N/A

Direction Distance

Elevation Site Database(s) EPA ID Number

ARCO AM PM (Continued)

S106922778

EDR ID Number

Referral Date: Not reported
Action Date: Not reported
Created Date: Not reported
Owner Tank Id: Not reported

SWRCB Tank Id: 37-000-005186-000002

Tank Status: Not reported
Capacity: 4000
Active Date: Not reported
Tank Use: M.V. FUEL
STG: PRODUCT
Content: REG UNLEADED
Number Of Tanks: Not reported

Status: Not reported Comp Number: 5186 Number: Not reported Board Of Equalization: 44-000506 Referral Date: Not reported Action Date: Not reported Created Date: Not reported Owner Tank Id: Not reported

SWRCB Tank Id: 37-000-005186-000003

Tank Status: Not reported
Capacity: 6000
Active Date: Not reported
Tank Use: M.V. FUEL
STG: PRODUCT
Content: LEADED
Number Of Tanks: Not reported

Status: Not reported Comp Number: 5186

Number: Not reported
Board Of Equalization: 44-000506
Referral Date: Not reported
Action Date: Not reported
Created Date: Not reported
Owner Tank Id: Not reported

SWRCB Tank Id: 37-000-005186-000004

Tank Status: Not reported
Capacity: 6000
Active Date: Not reported
Tank Use: M.V. FUEL
STG: PRODUCT
Content: REG UNLEADED
Number Of Tanks: Not reported

Status: Not reported Comp Number: 5186 Number: Not reported 44-000506 Board Of Equalization: Referral Date: Not reported Not reported Action Date: Created Date: Not reported Owner Tank Id: Not reported

SWRCB Tank Id: 37-000-005186-000005

Tank Status: Not reported

Direction Distance

EDR ID Number Elevation Site Database(s) **EPA ID Number**

ARCO AM PM (Continued)

S106922778

Capacity: 280

Not reported Active Date: Tank Use: PETROLEUM STG: WASTE Content: Not reported Number Of Tanks: Not reported

Status: Active Comp Number: 5186 Number:

44-000506 Board Of Equalization: Referral Date: Not reported 06-26-92 Action Date: Created Date: 02-29-88 Owner Tank Id: Not reported

SWRCB Tank Id: 37-000-005186-000006

Tank Status: Α 10000 Capacity: Active Date: Not reported M.V. FUEL Tank Use:

STG:

Content: **REG UNLEADED**

Number Of Tanks:

Status: Active Comp Number: 5186 Number:

Board Of Equalization: 44-000506 Referral Date: Not reported 06-26-92 Action Date: Created Date: 02-29-88 Owner Tank Id: Not reported

SWRCB Tank Id: 37-000-005186-000007

Tank Status: 10000 Capacity: Active Date: Not reported Tank Use: M.V. FUEL

STG:

REG UNLEADED Content: Number Of Tanks: Not reported

Status: Active Comp Number: 5186 Number:

Board Of Equalization: 44-000506 Referral Date: Not reported Action Date: 06-26-92 Created Date: 02-29-88 Owner Tank Id: Not reported

37-000-005186-000008 SWRCB Tank Id:

Tank Status: Α Capacity: 10000 Not reported Active Date: Tank Use: M.V. FUEL

STG:

Content: **REG UNLEADED** Number Of Tanks: Not reported

Direction Distance

EDR ID Number Elevation Site Database(s) **EPA ID Number**

ARCO AM PM (Continued) S106922778

Status: Active 5186 Comp Number: Number: 9

Board Of Equalization: 44-000506 Referral Date: Not reported 06-26-92 Action Date: Created Date: 02-29-88 Owner Tank Id: Not reported

SWRCB Tank Id: 37-000-005186-000009

Tank Status: 10000 Capacity: Active Date: Not reported M.V. FUEL Tank Use: STG:

Content: **LEADED** Number Of Tanks: Not reported

HIST UST U001571405 B12 **DAVID V TOLLISON** SSW 2306 S ESCONDIDO BLVD ESCONDIDO, CA 92025 < 1/8

Not reported

0.084 mi.

616 ft.

445 ft. Site 6 of 8 in cluster B

HIST UST: Relative: Higher File Number: URL: Actual:

Not reported Region: STATE Facility ID: 00000026676 Facility Type: Gas Station Other Type: Not reported Contact Name: Not reported Telephone: 000000000

Owner Name: ARCO PETROLEUM PRODUCTS CO. 515 SOUTH FLOWER STREET Owner Address: Owner City, St, Zip: LOS ANGELES, CA 90071

Total Tanks: 0004

Tank Num: 001 Container Num: 000000001 Year Installed: 1967 Tank Capacity: 00004000 Tank Used for: **PRODUCT** Type of Fuel: **UNLEADED** Container Construction Thickness: 0000167

Leak Detection: Stock Inventor, 10

Tank Num: 002 Container Num: 0000000002 Year Installed: 1967 Tank Capacity: 00004000 Tank Used for: **PRODUCT** Type of Fuel: **UNLEADED** Container Construction Thickness: 0000167

Leak Detection: Stock Inventor, 10

Tank Num: 003

Container Num: 000000003 Year Installed: 1967

N/A

Direction Distance

EDR ID Number Elevation Site Database(s) **EPA ID Number**

DAVID V TOLLISON (Continued)

U001571405

Tank Capacity: 00006000 Tank Used for: **PRODUCT** Type of Fuel: **REGULAR** Container Construction Thickness: 0000240

Leak Detection: Stock Inventor, 10

Tank Num: 004

000000004 Container Num: Year Installed: 1973 Tank Capacity: 00006000 Tank Used for: **PRODUCT** Type of Fuel: **PREMIUM** Container Construction Thickness: 0000240

Leak Detection: Stock Inventor, 10

B13 **EDR Hist Auto** 1021118335 MITCHELL JEFFERY L N/A

SSW 2306 S ESCONDIDO BL ESCONDIDO, CA 92025 < 1/8

0.084 mi.

445 ft. Site 7 of 8 in cluster B

Relative: Higher

616 ft.

EDR Hist Auto

Year: Name: Type: Actual:

1969 MITCHELL JEFFERY L Gasoline Service Stations MITCHELL JEFFERY L Gasoline Service Stations 1970 1971 MITCHELL JEFFERY L Gasoline Service Stations

1982 **TOLLISON ARCO Grocery Stores** 1983 **Grocery Stores TOLLISON ARCO** 1985 **TOLLISON ARCO Grocery Stores** 1986 **TOLLISON ARCO Grocery Stores** 1987 **TOLLISON ARCO Grocery Stores**

Gasoline Service Stations 2003 AM PM MINI MARKET Gasoline Service Stations 2004 AM PM MINI MARKET 2011 SALAM AUDESH ZORA Gasoline Service Stations 2012 SALAM AUDESH ZORA **Gasoline Service Stations** 2013 SALAM AUDESH ZORA **Gasoline Service Stations** 2014 SALAM AUDESH ZORA Gasoline Service Stations

B14 ARCO GASOLINE STATION Notify 65 S100178478 SSW 2306 SO. ESCONDIDO BLVD. N/A

< 1/8 ESCONDIDO, CA 92025

0.084 mi.

445 ft. Site 8 of 8 in cluster B

Relative: NOTIFY 65:

Higher Date Reported: Not reported Staff Initials: Not reported Actual: Board File Number: Not reported 616 ft.

Facility Type: Not reported Discharge Date: Not reported Issue Date: Not reported Incident Description: Not reported

Direction Distance

EDR ID Number Elevation Site Database(s) **EPA ID Number**

15 **LIFT STATION 3** Notify 65 S100178215 N/A

2045 SO. ESCONDIDO BLVD. North 1/8-1/4 ESCONDIDO, CA 92025

0.214 mi. 1128 ft.

NOTIFY 65: Relative:

Higher Date Reported: Not reported Not reported Staff Initials: Actual: Not reported Board File Number: 617 ft. Facility Type: Not reported

Discharge Date: Not reported Issue Date: Not reported Incident Description: Not reported

CENTAX HOMES, VACANT LOT SAN DIEGO CO. SAM 16 S109118205 **CPS-SLIC** N/A

SW 0 CITRICADO

1/4-1/2 ESCONDIDO, CA 92025

0.275 mi. 1450 ft.

Relative: SAN DIEGO CO. SAM:

Higher Case Number: H39670-001

Agency: **DEH Site Assessment & Mitigation** Actual:

Funding: ΧV 637 ft.

Facility Type: Soils Only

Facility Status: Preliminary Assessment

5/10/2005 Date: Date Began: Not reported

CPS-SLIC:

Region: STATE

Facility Status: Completed - Case Closed

Status Date: 01/30/2013 T06019712312 Global Id:

Lead Agency: SAN DIEGO COUNTY LOP

Lead Agency Case Number: H39670-001 Latitude: 33.091726 Longitude: -117.073818

Cleanup Program Site Case Type:

Case Worker:

Local Agency: SAN DIEGO COUNTY LOP

RB Case Number: Not reported File Location: Local Agency

Potential Media Affected: Soil

Potential Contaminants of Concern: Waste Oil / Motor / Hydraulic / Lubricating

Site History: Refer to "Site Maps/Documents" tab for Closure Letter.

Click here to access the California GeoTracker records for this facility:

Direction Distance

Elevation Site Database(s) EPA ID Number

17 CENTEX HOMES LUST \$107619756

SSW 2500 S ESCONDIDO BLVD SAN DIEGO CO. SAM N/A

1/4-1/2 ESCONDIDO, CA 92025 SAN DIEGO CO LOP

0.346 mi. 1826 ft.

Relative: LUST:

Lower Lead Agency: SAN DIEGO COUNTY LOP

Actual: Case Type: LUST Cleanup Site

592 ft. Geo Track: http://geotracker.waterboards.ca.gov/profile_report.asp?global_id=T06019718811

Global Id: T06019718811 Latitude: 33.090092 Longitude: -117.071904

Status: Completed - Case Closed

Status Date: 03/15/2007
Case Worker: EM
RB Case Number: Not reported

Local Agency: SAN DIEGO COUNTY LOP

File Location: Local Agency
Local Case Number: 205479-001
Potential Media Affect: Not reported
Potential Contaminants of Concern: Not reported
Site History: Not reported

LUST:

Global Id: T06019718811

Contact Type: Local Agency Caseworker

Contact Name: EWAN MOFFAT

Organization Name: SAN DIEGO COUNTY LOP

Address: P.O. Box 129261 City: San Diego

Email: ewan.moffat@sdcounty.ca.gov

Phone Number: Not reported

LUST:

Global Id: T06019718811
Action Type: ENFORCEMENT
Date: 07/19/2005

Action: Notice of Responsibility

LUST:

Global Id: T06019718811

Status: Open - Case Begin Date

Status Date: 07/05/2005

Global Id: T06019718811

Status: Completed - Case Closed

Status Date: 03/15/2007

SAN DIEGO CO. SAM:

Case Number: 2546108

Agency: DEH Site Assessment & Mitigation

Funding: LOP - Federal Fund

Facility Type: Soils Only
Facility Status: Closed Case
Date: 3/15/2007
Date Began: 6/30/2005

EDR ID Number

Direction Distance

EDR ID Number Elevation Site Database(s) **EPA ID Number**

CENTEX HOMES (Continued)

S107619756

SAN DIEGO CO LOP:

DEH2005-LSAM-205479-001 Record ID:

Record Status: Completed Opened Date: 06/30/2005 Parcel Number: 238-152-19-00

LOP - Local Oversight Program Case Type:

Historical Name: **CENTEX HOMES** SWRCB Global ID: T06019718811 Funding: F - LOP Federal Fund Lead Agency: DEH/SAM

Lead Agency Date: 07/05/2005 Census Tract: Not reported Community: Not reported Jurisdiction: Not reported Watershed Basin Number: Not reported Not reported Water Purveyor: Fire Agency: Not reported Thomas Bros Map Page Grid: Not reported Latitude: Not reported Longitude: Not reported

X MapCoord: Not reported Y MapCoord: Not reported

18 **INTERCAL EQUITIES INC** ΝE **2021 HELEN WY** 1/4-1/2 ESCONDIDO, CA 92025

CPS-SLIC SWEEPS UST HIST CORTESE

LUST

S100733047

N/A

0.403 mi. 2128 ft.

Relative: LUST REG 9: Higher Region:

Status: Case Closed Actual: 9UT848 Case Number: 717 ft. Local Case: H24711-001 **Boiler Fuel** Substance:

Qty Leaked:

Abate Method: Not reported Local Agency: San Diego How Found: Tank Closure How Stopped: Close Tank Source: Tank Cause: Corrosion Lead Agency: Local Agency Case Type: Soil only Date Found: 11/06/1987 11/06/1987 Date Stopped:

Confirm Date: 11 Submit Workplan: Not reported 11/25/1987 Prelim Assess:

Desc Pollution: Not reported Remed Plan: Remed Action: Not reported Began Monitor: Not reported Release Date: 11/25/1987 Enforce Date: Not reported Closed Date: 1/25/88 Enforce Type: Not reported

Direction Distance

Elevation Site Database(s) EPA ID Number

INTERCAL EQUITIES INC (Continued)

S100733047

EDR ID Number

Pilot Program: LOP
Basin Number: 905.23
GW Depth: Not reported
Beneficial Use: Not reported
NPDES Number: Not reported

Priority: Low priority. Priority ranking can change over time.

File Dispn: File discarded, case closed
Interim Remedial Actions: Yes
Cleanup and Abatement order Number: Not reported
Waste Discharge Requirement Number: Not reported

CPS-SLIC:

Region: STATE

Facility Status: Completed - Case Closed

 Status Date:
 01/25/1988

 Global Id:
 T0607303094

Lead Agency: SAN DIEGO COUNTY LOP

Lead Agency Case Number:H24711-001Latitude:33.1006298Longitude:-117.066318

Case Type: Cleanup Program Site

Case Worker: Not reported Local Agency: Not reported RB Case Number: 9UT848 File Location: Local Agency

Potential Media Affected: Soil

Potential Contaminants of Concern: Heating Oil / Fuel Oil

Site History: Not reported

Click here to access the California GeoTracker records for this facility:

SWEEPS UST:

Status: Not reported 24711 Comp Number: Number: Not reported Board Of Equalization: Not reported Referral Date: Not reported Action Date: Not reported Created Date: Not reported Owner Tank Id: Not reported

SWRCB Tank Id: 37-000-024711-000001

Tank Status: Not reported

Capacity: 250

Active Date: Not reported Tank Use: PETROLEUM STG: PRODUCT Content: Not reported

Number Of Tanks: 1

Status: Active Comp Number: 24711 Number: 9

Board Of Equalization: Not reported Referral Date: Not reported Action Date: 06-26-92 Created Date: 02-29-88

Direction Distance

EDR ID Number Elevation Site Database(s) **EPA ID Number**

INTERCAL EQUITIES INC (Continued)

S100733047

Owner Tank Id: Not reported SWRCB Tank Id: Not reported Not reported Tank Status: Capacity: Not reported Active Date: Not reported Not reported Tank Use: STG: Not reported Content: Not reported Number Of Tanks: Not reported

HIST CORTESE:

CORTESE Region: Facility County Code: 37 LTNKA Reg By: Reg Id: 9UT848

C19 2698 SO. ESCONDIDO BLVD Notify 65 S100178375 South

PS NO2 N/A

ESCONDIDO, CA 1/2-1

0.513 mi.

2708 ft. Site 1 of 2 in cluster C

NOTIFY 65: Relative: Lower

Date Reported: Not reported Staff Initials: Not reported Actual: Board File Number: Not reported 561 ft.

Facility Type: Not reported Discharge Date: Not reported Not reported Issue Date: Incident Description: Not reported

C20 2698 SO. ESCONDIDO BLVD. Notify 65 S100178374 N/A

South PS NO2

1/2-1 ESCONDIDO, CA

0.513 mi.

Site 2 of 2 in cluster C 2708 ft.

NOTIFY 65: Relative: Lower

Date Reported: Not reported Staff Initials: Not reported Actual: Board File Number: Not reported 561 ft.

Facility Type: Not reported Discharge Date: Not reported Issue Date: Not reported Incident Description: Not reported

Direction Distance

Elevation Site Database(s) **EPA ID Number**

21 **CAMP ESCONDIDO ENVIROSTOR** S107736023 WNW N/A

1/2-1 ESCONDIDO, CA

0.784 mi. 4142 ft.

Relative: **ENVIROSTOR:**

Higher 80000213 Facility ID:

Inactive - Needs Evaluation Status: Actual: Status Date: 07/01/2005 687 ft.

Site Code: Not reported Site Type: Military Evaluation **FUDS**

Site Type Detailed: Acres: Not reported NPL: NO Regulatory Agencies: **SMBRP** Lead Agency: **SMBRP** Program Manager: Not reported Supervisor: Douglas Bautista Division Branch: Cleanup Cypress

Assembly: 75 38 Senate:

Special Program: Not reported

Restricted Use: NO

Site Mgmt Req: NONE SPECIFIED

Funding: **DERA** 33.10027 Latitude: Longitude: -117.0836

APN: NONE SPECIFIED Past Use: NONE SPECIFIED Potential COC: Explosives (UXO, MEC NONE SPECIFIED Confirmed COC: Potential Description: NONE SPECIFIED Alias Name: CA99799F539800

Alias Type: Federal Facility ID Alias Name: J09CA0277 **INPR** Alias Type:

Alias Name: 80000213

Envirostor ID Number Alias Type:

Completed Info:

Not reported Completed Area Name: Completed Sub Area Name: Not reported Not reported Completed Document Type: Completed Date: Not reported Comments: Not reported

Future Area Name: Not reported Not reported Future Sub Area Name: Future Document Type: Not reported Not reported Future Due Date: Not reported Schedule Area Name: Schedule Sub Area Name: Not reported Not reported Schedule Document Type: Schedule Due Date: Not reported Not reported Schedule Revised Date:

EDR ID Number

Direction Distance

Distance Elevation Site EDR ID Number Database(s) EPA ID Number

22 NEW URBAN WEST/ESCONDIDO SITE ENVIROSTOR S115779966
WSW 815 HAMILTON LANE VCP N/A

WSW 815 HAMILTON LANE 1/2-1 ESCONDIDO, CA 92069

0.856 mi. 4521 ft.

Relative: ENVIROSTOR:

 Lower
 Facility ID:
 60001961

 Actual:
 Status:
 Active

 608 ft.
 Status Date:
 12/11/2013

 Site Code:
 401654

Site Type: Voluntary Cleanup
Site Type Detailed: Voluntary Cleanup

Acres: 42
NPL: NO
Regulatory Agencies: SMBRP
Lead Agency: SMBRP
Program Manager: Poonam Acharya
Supervisor: Emad Yemut

Division Branch: Southern California Schools & Brownfields Outreach

Assembly: 75 Senate: 38

Special Program: CLRRA Liability Immunity (AB 389)

Restricted Use: NO

Site Mgmt Req: NONE SPECIFIED Funding: Responsible Party 33.08890 Latitude: Longitude: -117.0833 APN: 238-110-25-00 Past Use: NONE SPECIFIED Potential COC: NONE SPECIFIED Confirmed COC: NONE SPECIFIED

Potential Description: NONE SPECIFIED
Alias Name: Escondido Site
Alias Type: Alternate Name
Alias Name: Oak Creek
Alias Type: Alternate Name
Alias Name: 238-110-25-00

Alias Type: APN Alias Name: 401654

Alias Type: Project Code (Site Code)

Alias Name: 60001961

Alias Type: Envirostor ID Number

Completed Info:

Completed Area Name: PROJECT WIDE Completed Sub Area Name: Not reported

Completed Document Type: CEQA - Responsible Agency Review

Completed Date: 11/02/2015

Comments: SOF was Final and Signed on 11/2/2015

Completed Area Name: PROJECT WIDE Completed Sub Area Name: Not reported

Completed Document Type: CEQA - Responsible Agency Review

Completed Date: 09/25/2014

Comments: DTSC comments on Draft EIR that was sent out to the link here for

download: https://www.escondido.org/oak-creek.aspx

Completed Area Name: PROJECT WIDE Completed Sub Area Name: Not reported

Direction Distance

Elevation Site Database(s) EPA ID Number

NEW URBAN WEST/ESCONDIDO SITE (Continued)

S115779966

EDR ID Number

Completed Document Type: Annual Oversight Cost Estimate

Completed Date: 10/29/2015

Comments: FY 1516 Cost Estimate Letter.

Completed Area Name: PROJECT WIDE Completed Sub Area Name: Not reported

Completed Document Type: Amendment - Order/Agreement

Completed Date: 05/07/2018

Comments: AAI has been negotiated and finalized by DTSC. DTSC requested Mr.

walker Keith (RP's Legal) on May 7th to submit a complete and updated AAI for the new party entering into the Assignment and Assumption Agreement. DTSC was informed with an email reply on the same day that

it will be provided to DTSC when available.

Completed Area Name: PROJECT WIDE Completed Sub Area Name: Not reported

Completed Document Type: CEQA - Responsible Agency Review

Completed Date: 11/04/2015 Comments: NOD was filed.

Completed Area Name: PROJECT WIDE Completed Sub Area Name: Not reported

Completed Document Type: California Land Reuse and Revitalization Agreement

Completed Date: 12/11/2013

Comments: Fully Executed CLRRA Agreement with Escondido Oak Pond, LLC.

Completed Area Name: PROJECT WIDE Completed Sub Area Name: Not reported

Completed Document Type: CEQA - Responsible Agency Review

Completed Date: 11/02/2015

Comments: SOF was Final and Signed on 11/2/2015

Completed Area Name: PROJECT WIDE
Completed Sub Area Name: Not reported
Completed Document Type: Phase 1
Completed Date: 02/19/2014

Comments: Comments on Phase 2 report were sent out and RPs were asked to submit

Site Assessment Work Plan incorporating these comments for further

site investigation.

Completed Area Name: PROJECT WIDE Completed Sub Area Name: Not reported

Completed Document Type: Remedial Investigation / Feasibility Study

Completed Date: 08/13/2014
Comments: Not reported

Completed Area Name: PROJECT WIDE Completed Sub Area Name: Not reported

Completed Document Type: Site Characterization Report

Completed Date: 07/01/2015 Comments: Not reported

Completed Area Name: PROJECT WIDE
Completed Sub Area Name: Not reported
Completed Document Type: Public Notice
Completed Date: 06/30/2015
Comments: Not reported

Direction Distance

Elevation Site Database(s) EPA ID Number

NEW URBAN WEST/ESCONDIDO SITE (Continued)

S115779966

EDR ID Number

Completed Area Name: PROJECT WIDE
Completed Sub Area Name: Not reported
Completed Document Type: Fieldwork
Completed Date: 09/04/2014

Comments: comment was sent to RP in email with a recommendation to re mobilize

for ground water sampling.

Completed Area Name: PROJECT WIDE
Completed Sub Area Name: Not reported
Completed Document Type: Community Profile
Completed Date: 05/05/2015

Comments: community profile was finalized.

Completed Area Name: PROJECT WIDE Completed Sub Area Name: Not reported

Completed Document Type: AB 389 Response Plan

Completed Date: 11/02/2015 Comments: Not reported

Completed Area Name: PROJECT WIDE Completed Sub Area Name: Not reported

Completed Document Type: California Land Reuse and Revitalization Agreement

Completed Date: 12/03/2013

Comments: Notification of Intent letter was sent to Water Quality Control Board

and County of San Diego.

Completed Area Name: PROJECT WIDE Completed Sub Area Name: Not reported

Completed Document Type: Annual Oversight Cost Estimate

Completed Date: 07/17/2014
Comments: Not reported

Future Area Name: PROJECT WIDE
Future Sub Area Name: Not reported
Future Document Type: Certification
Future Due Date: 2019

Future Area Name: PROJECT WIDE
Future Sub Area Name: Not reported
Future Document Type: Land Use Restriction

Future Due Date: 2019

Schedule Area Name: PROJECT WIDE Schedule Sub Area Name: Not reported

Schedule Document Type: Removal Action Completion Report

Schedule Due Date: 03/05/2019
Schedule Revised Date: Not reported

VCP:

Facility ID: 60001961
Site Type: Voluntary Cleanup
Site Type Detail: Voluntary Cleanup
Site Mgmt. Req.: NONE SPECIFIED

Acres: 42
National Priorities List: NO
Cleanup Oversight Agencies: SMBRP
Lead Agency: SMBRP

Lead Agency Description: DTSC - Site Cleanup Program

Project Manager: Poonam Acharya

Direction Distance

Elevation Site Database(s) EPA ID Number

NEW URBAN WEST/ESCONDIDO SITE (Continued)

S115779966

EDR ID Number

Supervisor: Emad Yemut

Division Branch: Southern California Schools & Brownfields Outreach

 Site Code:
 401654

 Assembly:
 75

 Senate:
 38

Special Programs Code: CLRRA Liability Immunity (AB 389)

Status: Active
Status Date: 12/11/2013
Restricted Use: NO

Funding: Responsible Party 33.08890 / -117.0833 Lat/Long: APN: 238-110-25-00 Past Use: NONE SPECIFIED Potential COC: NONE SPECIFIED Confirmed COC: NONE SPECIFIED Potential Description: NONE SPECIFIED Alias Name: Escondido Site Alias Type: Alternate Name Alias Name: Oak Creek Alias Type: Alternate Name Alias Name: 238-110-25-00 Alias Type: APN

Alias Name: 401654

Alias Type: Project Code (Site Code)

Alias Name: 60001961

Alias Type: Envirostor ID Number

Completed Info:

Completed Area Name: PROJECT WIDE Completed Sub Area Name: Not reported

Completed Document Type: CEQA - Responsible Agency Review

Completed Date: 11/02/2015

Comments: SOF was Final and Signed on 11/2/2015

Completed Area Name: PROJECT WIDE Completed Sub Area Name: Not reported

Completed Document Type: CEQA - Responsible Agency Review

Completed Date: 09/25/2014

Comments: DTSC comments on Draft EIR that was sent out to the link here for

download: https://www.escondido.org/oak-creek.aspx

Completed Area Name: PROJECT WIDE Completed Sub Area Name: Not reported

Completed Document Type: Annual Oversight Cost Estimate

Completed Date: 10/29/2015

Comments: FY 1516 Cost Estimate Letter.

Completed Area Name: PROJECT WIDE Completed Sub Area Name: Not reported

Completed Document Type: Amendment - Order/Agreement

Completed Date: 05/07/2018

Comments: AAI has been negotiated and finalized by DTSC. DTSC requested Mr.

walker Keith (RP's Legal) on May 7th to submit a complete and updated AAI for the new party entering into the Assignment and Assumption Agreement. DTSC was informed with an email reply on the same day that

it will be provided to DTSC when available.

Completed Area Name: PROJECT WIDE

Direction Distance

Elevation Site Database(s) EPA ID Number

NEW URBAN WEST/ESCONDIDO SITE (Continued)

S115779966

EDR ID Number

Completed Sub Area Name: Not reported

Completed Document Type: CEQA - Responsible Agency Review

Completed Date: 11/04/2015 Comments: NOD was filed.

Completed Area Name: PROJECT WIDE Completed Sub Area Name: Not reported

Completed Document Type: California Land Reuse and Revitalization Agreement

Completed Date: 12/11/2013

Comments: Fully Executed CLRRA Agreement with Escondido Oak Pond, LLC.

Completed Area Name: PROJECT WIDE Completed Sub Area Name: Not reported

Completed Document Type: CEQA - Responsible Agency Review

Completed Date: 11/02/2015

Comments: SOF was Final and Signed on 11/2/2015

Completed Area Name: PROJECT WIDE
Completed Sub Area Name: Not reported
Completed Document Type: Phase 1
Completed Date: 02/19/2014

Comments: Comments on Phase 2 report were sent out and RPs were asked to submit

Site Assessment Work Plan incorporating these comments for further

site investigation.

Completed Area Name: PROJECT WIDE Completed Sub Area Name: Not reported

Completed Document Type: Remedial Investigation / Feasibility Study

Completed Date: 08/13/2014 Comments: Not reported

Completed Area Name: PROJECT WIDE Completed Sub Area Name: Not reported

Completed Document Type: Site Characterization Report

Completed Date: 07/01/2015 Comments: Not reported

Completed Area Name: PROJECT WIDE
Completed Sub Area Name: Not reported
Completed Document Type: Public Notice
Completed Date: 06/30/2015
Comments: Not reported

Completed Area Name: PROJECT WIDE
Completed Sub Area Name: Not reported
Completed Document Type: Fieldwork
Completed Date: 09/04/2014

Comments: comment was sent to RP in email with a recommendation to re mobilize

for ground water sampling.

Completed Area Name: PROJECT WIDE
Completed Sub Area Name: Not reported
Completed Document Type: Community Profile
Completed Date: 05/05/2015

Comments: community profile was finalized.

Completed Area Name: PROJECT WIDE

Direction Distance

EDR ID Number Elevation Site Database(s) **EPA ID Number**

NEW URBAN WEST/ESCONDIDO SITE (Continued)

S115779966

Completed Sub Area Name: Not reported

AB 389 Response Plan Completed Document Type:

Completed Date: 11/02/2015 Comments: Not reported

Completed Area Name: PROJECT WIDE Completed Sub Area Name: Not reported

Completed Document Type: California Land Reuse and Revitalization Agreement

Completed Date: 12/03/2013

Comments: Notification of Intent letter was sent to Water Quality Control Board

and County of San Diego.

PROJECT WIDE Completed Area Name: Completed Sub Area Name: Not reported

Completed Document Type: Annual Oversight Cost Estimate

Completed Date: 07/17/2014 Comments: Not reported

Future Area Name: PROJECT WIDE Future Sub Area Name: Not reported Future Document Type: Certification Future Due Date: 2019 PROJECT WIDE Future Area Name: Future Sub Area Name: Not reported

Future Document Type: Land Use Restriction

Future Due Date: 2019

Schedule Area Name: PROJECT WIDE Schedule Sub Area Name: Not reported

Schedule Document Type: Removal Action Completion Report

03/05/2019 Schedule Due Date: Schedule Revised Date: Not reported

ENVIROSTOR \$106797690

23 **VACANT LOT** NNW 1401 SOUTH ESCONDIDO BLVD.

ESCONDIDO, CA 92025 1/2-1

0.887 mi. 4684 ft.

ENVIROSTOR: Relative:

Higher 37000038 Facility ID:

Status: Refer: 1248 Local Agency Actual:

Status Date: 06/06/2001 662 ft. Site Code: Not reported Site Type: Evaluation

Site Type Detailed: Evaluation Acres: Not reported NPL: NO

Regulatory Agencies: NONE SPECIFIED Lead Agency: NONE SPECIFIED Program Manager: Not reported

Supervisor: Referred - Not Assigned Division Branch: Cleanup Cypress

Assembly: 75 Senate: 38

Special Program: Not reported

Restricted Use: NO

NONE SPECIFIED Site Mgmt Req: Funding: Not Applicable

N/A

Map ID MAP FINDINGS Direction

Distance

Elevation Site Database(s) EPA ID Number

VACANT LOT (Continued) S106797690

Latitude: 33.10800 Longitude: -117.0759

APN: NONE SPECIFIED
Past Use: NONE SPECIFIED
Potential COC: NONE SPECIFIED
Confirmed COC: NONE SPECIFIED
Potential Description: NONE SPECIFIED
Alias Name: T0608138784
Alias Type: GeoTracker Global ID

Alias Name: 37000038

Alias Type: Envirostor ID Number

Completed Info:

Completed Area Name: PROJECT WIDE
Completed Sub Area Name: Not reported
Completed Document Type: SB 1248 Notification

Completed Date: 06/06/2001

Comments: SB 1248 San Diego County

Future Area Name: Not reported Future Sub Area Name: Not reported Future Document Type: Not reported Future Due Date: Not reported Schedule Area Name: Not reported Schedule Sub Area Name: Not reported Not reported Schedule Document Type: Schedule Due Date: Not reported Schedule Revised Date: Not reported

EDR ID Number

Count: 4 records. ORPHAN SUMMARY

City	EDR ID	Site Name	Site Address	Zip	Database(s)
ESCONDIDO	S109349420	DIXON DAM	DIXON DAM @ LAKE DIXON SPILLWA		SWF/LF
ESCONDIDO	S104750573	INTERCAL EQUITIES INC	2021 HELEN WY	92025	SAN DIEGO CO. SAM, San Diego Co.
					HMMD
ESCONDIDO	1000710152	SANTA YSABEL CREEK GROUNDWATER CON	1.5 MILES SE OF ESCONDIDO	92025	SEMS
ESCONDIDO	S107540209		PALMS INN @ 2650 S ESCONDIDO B	92025	CDL

To maintain currency of the following federal and state databases, EDR contacts the appropriate governmental agency on a monthly or quarterly basis, as required.

Number of Days to Update: Provides confirmation that EDR is reporting records that have been updated within 90 days from the date the government agency made the information available to the public.

STANDARD ENVIRONMENTAL RECORDS

Federal NPL site list

NPL: National Priority List

National Priorities List (Superfund). The NPL is a subset of CERCLIS and identifies over 1,200 sites for priority cleanup under the Superfund Program. NPL sites may encompass relatively large areas. As such, EDR provides polygon coverage for over 1,000 NPL site boundaries produced by EPA's Environmental Photographic Interpretation Center (EPIC) and regional EPA offices.

Date of Government Version: 07/17/2018 Source: EPA Date Data Arrived at EDR: 08/09/2018 Telephone: N/A

Last EDR Contact: 08/09/2018 Date Made Active in Reports: 09/07/2018

Number of Days to Update: 29 Next Scheduled EDR Contact: 10/15/2018 Data Release Frequency: Quarterly

NPL Site Boundaries

EPA's Environmental Photographic Interpretation Center (EPIC)

Telephone: 202-564-7333

EPA Region 1 EPA Region 6

Telephone 617-918-1143 Telephone: 214-655-6659

EPA Region 3 EPA Region 7

Telephone 215-814-5418 Telephone: 913-551-7247

EPA Region 4 **EPA Region 8**

Telephone 404-562-8033 Telephone: 303-312-6774

EPA Region 5 EPA Region 9

Telephone 312-886-6686 Telephone: 415-947-4246

EPA Region 10

Telephone 206-553-8665

Proposed NPL: Proposed National Priority List Sites

A site that has been proposed for listing on the National Priorities List through the issuance of a proposed rule in the Federal Register. EPA then accepts public comments on the site, responds to the comments, and places on the NPL those sites that continue to meet the requirements for listing.

Date of Government Version: 07/17/2018 Date Data Arrived at EDR: 08/09/2018

Date Made Active in Reports: 09/07/2018

Number of Days to Update: 29

Source: EPA Telephone: N/A

Last EDR Contact: 08/09/2018

Next Scheduled EDR Contact: 10/15/2018 Data Release Frequency: Quarterly

NPL LIENS: Federal Superfund Liens

Federal Superfund Liens. Under the authority granted the USEPA by CERCLA of 1980, the USEPA has the authority to file liens against real property in order to recover remedial action expenditures or when the property owner received notification of potential liability. USEPA compiles a listing of filed notices of Superfund Liens.

Date of Government Version: 10/15/1991 Date Data Arrived at EDR: 02/02/1994 Date Made Active in Reports: 03/30/1994

Number of Days to Update: 56

Source: EPA

Telephone: 202-564-4267 Last EDR Contact: 08/15/2011

Next Scheduled EDR Contact: 11/28/2011 Data Release Frequency: No Update Planned

Federal Delisted NPL site list

Delisted NPL: National Priority List Deletions

The National Oil and Hazardous Substances Pollution Contingency Plan (NCP) establishes the criteria that the EPA uses to delete sites from the NPL. In accordance with 40 CFR 300.425.(e), sites may be deleted from the NPL where no further response is appropriate.

Date of Government Version: 07/17/2018 Date Data Arrived at EDR: 08/09/2018 Date Made Active in Reports: 09/07/2018

Number of Days to Update: 29

Source: EPA Telephone: N/A

Last EDR Contact: 08/09/2018

Next Scheduled EDR Contact: 10/15/2018
Data Release Frequency: Quarterly

Federal CERCLIS list

FEDERAL FACILITY: Federal Facility Site Information listing

A listing of National Priority List (NPL) and Base Realignment and Closure (BRAC) sites found in the Comprehensive Environmental Response, Compensation and Liability Information System (CERCLIS) Database where EPA Federal Facilities Restoration and Reuse Office is involved in cleanup activities.

Date of Government Version: 11/07/2016 Date Data Arrived at EDR: 01/05/2017 Date Made Active in Reports: 04/07/2017

Number of Days to Update: 92

Source: Environmental Protection Agency Telephone: 703-603-8704 Last EDR Contact: 07/06/2018

Next Scheduled EDR Contact: 10/15/2018
Data Release Frequency: Varies

SEMS: Superfund Enterprise Management System

SEMS (Superfund Enterprise Management System) tracks hazardous waste sites, potentially hazardous waste sites, and remedial activities performed in support of EPA's Superfund Program across the United States. The list was formerly know as CERCLIS, renamed to SEMS by the EPA in 2015. The list contains data on potentially hazardous waste sites that have been reported to the USEPA by states, municipalities, private companies and private persons, pursuant to Section 103 of the Comprehensive Environmental Response, Compensation, and Liability Act (CERCLA). This dataset also contains sites which are either proposed to or on the National Priorities List (NPL) and the sites which are in the screening and assessment phase for possible inclusion on the NPL.

Date of Government Version: 07/17/2018
Date Data Arrived at EDR: 08/09/2018
Date Made Active in Reports: 09/07/2018
Number of Days to Lindate: 29

Number of Days to Update: 29

Source: EPA Telephone: 800-424-9346 Last EDR Contact: 08/09/2018

Next Scheduled EDR Contact: 10/29/2018 Data Release Frequency: Quarterly

Federal CERCLIS NFRAP site list

SEMS-ARCHIVE: Superfund Enterprise Management System Archive

SEMS-ARCHIVE (Superfund Enterprise Management System Archive) tracks sites that have no further interest under the Federal Superfund Program based on available information. The list was formerly known as the CERCLIS-NFRAP, renamed to SEMS ARCHIVE by the EPA in 2015. EPA may perform a minimal level of assessment work at a site while it is archived if site conditions change and/or new information becomes available. Archived sites have been removed and archived from the inventory of SEMS sites. Archived status indicates that, to the best of EPA's knowledge, assessment at a site has been completed and that EPA has determined no further steps will be taken to list the site on the National Priorities List (NPL), unless information indicates this decision was not appropriate or other considerations require a recommendation for listing at a later time. The decision does not necessarily mean that there is no hazard associated with a given site; it only means that based upon available information, the location is not judged to be potential NPL site.

Date of Government Version: 07/17/2018 Date Data Arrived at EDR: 08/09/2018 Date Made Active in Reports: 09/07/2018

Number of Days to Update: 29

Source: EPA

Telephone: 800-424-9346 Last EDR Contact: 08/09/2018

Next Scheduled EDR Contact: 10/29/2018 Data Release Frequency: Quarterly

Federal RCRA CORRACTS facilities list

CORRACTS: Corrective Action Report

CORRACTS identifies hazardous waste handlers with RCRA corrective action activity.

Date of Government Version: 03/01/2018 Date Data Arrived at EDR: 03/28/2018 Date Made Active in Reports: 06/22/2018

Number of Days to Update: 86

Source: EPA

Telephone: 800-424-9346 Last EDR Contact: 09/19/2018

Next Scheduled EDR Contact: 01/07/2019 Data Release Frequency: Quarterly

Federal RCRA non-CORRACTS TSD facilities list

RCRA-TSDF: RCRA - Treatment, Storage and Disposal

RCRAInfo is EPA's comprehensive information system, providing access to data supporting the Resource Conservation and Recovery Act (RCRA) of 1976 and the Hazardous and Solid Waste Amendments (HSWA) of 1984. The database includes selective information on sites which generate, transport, store, treat and/or dispose of hazardous waste as defined by the Resource Conservation and Recovery Act (RCRA). Transporters are individuals or entities that move hazardous waste from the generator offsite to a facility that can recycle, treat, store, or dispose of the waste. TSDFs treat, store, or dispose of the waste.

Date of Government Version: 03/01/2018 Date Data Arrived at EDR: 03/28/2018 Date Made Active in Reports: 06/22/2018

Number of Days to Update: 86

Source: Environmental Protection Agency

Telephone: (415) 495-8895 Last EDR Contact: 09/19/2018

Next Scheduled EDR Contact: 01/07/2019 Data Release Frequency: Quarterly

Federal RCRA generators list

RCRA-LQG: RCRA - Large Quantity Generators

RCRAInfo is EPA's comprehensive information system, providing access to data supporting the Resource Conservation and Recovery Act (RCRA) of 1976 and the Hazardous and Solid Waste Amendments (HSWA) of 1984. The database includes selective information on sites which generate, transport, store, treat and/or dispose of hazardous waste as defined by the Resource Conservation and Recovery Act (RCRA). Large quantity generators (LQGs) generate over 1,000 kilograms (kg) of hazardous waste, or over 1 kg of acutely hazardous waste per month.

Date of Government Version: 03/01/2018 Date Data Arrived at EDR: 03/28/2018 Date Made Active in Reports: 06/22/2018

Number of Days to Update: 86

Source: Environmental Protection Agency Telephone: (415) 495-8895

Last EDR Contact: 09/19/2018

Next Scheduled EDR Contact: 01/07/2019 Data Release Frequency: Quarterly

RCRA-SQG: RCRA - Small Quantity Generators

RCRAInfo is EPA's comprehensive information system, providing access to data supporting the Resource Conservation and Recovery Act (RCRA) of 1976 and the Hazardous and Solid Waste Amendments (HSWA) of 1984. The database includes selective information on sites which generate, transport, store, treat and/or dispose of hazardous waste as defined by the Resource Conservation and Recovery Act (RCRA). Small quantity generators (SQGs) generate between 100 kg and 1,000 kg of hazardous waste per month.

Date of Government Version: 03/01/2018 Date Data Arrived at EDR: 03/28/2018 Date Made Active in Reports: 06/22/2018

Number of Days to Update: 86

Source: Environmental Protection Agency

Telephone: (415) 495-8895 Last EDR Contact: 09/19/2018

Next Scheduled EDR Contact: 01/07/2019
Data Release Frequency: Quarterly

RCRA-CESQG: RCRA - Conditionally Exempt Small Quantity Generators

RCRAInfo is EPA's comprehensive information system, providing access to data supporting the Resource Conservation and Recovery Act (RCRA) of 1976 and the Hazardous and Solid Waste Amendments (HSWA) of 1984. The database includes selective information on sites which generate, transport, store, treat and/or dispose of hazardous waste as defined by the Resource Conservation and Recovery Act (RCRA). Conditionally exempt small quantity generators (CESQGs) generate less than 100 kg of hazardous waste, or less than 1 kg of acutely hazardous waste per month.

Date of Government Version: 03/01/2018 Date Data Arrived at EDR: 03/28/2018 Date Made Active in Reports: 06/22/2018

Number of Days to Update: 86

Source: Environmental Protection Agency

Telephone: (415) 495-8895 Last EDR Contact: 09/19/2018

Next Scheduled EDR Contact: 01/07/2019 Data Release Frequency: Quarterly

Federal institutional controls / engineering controls registries

LUCIS: Land Use Control Information System

LUCIS contains records of land use control information pertaining to the former Navy Base Realignment and Closure properties.

Date of Government Version: 05/14/2018 Date Data Arrived at EDR: 05/18/2018 Date Made Active in Reports: 07/20/2018

Number of Days to Update: 63

Source: Department of the Navy Telephone: 843-820-7326 Last EDR Contact: 07/16/2018

Next Scheduled EDR Contact: 11/26/2018 Data Release Frequency: Varies

US ENG CONTROLS: Engineering Controls Sites List

A listing of sites with engineering controls in place. Engineering controls include various forms of caps, building foundations, liners, and treatment methods to create pathway elimination for regulated substances to enter environmental media or effect human health.

Date of Government Version: 07/31/2018 Date Data Arrived at EDR: 08/28/2018 Date Made Active in Reports: 09/14/2018

Number of Days to Update: 17

Source: Environmental Protection Agency

Telephone: 703-603-0695 Last EDR Contact: 08/28/2018

Next Scheduled EDR Contact: 12/10/2018 Data Release Frequency: Varies

US INST CONTROL: Sites with Institutional Controls

A listing of sites with institutional controls in place. Institutional controls include administrative measures, such as groundwater use restrictions, construction restrictions, property use restrictions, and post remediation care requirements intended to prevent exposure to contaminants remaining on site. Deed restrictions are generally required as part of the institutional controls.

Date of Government Version: 07/31/2018 Date Data Arrived at EDR: 08/28/2018 Date Made Active in Reports: 09/14/2018

Number of Days to Update: 17

Source: Environmental Protection Agency

Telephone: 703-603-0695 Last EDR Contact: 08/28/2018

Next Scheduled EDR Contact: 12/10/2018

Data Release Frequency: Varies

Federal ERNS list

ERNS: Emergency Response Notification System

Emergency Response Notification System. ERNS records and stores information on reported releases of oil and hazardous

substances.

Date of Government Version: 06/18/2018 Date Data Arrived at EDR: 06/27/2018 Date Made Active in Reports: 09/14/2018

Number of Days to Update: 79

Source: National Response Center, United States Coast Guard

Telephone: 202-267-2180 Last EDR Contact: 09/25/2018

Next Scheduled EDR Contact: 01/07/2019 Data Release Frequency: Quarterly

State- and tribal - equivalent NPL

RESPONSE: State Response Sites

Identifies confirmed release sites where DTSC is involved in remediation, either in a lead or oversight capacity.

These confirmed release sites are generally high-priority and high potential risk.

Date of Government Version: 07/30/2018 Date Data Arrived at EDR: 07/31/2018 Date Made Active in Reports: 09/07/2018

Number of Days to Update: 38

Source: Department of Toxic Substances Control

Telephone: 916-323-3400 Last EDR Contact: 07/31/2018

Next Scheduled EDR Contact: 11/12/2018
Data Release Frequency: Quarterly

State- and tribal - equivalent CERCLIS

ENVIROSTOR: EnviroStor Database

The Department of Toxic Substances Control's (DTSC's) Site Mitigation and Brownfields Reuse Program's (SMBRP's) EnviroStor database identifes sites that have known contamination or sites for which there may be reasons to investigate further. The database includes the following site types: Federal Superfund sites (National Priorities List (NPL)); State Response, including Military Facilities and State Superfund; Voluntary Cleanup; and School sites. EnviroStor provides similar information to the information that was available in CalSites, and provides additional site information, including, but not limited to, identification of formerly-contaminated properties that have been released for reuse, properties where environmental deed restrictions have been recorded to prevent inappropriate land uses, and risk characterization information that is used to assess potential impacts to public health and the environment at contaminated sites.

Date of Government Version: 07/30/2018 Date Data Arrived at EDR: 07/31/2018 Date Made Active in Reports: 09/07/2018

Number of Days to Update: 38

Source: Department of Toxic Substances Control

Telephone: 916-323-3400 Last EDR Contact: 07/31/2018

Next Scheduled EDR Contact: 11/12/2018 Data Release Frequency: Quarterly

State and tribal landfill and/or solid waste disposal site lists

SWF/LF (SWIS): Solid Waste Information System

Active, Closed and Inactive Landfills. SWF/LF records typically contain an inventory of solid waste disposal facilities or landfills. These may be active or inactive facilities or open dumps that failed to meet RCRA Section 4004 criteria for solid waste landfills or disposal sites.

Date of Government Version: 08/08/2018 Date Data Arrived at EDR: 08/10/2018 Date Made Active in Reports: 08/24/2018

Number of Days to Update: 14

Source: Department of Resources Recycling and Recovery

Telephone: 916-341-6320 Last EDR Contact: 08/10/2018

Next Scheduled EDR Contact: 11/26/2018 Data Release Frequency: Quarterly

State and tribal leaking storage tank lists

LUST REG 7: Leaking Underground Storage Tank Case Listing

Leaking Underground Storage Tank locations. Imperial, Riverside, San Diego, Santa Barbara counties.

Date of Government Version: 02/26/2004 Date Data Arrived at EDR: 02/26/2004 Date Made Active in Reports: 03/24/2004

Number of Days to Update: 27

Source: California Regional Water Quality Control Board Colorado River Basin Region (7)

Telephone: 760-776-8943 Last EDR Contact: 08/01/2011

Next Scheduled EDR Contact: 11/14/2011 Data Release Frequency: No Update Planned

LUST: Leaking Underground Fuel Tank Report (GEOTRACKER)

Leaking Underground Storage Tank (LUST) Sites included in GeoTracker. GeoTracker is the Water Boards data management system for sites that impact, or have the potential to impact, water quality in California, with emphasis on groundwater.

Date of Government Version: 06/11/2018 Date Data Arrived at EDR: 06/13/2018 Date Made Active in Reports: 07/17/2018

Number of Days to Update: 34

Source: State Water Resources Control Board

Telephone: see region list Last EDR Contact: 09/12/2018

Next Scheduled EDR Contact: 12/24/2018 Data Release Frequency: Quarterly

LUST REG 9: Leaking Underground Storage Tank Report

Orange, Riverside, San Diego counties. For more current information, please refer to the State Water Resources Control Board's LUST database.

Date of Government Version: 03/01/2001 Date Data Arrived at EDR: 04/23/2001 Date Made Active in Reports: 05/21/2001

Number of Days to Update: 28

Source: California Regional Water Quality Control Board San Diego Region (9)

Telephone: 858-637-5595 Last EDR Contact: 09/26/2011

Next Scheduled EDR Contact: 01/09/2012 Data Release Frequency: No Update Planned

LUST REG 8: Leaking Underground Storage Tanks

California Regional Water Quality Control Board Santa Ana Region (8). For more current information, please refer to the State Water Resources Control Board's LUST database.

Date of Government Version: 02/14/2005 Date Data Arrived at EDR: 02/15/2005 Date Made Active in Reports: 03/28/2005

Number of Days to Update: 41

Source: California Regional Water Quality Control Board Santa Ana Region (8)

Telephone: 909-782-4496 Last EDR Contact: 08/15/2011

Next Scheduled EDR Contact: 11/28/2011 Data Release Frequency: Varies

LUST REG 6V: Leaking Underground Storage Tank Case Listing

Leaking Underground Storage Tank locations. Inyo, Kern, Los Angeles, Mono, San Bernardino counties.

Date of Government Version: 06/07/2005 Date Data Arrived at EDR: 06/07/2005 Date Made Active in Reports: 06/29/2005

Number of Days to Update: 22

Source: California Regional Water Quality Control Board Victorville Branch Office (6)

Telephone: 760-241-7365 Last EDR Contact: 09/12/2011

Next Scheduled EDR Contact: 12/26/2011 Data Release Frequency: No Update Planned

LUST REG 6L: Leaking Underground Storage Tank Case Listing

For more current information, please refer to the State Water Resources Control Board's LUST database.

Date of Government Version: 09/09/2003 Date Data Arrived at EDR: 09/10/2003 Date Made Active in Reports: 10/07/2003

Number of Days to Update: 27

Source: California Regional Water Quality Control Board Lahontan Region (6)

Telephone: 530-542-5572 Last EDR Contact: 09/12/2011

Next Scheduled EDR Contact: 12/26/2011 Data Release Frequency: No Update Planned

LUST REG 5: Leaking Underground Storage Tank Database

Leaking Underground Storage Tank locations. Alameda, Alpine, Amador, Butte, Colusa, Contra Costa, Calveras, El Dorado, Fresno, Glenn, Kern, Kings, Lake, Lassen, Madera, Mariposa, Merced, Modoc, Napa, Nevada, Placer, Plumas, Sacramento, San Joaquin, Shasta, Solano, Stanislaus, Sutter, Tehama, Tulare, Tuolumne, Yolo, Yuba counties.

Date of Government Version: 07/01/2008 Date Data Arrived at EDR: 07/22/2008 Date Made Active in Reports: 07/31/2008

Number of Days to Update: 9

Source: California Regional Water Quality Control Board Central Valley Region (5)

Telephone: 916-464-4834 Last EDR Contact: 07/01/2011

Next Scheduled EDR Contact: 10/17/2011 Data Release Frequency: No Update Planned

LUST REG 4: Underground Storage Tank Leak List

Los Angeles, Ventura counties. For more current information, please refer to the State Water Resources Control

Board's LUST database.

Date of Government Version: 09/07/2004 Date Data Arrived at EDR: 09/07/2004 Date Made Active in Reports: 10/12/2004

Number of Days to Update: 35

Source: California Regional Water Quality Control Board Los Angeles Region (4)

Telephone: 213-576-6710 Last EDR Contact: 09/06/2011

Next Scheduled EDR Contact: 12/19/2011
Data Release Frequency: No Update Planned

LUST REG 3: Leaking Underground Storage Tank Database

Leaking Underground Storage Tank locations. Monterey, San Benito, San Luis Obispo, Santa Barbara, Santa Cruz counties.

Date of Government Version: 05/19/2003 Date Data Arrived at EDR: 05/19/2003 Date Made Active in Reports: 06/02/2003

Number of Days to Update: 14

Source: California Regional Water Quality Control Board Central Coast Region (3)

Telephone: 805-542-4786 Last EDR Contact: 07/18/2011

Next Scheduled EDR Contact: 10/31/2011
Data Release Frequency: No Update Planned

LUST REG 2: Fuel Leak List

Leaking Underground Storage Tank locations. Alameda, Contra Costa, Marin, Napa, San Francisco, San Mateo, Santa

Clara, Solano, Sonoma counties.

Date of Government Version: 09/30/2004 Date Data Arrived at EDR: 10/20/2004 Date Made Active in Reports: 11/19/2004

Number of Days to Update: 30

Source: California Regional Water Quality Control Board San Francisco Bay Region (2)

Telephone: 510-622-2433 Last EDR Contact: 09/19/2011

Next Scheduled EDR Contact: 01/02/2012 Data Release Frequency: Quarterly

LUST REG 1: Active Toxic Site Investigation

Del Norte, Humboldt, Lake, Mendocino, Modoc, Siskiyou, Sonoma, Trinity counties. For more current information,

please refer to the State Water Resources Control Board's LUST database.

Date of Government Version: 02/01/2001 Date Data Arrived at EDR: 02/28/2001 Date Made Active in Reports: 03/29/2001

Number of Days to Update: 29

Source: California Regional Water Quality Control Board North Coast (1)

Telephone: 707-570-3769 Last EDR Contact: 08/01/2011

Next Scheduled EDR Contact: 11/14/2011 Data Release Frequency: No Update Planned

INDIAN LUST R8: Leaking Underground Storage Tanks on Indian Land

LUSTs on Indian land in Colorado, Montana, North Dakota, South Dakota, Utah and Wyoming.

Date of Government Version: 04/25/2018 Date Data Arrived at EDR: 05/18/2018 Date Made Active in Reports: 07/20/2018

Number of Days to Update: 63

Source: EPA Region 8 Telephone: 303-312-6271 Last EDR Contact: 07/27/2018

Next Scheduled EDR Contact: 11/05/2018 Data Release Frequency: Varies

INDIAN LUST R9: Leaking Underground Storage Tanks on Indian Land LUSTs on Indian land in Arizona, California, New Mexico and Nevada

Date of Government Version: 04/10/2018 Date Data Arrived at EDR: 05/18/2018 Date Made Active in Reports: 07/20/2018

Number of Days to Update: 63

Source: Environmental Protection Agency

Telephone: 415-972-3372 Last EDR Contact: 07/27/2018

Next Scheduled EDR Contact: 11/05/2018 Data Release Frequency: Varies

INDIAN LUST R7: Leaking Underground Storage Tanks on Indian Land LUSTs on Indian land in Iowa, Kansas, and Nebraska

Date of Government Version: 04/24/2018 Date Data Arrived at EDR: 05/18/2018 Date Made Active in Reports: 07/20/2018

Number of Days to Update: 63

Source: EPA Region 7 Telephone: 913-551-7003 Last EDR Contact: 07/27/2018

Next Scheduled EDR Contact: 11/05/2018 Data Release Frequency: Varies

INDIAN LUST R5: Leaking Underground Storage Tanks on Indian Land

Leaking underground storage tanks located on Indian Land in Michigan, Minnesota and Wisconsin.

Date of Government Version: 04/12/2018 Date Data Arrived at EDR: 05/18/2018 Date Made Active in Reports: 07/20/2018

Number of Days to Update: 63

Source: EPA, Region 5 Telephone: 312-886-7439 Last EDR Contact: 07/27/2018

Next Scheduled EDR Contact: 11/05/2018 Data Release Frequency: Varies

INDIAN LUST R6: Leaking Underground Storage Tanks on Indian Land

LUSTs on Indian land in New Mexico and Oklahoma.

Date of Government Version: 04/01/2018 Date Data Arrived at EDR: 05/18/2018 Date Made Active in Reports: 07/20/2018

Number of Days to Update: 63

Source: EPA Region 6 Telephone: 214-665-6597 Last EDR Contact: 07/27/2018

Next Scheduled EDR Contact: 11/05/2018 Data Release Frequency: Varies

INDIAN LUST R4: Leaking Underground Storage Tanks on Indian Land LUSTs on Indian land in Florida, Mississippi and North Carolina.

Date of Government Version: 05/08/2018 Date Data Arrived at EDR: 05/18/2018 Date Made Active in Reports: 07/20/2018

Number of Days to Update: 63

Source: EPA Region 4 Telephone: 404-562-8677 Last EDR Contact: 07/27/2018

Next Scheduled EDR Contact: 11/05/2018 Data Release Frequency: Varies

INDIAN LUST R1: Leaking Underground Storage Tanks on Indian Land
A listing of leaking underground storage tank locations on Indian Land.

Date of Government Version: 04/13/2018 Date Data Arrived at EDR: 05/18/2018 Date Made Active in Reports: 07/20/2018

Number of Days to Update: 63

Source: EPA Region 1 Telephone: 617-918-1313 Last EDR Contact: 07/27/2018

Next Scheduled EDR Contact: 11/05/2018 Data Release Frequency: Varies

INDIAN LUST R10: Leaking Underground Storage Tanks on Indian Land LUSTs on Indian land in Alaska, Idaho, Oregon and Washington.

Date of Government Version: 04/12/2018 Date Data Arrived at EDR: 05/18/2018 Date Made Active in Reports: 07/20/2018

Number of Days to Update: 63

Source: EPA Region 10 Telephone: 206-553-2857 Last EDR Contact: 07/27/2018

Next Scheduled EDR Contact: 11/05/2018 Data Release Frequency: Varies

CPS-SLIC: Statewide SLIC Cases (GEOTRACKER)

Cleanup Program Sites (CPS; also known as Site Cleanups [SC] and formerly known as Spills, Leaks, Investigations, and Cleanups [SLIC] sites) included in GeoTracker. GeoTracker is the Water Boards data management system for sites that impact, or have the potential to impact, water quality in California, with emphasis on groundwater.

Date of Government Version: 06/11/2018 Date Data Arrived at EDR: 06/13/2018 Date Made Active in Reports: 07/17/2018

Number of Days to Update: 34

Source: State Water Resources Control Board Telephone: 866-480-1028

Last EDR Contact: 12/12/2018

Next Scheduled EDR Contact: 12/24/2018

Data Release Frequency: Varies

SLIC REG 1: Active Toxic Site Investigations

The SLIC (Spills, Leaks, Investigations and Cleanup) program is designed to protect and restore water quality

from spills, leaks, and similar discharges.

Date of Government Version: 04/03/2003 Date Data Arrived at EDR: 04/07/2003 Date Made Active in Reports: 04/25/2003

Number of Days to Update: 18

Source: California Regional Water Quality Control Board, North Coast Region (1)

Telephone: 707-576-2220 Last EDR Contact: 08/01/2011

Next Scheduled EDR Contact: 11/14/2011 Data Release Frequency: No Update Planned

SLIC REG 2: Spills, Leaks, Investigation & Cleanup Cost Recovery Listing

The SLIC (Spills, Leaks, Investigations and Cleanup) program is designed to protect and restore water quality

from spills, leaks, and similar discharges.

Date of Government Version: 09/30/2004 Date Data Arrived at EDR: 10/20/2004 Date Made Active in Reports: 11/19/2004

Number of Days to Update: 30

Source: Regional Water Quality Control Board San Francisco Bay Region (2)

Telephone: 510-286-0457 Last EDR Contact: 09/19/2011

Next Scheduled EDR Contact: 01/02/2012 Data Release Frequency: Quarterly

SLIC REG 3: Spills, Leaks, Investigation & Cleanup Cost Recovery Listing

The SLIC (Spills, Leaks, Investigations and Cleanup) program is designed to protect and restore water quality

from spills, leaks, and similar discharges.

Date of Government Version: 05/18/2006 Date Data Arrived at EDR: 05/18/2006 Date Made Active in Reports: 06/15/2006

Number of Days to Update: 28

Source: California Regional Water Quality Control Board Central Coast Region (3)

Telephone: 805-549-3147 Last EDR Contact: 07/18/2011

Next Scheduled EDR Contact: 10/31/2011 Data Release Frequency: Semi-Annually

SLIC REG 4: Spills, Leaks, Investigation & Cleanup Cost Recovery Listing

The SLIC (Spills, Leaks, Investigations and Cleanup) program is designed to protect and restore water quality

from spills, leaks, and similar discharges.

Date of Government Version: 11/17/2004 Date Data Arrived at EDR: 11/18/2004 Date Made Active in Reports: 01/04/2005

Number of Days to Update: 47

Source: Region Water Quality Control Board Los Angeles Region (4)

Telephone: 213-576-6600 Last EDR Contact: 07/01/2011

Next Scheduled EDR Contact: 10/17/2011

Data Release Frequency: Varies

SLIC REG 5: Spills, Leaks, Investigation & Cleanup Cost Recovery Listing

The SLIC (Spills, Leaks, Investigations and Cleanup) program is designed to protect and restore water quality

from spills, leaks, and similar discharges.

Date of Government Version: 04/01/2005 Date Data Arrived at EDR: 04/05/2005 Date Made Active in Reports: 04/21/2005

Number of Days to Update: 16

Source: Regional Water Quality Control Board Central Valley Region (5)

Telephone: 916-464-3291 Last EDR Contact: 09/12/2011

Next Scheduled EDR Contact: 12/26/2011 Data Release Frequency: Semi-Annually

SLIC REG 6V: Spills, Leaks, Investigation & Cleanup Cost Recovery Listing

The SLIC (Spills, Leaks, Investigations and Cleanup) program is designed to protect and restore water quality

from spills, leaks, and similar discharges.

Date of Government Version: 05/24/2005 Date Data Arrived at EDR: 05/25/2005 Date Made Active in Reports: 06/16/2005

Number of Days to Update: 22

Source: Regional Water Quality Control Board, Victorville Branch

Telephone: 619-241-6583 Last EDR Contact: 08/15/2011

Next Scheduled EDR Contact: 11/28/2011 Data Release Frequency: Semi-Annually

SLIC REG 6L: SLIC Sites

The SLIC (Spills, Leaks, Investigations and Cleanup) program is designed to protect and restore water quality

from spills, leaks, and similar discharges.

Date of Government Version: 09/07/2004 Date Data Arrived at EDR: 09/07/2004 Date Made Active in Reports: 10/12/2004

Number of Days to Update: 35

Source: California Regional Water Quality Control Board, Lahontan Region

Telephone: 530-542-5574 Last EDR Contact: 08/15/2011

Next Scheduled EDR Contact: 11/28/2011 Data Release Frequency: No Update Planned

SLIC REG 7: SLIC List

The SLIC (Spills, Leaks, Investigations and Cleanup) program is designed to protect and restore water quality

from spills, leaks, and similar discharges.

Date of Government Version: 11/24/2004 Date Data Arrived at EDR: 11/29/2004 Date Made Active in Reports: 01/04/2005

Number of Days to Update: 36

Source: California Regional Quality Control Board, Colorado River Basin Region

Telephone: 760-346-7491 Last EDR Contact: 08/01/2011

Next Scheduled EDR Contact: 11/14/2011 Data Release Frequency: No Update Planned

SLIC REG 8: Spills, Leaks, Investigation & Cleanup Cost Recovery Listing

The SLIC (Spills, Leaks, Investigations and Cleanup) program is designed to protect and restore water quality

from spills, leaks, and similar discharges.

Date of Government Version: 04/03/2008 Date Data Arrived at EDR: 04/03/2008 Date Made Active in Reports: 04/14/2008

Number of Days to Update: 11

Source: California Region Water Quality Control Board Santa Ana Region (8)

Telephone: 951-782-3298 Last EDR Contact: 09/12/2011

Next Scheduled EDR Contact: 12/26/2011 Data Release Frequency: Semi-Annually

SLIC REG 9: Spills, Leaks, Investigation & Cleanup Cost Recovery Listing

The SLIC (Spills, Leaks, Investigations and Cleanup) program is designed to protect and restore water quality

from spills, leaks, and similar discharges.

Date of Government Version: 09/10/2007 Date Data Arrived at EDR: 09/11/2007 Date Made Active in Reports: 09/28/2007

Number of Days to Update: 17

Source: California Regional Water Quality Control Board San Diego Region (9)

Telephone: 858-467-2980 Last EDR Contact: 08/08/2011

Next Scheduled EDR Contact: 11/21/2011 Data Release Frequency: Annually

State and tribal registered storage tank lists

FEMA UST: Underground Storage Tank Listing

A listing of all FEMA owned underground storage tanks.

Date of Government Version: 05/15/2017 Date Data Arrived at EDR: 05/30/2017 Date Made Active in Reports: 10/13/2017

Number of Days to Update: 136

Source: FEMA

Telephone: 202-646-5797 Last EDR Contact: 07/11/2018

Next Scheduled EDR Contact: 10/22/2018 Data Release Frequency: Varies

MILITARY UST SITES: Military UST Sites (GEOTRACKER)

Military ust sites

Date of Government Version: 06/11/2018 Date Data Arrived at EDR: 06/13/2018 Date Made Active in Reports: 07/18/2018

Number of Days to Update: 35

Source: State Water Resources Control Board

Telephone: 866-480-1028 Last EDR Contact: 12/12/2018

Next Scheduled EDR Contact: 12/24/2018

Data Release Frequency: Varies

UST: Active UST Facilities

Active UST facilities gathered from the local regulatory agencies

Date of Government Version: 06/11/2018 Date Data Arrived at EDR: 06/13/2018 Date Made Active in Reports: 07/09/2018

Number of Days to Update: 26

Source: SWRCB Telephone: 916-341-5851 Last EDR Contact: 09/12/2018

Next Scheduled EDR Contact: 12/24/2018 Data Release Frequency: Semi-Annually

UST CLOSURE: Proposed Closure of Underground Storage Tank (UST) Cases

UST cases that are being considered for closure by either the State Water Resources Control Board or the Executive Director have been posted for a 60-day public comment period. UST Case Closures being proposed for consideration by the State Water Resources Control Board. These are primarily UST cases that meet closure criteria under the decisional framework in State Water Board Resolution No. 92-49 and other Board orders. UST Case Closures proposed for consideration by the Executive Director pursuant to State Water Board Resolution No. 2012-0061. These are cases that meet the criteria of the Low-Threat UST Case Closure Policy. UST Case Closure Review Denials and Approved Orders.

Date of Government Version: 06/11/2018 Date Data Arrived at EDR: 06/13/2018 Date Made Active in Reports: 07/10/2018

Number of Days to Update: 27

Source: State Water Resources Control Board

Telephone: 916-327-7844 Last EDR Contact: 09/12/2018

Next Scheduled EDR Contact: 12/24/2018 Data Release Frequency: Varies

AST: Aboveground Petroleum Storage Tank Facilities

A listing of aboveground storage tank petroleum storage tank locations.

Date of Government Version: 07/06/2016 Date Data Arrived at EDR: 07/12/2016 Date Made Active in Reports: 09/19/2016

Number of Days to Update: 69

Source: California Environmental Protection Agency

Telephone: 916-327-5092 Last EDR Contact: 09/17/2018

Next Scheduled EDR Contact: 12/31/2018 Data Release Frequency: Quarterly

INDIAN UST R9: Underground Storage Tanks on Indian Land

The Indian Underground Storage Tank (UST) database provides information about underground storage tanks on Indian land in EPA Region 9 (Arizona, California, Hawaii, Nevada, the Pacific Islands, and Tribal Nations).

Date of Government Version: 04/10/2018 Date Data Arrived at EDR: 05/18/2018 Date Made Active in Reports: 07/20/2018

Number of Days to Update: 63

Source: EPA Region 9 Telephone: 415-972-3368 Last EDR Contact: 07/27/2018

Next Scheduled EDR Contact: 11/05/2018 Data Release Frequency: Varies

INDIAN UST R8: Underground Storage Tanks on Indian Land

The Indian Underground Storage Tank (UST) database provides information about underground storage tanks on Indian land in EPA Region 8 (Colorado, Montana, North Dakota, South Dakota, Utah, Wyoming and 27 Tribal Nations).

Date of Government Version: 04/25/2018 Date Data Arrived at EDR: 05/18/2018 Date Made Active in Reports: 07/20/2018

Number of Days to Update: 63

Source: EPA Region 8 Telephone: 303-312-6137 Last EDR Contact: 07/27/2018

Next Scheduled EDR Contact: 11/05/2018 Data Release Frequency: Varies

INDIAN UST R7: Underground Storage Tanks on Indian Land

The Indian Underground Storage Tank (UST) database provides information about underground storage tanks on Indian land in EPA Region 7 (Iowa, Kansas, Missouri, Nebraska, and 9 Tribal Nations).

Date of Government Version: 04/24/2018 Date Data Arrived at EDR: 05/18/2018 Date Made Active in Reports: 07/20/2018

Number of Days to Update: 63

Source: EPA Region 7 Telephone: 913-551-7003 Last EDR Contact: 07/27/2018

Next Scheduled EDR Contact: 11/05/2018 Data Release Frequency: Varies

INDIAN UST R6: Underground Storage Tanks on Indian Land

The Indian Underground Storage Tank (UST) database provides information about underground storage tanks on Indian land in EPA Region 6 (Louisiana, Arkansas, Oklahoma, New Mexico, Texas and 65 Tribes).

Date of Government Version: 04/01/2018 Date Data Arrived at EDR: 05/18/2018 Date Made Active in Reports: 07/20/2018

Number of Days to Update: 63

Source: EPA Region 6 Telephone: 214-665-7591 Last EDR Contact: 07/27/2018

Next Scheduled EDR Contact: 11/05/2018 Data Release Frequency: Varies

INDIAN UST R10: Underground Storage Tanks on Indian Land

The Indian Underground Storage Tank (UST) database provides information about underground storage tanks on Indian land in EPA Region 10 (Alaska, Idaho, Oregon, Washington, and Tribal Nations).

Date of Government Version: 04/12/2018 Date Data Arrived at EDR: 05/18/2018 Date Made Active in Reports: 07/20/2018

Number of Days to Update: 63

Source: EPA Region 10 Telephone: 206-553-2857 Last EDR Contact: 07/27/2018

Next Scheduled EDR Contact: 11/05/2018 Data Release Frequency: Varies

INDIAN UST R1: Underground Storage Tanks on Indian Land

The Indian Underground Storage Tank (UST) database provides information about underground storage tanks on Indian land in EPA Region 1 (Connecticut, Maine, Massachusetts, New Hampshire, Rhode Island, Vermont and ten Tribal Nations).

Date of Government Version: 04/13/2018 Date Data Arrived at EDR: 05/18/2018 Date Made Active in Reports: 07/20/2018

Number of Days to Update: 63

Source: EPA, Region 1 Telephone: 617-918-1313 Last EDR Contact: 07/27/2018

Next Scheduled EDR Contact: 11/05/2018 Data Release Frequency: Varies

INDIAN UST R4: Underground Storage Tanks on Indian Land

The Indian Underground Storage Tank (UST) database provides information about underground storage tanks on Indian land in EPA Region 4 (Alabama, Florida, Georgia, Kentucky, Mississippi, North Carolina, South Carolina, Tennessee and Tribal Nations)

Date of Government Version: 05/08/2018 Date Data Arrived at EDR: 05/18/2018 Date Made Active in Reports: 07/20/2018

Number of Days to Update: 63

Source: EPA Region 4 Telephone: 404-562-9424 Last EDR Contact: 07/27/2018

Next Scheduled EDR Contact: 11/05/2018 Data Release Frequency: Varies

INDIAN UST R5: Underground Storage Tanks on Indian Land

The Indian Underground Storage Tank (UST) database provides information about underground storage tanks on Indian land in EPA Region 5 (Michigan, Minnesota and Wisconsin and Tribal Nations).

Date of Government Version: 04/12/2018 Date Data Arrived at EDR: 05/18/2018 Date Made Active in Reports: 07/20/2018

Number of Days to Update: 63

Source: EPA Region 5 Telephone: 312-886-6136 Last EDR Contact: 07/27/2018

Next Scheduled EDR Contact: 11/05/2018 Data Release Frequency: Varies

State and tribal voluntary cleanup sites

VCP: Voluntary Cleanup Program Properties

Contains low threat level properties with either confirmed or unconfirmed releases and the project proponents have request that DTSC oversee investigation and/or cleanup activities and have agreed to provide coverage for DTSC's costs.

Date of Government Version: 07/30/2018 Date Data Arrived at EDR: 07/31/2018 Date Made Active in Reports: 09/07/2018

Number of Days to Update: 38

Source: Department of Toxic Substances Control

Telephone: 916-323-3400 Last EDR Contact: 07/31/2018

Next Scheduled EDR Contact: 11/12/2018
Data Release Frequency: Quarterly

INDIAN VCP R7: Voluntary Cleanup Priority Lisitng

A listing of voluntary cleanup priority sites located on Indian Land located in Region 7.

Date of Government Version: 03/20/2008 Date Data Arrived at EDR: 04/22/2008 Date Made Active in Reports: 05/19/2008

Number of Days to Update: 27

Source: EPA, Region 7 Telephone: 913-551-7365 Last EDR Contact: 04/20/2009

Next Scheduled EDR Contact: 07/20/2009 Data Release Frequency: Varies

INDIAN VCP R1: Voluntary Cleanup Priority Listing

A listing of voluntary cleanup priority sites located on Indian Land located in Region 1.

Date of Government Version: 07/27/2015 Date Data Arrived at EDR: 09/29/2015 Date Made Active in Reports: 02/18/2016

Number of Days to Update: 142

Source: EPA, Region 1 Telephone: 617-918-1102 Last EDR Contact: 09/24/2018

Next Scheduled EDR Contact: 01/07/2019 Data Release Frequency: Varies

State and tribal Brownfields sites

BROWNFIELDS: Considered Brownfieds Sites Listing

A listing of sites the SWRCB considers to be Brownfields since these are sites have come to them through the MOA Process.

Date of Government Version: 06/25/2018 Date Data Arrived at EDR: 06/27/2018 Date Made Active in Reports: 08/06/2018

Number of Days to Update: 40

Source: State Water Resources Control Board

Telephone: 916-323-7905 Last EDR Contact: 09/25/2018

Next Scheduled EDR Contact: 01/07/2019
Data Release Frequency: Quarterly

ADDITIONAL ENVIRONMENTAL RECORDS

Local Brownfield lists

US BROWNFIELDS: A Listing of Brownfields Sites

Brownfields are real property, the expansion, redevelopment, or reuse of which may be complicated by the presence or potential presence of a hazardous substance, pollutant, or contaminant. Cleaning up and reinvesting in these properties takes development pressures off of undeveloped, open land, and both improves and protects the environment. Assessment, Cleanup and Redevelopment Exchange System (ACRES) stores information reported by EPA Brownfields grant recipients on brownfields properties assessed or cleaned up with grant funding as well as information on Targeted Brownfields Assessments performed by EPA Regions. A listing of ACRES Brownfield sites is obtained from Cleanups in My Community. Cleanups in My Community provides information on Brownfields properties for which information is reported back to EPA, as well as areas served by Brownfields grant programs.

Date of Government Version: 06/18/2018 Date Data Arrived at EDR: 06/20/2018 Date Made Active in Reports: 09/14/2018

Number of Days to Update: 86

Source: Environmental Protection Agency

Telephone: 202-566-2777 Last EDR Contact: 09/18/2018

Next Scheduled EDR Contact: 12/31/2018 Data Release Frequency: Semi-Annually

Local Lists of Landfill / Solid Waste Disposal Sites

WMUDS/SWAT: Waste Management Unit Database

Waste Management Unit Database System. WMUDS is used by the State Water Resources Control Board staff and the Regional Water Quality Control Boards for program tracking and inventory of waste management units. WMUDS is composed of the following databases: Facility Information, Scheduled Inspections Information, Waste Management Unit Information, SWAT Program Information, SWAT Report Summary Information, SWAT Report Summary Data, Chapter 15 (formerly Subchapter 15) Information, Chapter 15 Monitoring Parameters, TPCA Program Information, RCRA Program Information, Closure Information, and Interested Parties Information.

Date of Government Version: 04/01/2000 Date Data Arrived at EDR: 04/10/2000 Date Made Active in Reports: 05/10/2000

Number of Days to Update: 30

Source: State Water Resources Control Board

Telephone: 916-227-4448 Last EDR Contact: 07/24/2018

Next Scheduled EDR Contact: 11/12/2018
Data Release Frequency: No Update Planned

SWRCY: Recycler Database

A listing of recycling facilities in California.

Date of Government Version: 06/11/2018 Date Data Arrived at EDR: 06/13/2018 Date Made Active in Reports: 08/06/2018

Number of Days to Update: 54

Source: Department of Conservation

Telephone: 916-323-3836 Last EDR Contact: 09/12/2018

Next Scheduled EDR Contact: 12/24/2018 Data Release Frequency: Quarterly

HAULERS: Registered Waste Tire Haulers Listing A listing of registered waste tire haulers.

Date of Government Version: 05/29/2018 Date Data Arrived at EDR: 05/30/2018 Date Made Active in Reports: 07/17/2018

Number of Days to Update: 48

Source: Integrated Waste Management Board

Telephone: 916-341-6422 Last EDR Contact: 08/07/2018

Next Scheduled EDR Contact: 11/26/2018 Data Release Frequency: Varies

INDIAN ODI: Report on the Status of Open Dumps on Indian Lands

Location of open dumps on Indian land.

Date of Government Version: 12/31/1998 Date Data Arrived at EDR: 12/03/2007 Date Made Active in Reports: 01/24/2008

Number of Days to Update: 52

Source: Environmental Protection Agency

Telephone: 703-308-8245 Last EDR Contact: 07/30/2018

Next Scheduled EDR Contact: 11/12/2018 Data Release Frequency: Varies

ODI: Open Dump Inventory

An open dump is defined as a disposal facility that does not comply with one or more of the Part 257 or Part 258 Subtitle D Criteria.

Date of Government Version: 06/30/1985 Date Data Arrived at EDR: 08/09/2004 Date Made Active in Reports: 09/17/2004

Number of Days to Update: 39

Source: Environmental Protection Agency

Telephone: 800-424-9346 Last EDR Contact: 06/09/2004 Next Scheduled EDR Contact: N/A

Data Release Frequency: No Update Planned

DEBRIS REGION 9: Torres Martinez Reservation Illegal Dump Site Locations

A listing of illegal dump sites location on the Torres Martinez Indian Reservation located in eastern Riverside County and northern Imperial County, California.

Date of Government Version: 01/12/2009 Date Data Arrived at EDR: 05/07/2009 Date Made Active in Reports: 09/21/2009

Number of Days to Update: 137

Source: EPA, Region 9 Telephone: 415-947-4219 Last EDR Contact: 07/17/2018

Next Scheduled EDR Contact: 11/05/2018 Data Release Frequency: No Update Planned

IHS OPEN DUMPS: Open Dumps on Indian Land

A listing of all open dumps located on Indian Land in the United States.

Date of Government Version: 04/01/2014
Date Data Arrived at EDR: 08/06/2014
Date Made Active in Reports: 01/29/2015

Number of Days to Update: 176

Source: Department of Health & Human Serivces, Indian Health Service

Telephone: 301-443-1452 Last EDR Contact: 08/03/2018

Next Scheduled EDR Contact: 11/12/2018 Data Release Frequency: Varies

Local Lists of Hazardous waste / Contaminated Sites

US HIST CDL: National Clandestine Laboratory Register

A listing of clandestine drug lab locations that have been removed from the DEAs National Clandestine Laboratory Register.

Date of Government Version: 05/18/2018 Date Data Arrived at EDR: 06/20/2018 Date Made Active in Reports: 09/14/2018

Number of Days to Update: 86

Source: Drug Enforcement Administration

Telephone: 202-307-1000 Last EDR Contact: 08/28/2018

Next Scheduled EDR Contact: 12/10/2018

Data Release Frequency: No Update Planned

HIST CAL-SITES: Calsites Database

The Calsites database contains potential or confirmed hazardous substance release properties. In 1996, California EPA reevaluated and significantly reduced the number of sites in the Calsites database. No longer updated by the state agency. It has been replaced by ENVIROSTOR.

Date of Government Version: 08/08/2005 Date Data Arrived at EDR: 08/03/2006 Date Made Active in Reports: 08/24/2006

Number of Days to Update: 21

Source: Department of Toxic Substance Control

Telephone: 916-323-3400 Last EDR Contact: 02/23/2009

Next Scheduled EDR Contact: 05/25/2009 Data Release Frequency: No Update Planned

SCH: School Property Evaluation Program

This category contains proposed and existing school sites that are being evaluated by DTSC for possible hazardous materials contamination. In some cases, these properties may be listed in the CalSites category depending on the level of threat to public health and safety or the environment they pose.

Date of Government Version: 07/30/2018 Date Data Arrived at EDR: 07/31/2018 Date Made Active in Reports: 09/07/2018

Number of Days to Update: 38

Source: Department of Toxic Substances Control

Telephone: 916-323-3400 Last EDR Contact: 07/31/2018

Next Scheduled EDR Contact: 11/12/2018 Data Release Frequency: Quarterly

CDL: Clandestine Drug Labs

A listing of drug lab locations. Listing of a location in this database does not indicate that any illegal drug lab materials were or were not present there, and does not constitute a determination that the location either requires or does not require additional cleanup work.

Date of Government Version: 12/31/2017 Date Data Arrived at EDR: 06/12/2018 Date Made Active in Reports: 08/06/2018

Number of Days to Update: 55

Source: Department of Toxic Substances Control

Telephone: 916-255-6504 Last EDR Contact: 08/17/2018

Next Scheduled EDR Contact: 10/22/2018 Data Release Frequency: Varies

TOXIC PITS: Toxic Pits Cleanup Act Sites

Toxic PITS Cleanup Act Sites. TOXIC PITS identifies sites suspected of containing hazardous substances where cleanup has not yet been completed.

Date of Government Version: 07/01/1995 Date Data Arrived at EDR: 08/30/1995 Date Made Active in Reports: 09/26/1995

Number of Days to Update: 27

Source: State Water Resources Control Board

Telephone: 916-227-4364 Last EDR Contact: 01/26/2009

Next Scheduled EDR Contact: 04/27/2009 Data Release Frequency: No Update Planned

US CDL: Clandestine Drug Labs

A listing of clandestine drug lab locations. The U.S. Department of Justice ("the Department") provides this web site as a public service. It contains addresses of some locations where law enforcement agencies reported they found chemicals or other items that indicated the presence of either clandestine drug laboratories or dumpsites. In most cases, the source of the entries is not the Department, and the Department has not verified the entry and does not guarantee its accuracy. Members of the public must verify the accuracy of all entries by, for example, contacting local law enforcement and local health departments.

Date of Government Version: 05/18/2018 Date Data Arrived at EDR: 06/20/2018 Date Made Active in Reports: 09/14/2018

Number of Days to Update: 86

Source: Drug Enforcement Administration

Telephone: 202-307-1000 Last EDR Contact: 08/28/2018

Next Scheduled EDR Contact: 12/10/2018 Data Release Frequency: Quarterly

CERS HAZ WASTE: CERS HAZ WASTE

List of sites in the California Environmental Protection Agency (CalEPA) Regulated Site Portal which fall under the Hazardous Chemical Management, Hazardous Waste Onsite Treatment, Household Hazardous Waste Collection, Hazardous Waste Generator, and RCRA LQ HW Generator programs.

Date of Government Version: 07/23/2018 Date Data Arrived at EDR: 07/25/2018 Date Made Active in Reports: 09/05/2018

Number of Days to Update: 42

Source: CalEPA Telephone: 916-323-2514 Last EDR Contact: 07/25/2018

Next Scheduled EDR Contact: 11/05/2018 Data Release Frequency: Quarterly

Local Lists of Registered Storage Tanks

SWEEPS UST: SWEEPS UST Listing

Statewide Environmental Evaluation and Planning System. This underground storage tank listing was updated and maintained by a company contacted by the SWRCB in the early 1990's. The listing is no longer updated or maintained. The local agency is the contact for more information on a site on the SWEEPS list.

Date of Government Version: 06/01/1994 Date Data Arrived at EDR: 07/07/2005 Date Made Active in Reports: 08/11/2005

Number of Days to Update: 35

Source: State Water Resources Control Board

Telephone: N/A

Last EDR Contact: 06/03/2005 Next Scheduled EDR Contact: N/A

Data Release Frequency: No Update Planned

UST MENDOCINO: Mendocino County UST Database

A listing of underground storage tank locations in Mendocino County.

Date of Government Version: 03/28/2018 Date Data Arrived at EDR: 05/25/2018 Date Made Active in Reports: 07/10/2018

Number of Days to Update: 46

Source: Department of Public Health Telephone: 707-463-4466 Last EDR Contact: 08/24/2018

Next Scheduled EDR Contact: 12/10/2018 Data Release Frequency: Annually

HIST UST: Hazardous Substance Storage Container Database

The Hazardous Substance Storage Container Database is a historical listing of UST sites. Refer to local/county source for current data.

Date of Government Version: 10/15/1990 Date Data Arrived at EDR: 01/25/1991 Date Made Active in Reports: 02/12/1991

Number of Days to Update: 18

Source: State Water Resources Control Board

Telephone: 916-341-5851 Last EDR Contact: 07/26/2001 Next Scheduled EDR Contact: N/A

Data Release Frequency: No Update Planned

SAN FRANCISCO AST: Aboveground Storage Tank Site Listing

Aboveground storage tank sites

Date of Government Version: 04/19/2018 Date Data Arrived at EDR: 04/24/2018 Date Made Active in Reports: 05/04/2018

Number of Days to Update: 10

Source: San Francisco County Department of Public Health

Telephone: 415-252-3896 Last EDR Contact: 08/01/2018

Next Scheduled EDR Contact: 11/19/2018 Data Release Frequency: Varies

CA FID UST: Facility Inventory Database

The Facility Inventory Database (FID) contains a historical listing of active and inactive underground storage tank locations from the State Water Resource Control Board. Refer to local/county source for current data.

Date of Government Version: 10/31/1994 Date Data Arrived at EDR: 09/05/1995 Date Made Active in Reports: 09/29/1995

Number of Days to Update: 24

Source: California Environmental Protection Agency

Telephone: 916-341-5851 Last EDR Contact: 12/28/1998 Next Scheduled EDR Contact: N/A

Data Release Frequency: No Update Planned

CERS TANKS: California Environmental Reporting System (CERS) Tanks

List of sites in the California Environmental Protection Agency (CalEPA) Regulated Site Portal which fall under the Aboveground Petroleum Storage and Underground Storage Tank regulatory programs.

Date of Government Version: 07/23/2018 Date Data Arrived at EDR: 07/25/2018 Date Made Active in Reports: 09/05/2018

Number of Days to Update: 42

Source: California Environmental Protection Agency

Telephone: 916-323-2514 Last EDR Contact: 07/25/2018

Next Scheduled EDR Contact: 11/05/2018 Data Release Frequency: Quarterly

Local Land Records

LIENS: Environmental Liens Listing

A listing of property locations with environmental liens for California where DTSC is a lien holder.

Date of Government Version: 08/29/2018 Date Data Arrived at EDR: 08/30/2018 Date Made Active in Reports: 10/01/2018

Number of Days to Update: 32

Source: Department of Toxic Substances Control

Telephone: 916-323-3400 Last EDR Contact: 08/29/2018

Next Scheduled EDR Contact: 12/17/2018

Data Release Frequency: Varies

LIENS 2: CERCLA Lien Information

A Federal CERCLA ('Superfund') lien can exist by operation of law at any site or property at which EPA has spent Superfund monies. These monies are spent to investigate and address releases and threatened releases of contamination. CERCLIS provides information as to the identity of these sites and properties.

Date of Government Version: 05/13/2018 Date Data Arrived at EDR: 05/30/2018 Date Made Active in Reports: 06/29/2018

Number of Days to Update: 30

Source: Environmental Protection Agency

Telephone: 202-564-6023 Last EDR Contact: 08/09/2018

Next Scheduled EDR Contact: 11/05/2018 Data Release Frequency: Semi-Annually

DEED: Deed Restriction Listing

Site Mitigation and Brownfields Reuse Program Facility Sites with Deed Restrictions & Hazardous Waste Management Program Facility Sites with Deed / Land Use Restriction. The DTSC Site Mitigation and Brownfields Reuse Program (SMBRP) list includes sites cleaned up under the program's oversight and generally does not include current or former hazardous waste facilities that required a hazardous waste facility permit. The list represents deed restrictions that are active. Some sites have multiple deed restrictions. The DTSC Hazardous Waste Management Program (HWMP) has developed a list of current or former hazardous waste facilities that have a recorded land use restriction at the local county recorder's office. The land use restrictions on this list were required by the DTSC HWMP as a result of the presence of hazardous substances that remain on site after the facility (or part of the facility) has been closed or cleaned up. The types of land use restriction include deed notice, deed restriction, or a land use restriction that binds current and future owners.

Date of Government Version: 06/04/2018 Date Data Arrived at EDR: 06/06/2018 Date Made Active in Reports: 07/17/2018

Number of Days to Update: 41

Source: DTSC and SWRCB Telephone: 916-323-3400 Last EDR Contact: 09/05/2018

Next Scheduled EDR Contact: 12/17/2018 Data Release Frequency: Semi-Annually

Records of Emergency Release Reports

HMIRS: Hazardous Materials Information Reporting System

Hazardous Materials Incident Report System. HMIRS contains hazardous material spill incidents reported to DOT.

Date of Government Version: 03/26/2018 Date Data Arrived at EDR: 03/27/2018 Date Made Active in Reports: 06/08/2018

Number of Days to Update: 73

Source: U.S. Department of Transportation

Telephone: 202-366-4555 Last EDR Contact: 09/25/2018

Next Scheduled EDR Contact: 01/07/2019 Data Release Frequency: Quarterly

CHMIRS: California Hazardous Material Incident Report System

California Hazardous Material Incident Reporting System. CHMIRS contains information on reported hazardous material

incidents (accidental releases or spills).

Date of Government Version: 04/06/2018 Date Data Arrived at EDR: 04/24/2018 Date Made Active in Reports: 06/14/2018

Number of Days to Update: 51

Source: Office of Emergency Services

Telephone: 916-845-8400 Last EDR Contact: 07/27/2018

Next Scheduled EDR Contact: 11/05/2018 Data Release Frequency: Semi-Annually

LDS: Land Disposal Sites Listing (GEOTRACKER)

Land Disposal sites (Landfills) included in GeoTracker. GeoTracker is the Water Boards data management system for sites that impact, or have the potential to impact, water quality in California, with emphasis on groundwater.

Date of Government Version: 06/11/2018 Date Data Arrived at EDR: 06/13/2018 Date Made Active in Reports: 07/17/2018

Number of Days to Update: 34

Source: State Water Quality Control Board

Telephone: 866-480-1028 Last EDR Contact: 12/12/2018

Next Scheduled EDR Contact: 12/24/2018 Data Release Frequency: Quarterly

MCS: Military Cleanup Sites Listing (GEOTRACKER)

Military sites (consisting of: Military UST sites; Military Privatized sites; and Military Cleanup sites [formerly known as DoD non UST]) included in GeoTracker. GeoTracker is the Water Boards data management system for sites that impact, or have the potential to impact, water quality in California, with emphasis on groundwater.

Date of Government Version: 06/11/2018 Date Data Arrived at EDR: 06/13/2018 Date Made Active in Reports: 07/17/2018

Number of Days to Update: 34

Source: State Water Resources Control Board

Telephone: 866-480-1028 Last EDR Contact: 12/12/2018

Next Scheduled EDR Contact: 12/24/2018 Data Release Frequency: Quarterly

SPILLS 90: SPILLS90 data from FirstSearch

Spills 90 includes those spill and release records available exclusively from FirstSearch databases. Typically, they may include chemical, oil and/or hazardous substance spills recorded after 1990. Duplicate records that are already included in EDR incident and release records are not included in Spills 90.

Date of Government Version: 06/06/2012 Date Data Arrived at EDR: 01/03/2013 Date Made Active in Reports: 02/22/2013

Number of Days to Update: 50

Source: FirstSearch Telephone: N/A

Last EDR Contact: 01/03/2013 Next Scheduled EDR Contact: N/A

Data Release Frequency: No Update Planned

Other Ascertainable Records

RCRA NonGen / NLR: RCRA - Non Generators / No Longer Regulated

RCRAInfo is EPA's comprehensive information system, providing access to data supporting the Resource Conservation and Recovery Act (RCRA) of 1976 and the Hazardous and Solid Waste Amendments (HSWA) of 1984. The database includes selective information on sites which generate, transport, store, treat and/or dispose of hazardous waste as defined by the Resource Conservation and Recovery Act (RCRA). Non-Generators do not presently generate hazardous waste.

Date of Government Version: 03/01/2018 Date Data Arrived at EDR: 03/28/2018 Date Made Active in Reports: 06/22/2018

Number of Days to Update: 86

Source: Environmental Protection Agency

Telephone: (415) 495-8895 Last EDR Contact: 09/19/2018

Next Scheduled EDR Contact: 01/07/2019 Data Release Frequency: Quarterly

FUDS: Formerly Used Defense Sites

The listing includes locations of Formerly Used Defense Sites properties where the US Army Corps of Engineers is actively working or will take necessary cleanup actions.

Date of Government Version: 01/31/2015 Date Data Arrived at EDR: 07/08/2015 Date Made Active in Reports: 10/13/2015

Number of Days to Update: 97

Source: U.S. Army Corps of Engineers

Telephone: 202-528-4285 Last EDR Contact: 08/24/2018

Next Scheduled EDR Contact: 12/03/2018

Data Release Frequency: Varies

DOD: Department of Defense Sites

This data set consists of federally owned or administered lands, administered by the Department of Defense, that have any area equal to or greater than 640 acres of the United States, Puerto Rico, and the U.S. Virgin Islands.

Date of Government Version: 12/31/2005 Date Data Arrived at EDR: 11/10/2006 Date Made Active in Reports: 01/11/2007

Number of Days to Update: 62

Source: USGS

Telephone: 888-275-8747 Last EDR Contact: 07/11/2018

Next Scheduled EDR Contact: 10/22/2018 Data Release Frequency: Semi-Annually

FEDLAND: Federal and Indian Lands

Federally and Indian administrated lands of the United States. Lands included are administrated by: Army Corps of Engineers, Bureau of Reclamation, National Wild and Scenic River, National Wildlife Refuge, Public Domain Land, Wilderness, Wilderness Study Area, Wildlife Management Area, Bureau of Indian Affairs, Bureau of Land Management, Department of Justice, Forest Service, Fish and Wildlife Service, National Park Service.

Date of Government Version: 12/31/2005 Date Data Arrived at EDR: 02/06/2006 Date Made Active in Reports: 01/11/2007

Number of Days to Update: 339

Source: U.S. Geological Survey Telephone: 888-275-8747 Last EDR Contact: 07/13/2018

Next Scheduled EDR Contact: 10/22/2018

Data Release Frequency: N/A

SCRD DRYCLEANERS: State Coalition for Remediation of Drycleaners Listing

The State Coalition for Remediation of Drycleaners was established in 1998, with support from the U.S. EPA Office of Superfund Remediation and Technology Innovation. It is comprised of representatives of states with established drycleaner remediation programs. Currently the member states are Alabama, Connecticut, Florida, Illinois, Kansas, Minnesota, Missouri, North Carolina, Oregon, South Carolina, Tennessee, Texas, and Wisconsin.

Date of Government Version: 01/01/2017 Date Data Arrived at EDR: 02/03/2017 Date Made Active in Reports: 04/07/2017

Number of Days to Update: 63

Source: Environmental Protection Agency

Telephone: 615-532-8599 Last EDR Contact: 08/17/2018

Next Scheduled EDR Contact: 11/26/2018 Data Release Frequency: Varies

US FIN ASSUR: Financial Assurance Information

All owners and operators of facilities that treat, store, or dispose of hazardous waste are required to provide proof that they will have sufficient funds to pay for the clean up, closure, and post-closure care of their facilities.

Date of Government Version: 03/01/2018 Date Data Arrived at EDR: 03/27/2018 Date Made Active in Reports: 06/22/2018

Number of Days to Update: 87

Source: Environmental Protection Agency

Telephone: 202-566-1917 Last EDR Contact: 09/25/2018

Next Scheduled EDR Contact: 01/07/2019 Data Release Frequency: Quarterly

EPA WATCH LIST: EPA WATCH LIST

EPA maintains a "Watch List" to facilitate dialogue between EPA, state and local environmental agencies on enforcement matters relating to facilities with alleged violations identified as either significant or high priority. Being on the Watch List does not mean that the facility has actually violated the law only that an investigation by EPA or a state or local environmental agency has led those organizations to allege that an unproven violation has in fact occurred. Being on the Watch List does not represent a higher level of concern regarding the alleged violations that were detected, but instead indicates cases requiring additional dialogue between EPA, state and local agencies - primarily because of the length of time the alleged violation has gone unaddressed or unresolved.

Date of Government Version: 08/30/2013 Date Data Arrived at EDR: 03/21/2014 Date Made Active in Reports: 06/17/2014

Number of Days to Update: 88

Source: Environmental Protection Agency

Telephone: 617-520-3000 Last EDR Contact: 08/03/2018

Next Scheduled EDR Contact: 11/19/2018 Data Release Frequency: Quarterly

2020 COR ACTION: 2020 Corrective Action Program List

The EPA has set ambitious goals for the RCRA Corrective Action program by creating the 2020 Corrective Action Universe. This RCRA cleanup baseline includes facilities expected to need corrective action. The 2020 universe contains a wide variety of sites. Some properties are heavily contaminated while others were contaminated but have since been cleaned up. Still others have not been fully investigated yet, and may require little or no remediation. Inclusion in the 2020 Universe does not necessarily imply failure on the part of a facility to meet its RCRA obligations.

Date of Government Version: 09/30/2017 Date Data Arrived at EDR: 05/08/2018 Date Made Active in Reports: 07/20/2018

Number of Days to Update: 73

Source: Environmental Protection Agency

Telephone: 703-308-4044 Last EDR Contact: 08/10/2018

Next Scheduled EDR Contact: 11/19/2018 Data Release Frequency: Varies

TSCA: Toxic Substances Control Act

Toxic Substances Control Act. TSCA identifies manufacturers and importers of chemical substances included on the TSCA Chemical Substance Inventory list. It includes data on the production volume of these substances by plant site.

Date of Government Version: 12/31/2016
Date Data Arrived at EDR: 06/21/2017
Date Made Active in Reports: 01/05/2018

Number of Days to Update: 198

Source: EPA

Telephone: 202-260-5521 Last EDR Contact: 09/21/2018

Next Scheduled EDR Contact: 12/31/2018 Data Release Frequency: Every 4 Years

TRIS: Toxic Chemical Release Inventory System

Toxic Release Inventory System. TRIS identifies facilities which release toxic chemicals to the air, water and land in reportable quantities under SARA Title III Section 313.

Date of Government Version: 12/31/2016 Date Data Arrived at EDR: 01/10/2018 Date Made Active in Reports: 01/12/2018

Number of Days to Update: 2

Source: EPA

Telephone: 202-566-0250 Last EDR Contact: 08/24/2018

Next Scheduled EDR Contact: 12/03/2018 Data Release Frequency: Annually

SSTS: Section 7 Tracking Systems

Section 7 of the Federal Insecticide, Fungicide and Rodenticide Act, as amended (92 Stat. 829) requires all registered pesticide-producing establishments to submit a report to the Environmental Protection Agency by March 1st each year. Each establishment must report the types and amounts of pesticides, active ingredients and devices being produced, and those having been produced and sold or distributed in the past year.

Date of Government Version: 12/31/2009 Date Data Arrived at EDR: 12/10/2010 Date Made Active in Reports: 02/25/2011

Number of Days to Update: 77

Source: EPA

Telephone: 202-564-4203 Last EDR Contact: 07/27/2018

Next Scheduled EDR Contact: 11/05/2018 Data Release Frequency: Annually

ROD: Records Of Decision

Record of Decision. ROD documents mandate a permanent remedy at an NPL (Superfund) site containing technical and health information to aid in the cleanup.

Date of Government Version: 05/13/2018 Date Data Arrived at EDR: 05/30/2018 Date Made Active in Reports: 06/29/2018

Number of Days to Update: 30

Source: EPA

Telephone: 703-416-0223 Last EDR Contact: 09/07/2018

Next Scheduled EDR Contact: 12/17/2018
Data Release Frequency: Annually

RMP: Risk Management Plans

When Congress passed the Clean Air Act Amendments of 1990, it required EPA to publish regulations and guidance for chemical accident prevention at facilities using extremely hazardous substances. The Risk Management Program Rule (RMP Rule) was written to implement Section 112(r) of these amendments. The rule, which built upon existing industry codes and standards, requires companies of all sizes that use certain flammable and toxic substances to develop a Risk Management Program, which includes a(n): Hazard assessment that details the potential effects of an accidental release, an accident history of the last five years, and an evaluation of worst-case and alternative accidental releases; Prevention program that includes safety precautions and maintenance, monitoring, and employee training measures; and Emergency response program that spells out emergency health care, employee training measures and procedures for informing the public and response agencies (e.g the fire department) should an accident occur.

Date of Government Version: 05/01/2018
Date Data Arrived at EDR: 05/17/2018
Date Made Active in Reports: 09/07/2018

Number of Days to Update: 113

Source: Environmental Protection Agency

Telephone: 202-564-8600 Last EDR Contact: 07/20/2018

Next Scheduled EDR Contact: 11/05/2018 Data Release Frequency: Varies

RAATS: RCRA Administrative Action Tracking System

RCRA Administration Action Tracking System. RAATS contains records based on enforcement actions issued under RCRA pertaining to major violators and includes administrative and civil actions brought by the EPA. For administration actions after September 30, 1995, data entry in the RAATS database was discontinued. EPA will retain a copy of the database for historical records. It was necessary to terminate RAATS because a decrease in agency resources made it impossible to continue to update the information contained in the database.

Date of Government Version: 04/17/1995 Date Data Arrived at EDR: 07/03/1995 Date Made Active in Reports: 08/07/1995

Number of Days to Update: 35

Source: EPA

Telephone: 202-564-4104 Last EDR Contact: 06/02/2008

Next Scheduled EDR Contact: 09/01/2008 Data Release Frequency: No Update Planned

PRP: Potentially Responsible Parties

A listing of verified Potentially Responsible Parties

Date of Government Version: 10/25/2013 Date Data Arrived at EDR: 10/17/2014 Date Made Active in Reports: 10/20/2014

Number of Days to Update: 3

Source: EPA

Telephone: 202-564-6023 Last EDR Contact: 08/09/2018

Next Scheduled EDR Contact: 11/19/2018 Data Release Frequency: Quarterly

PADS: PCB Activity Database System

PCB Activity Database. PADS Identifies generators, transporters, commercial storers and/or brokers and disposers of PCB's who are required to notify the EPA of such activities.

Date of Government Version: 06/01/2017 Date Data Arrived at EDR: 06/09/2017 Date Made Active in Reports: 10/13/2017

Number of Days to Update: 126

Source: EPA

Telephone: 202-566-0500 Last EDR Contact: 07/13/2018

Next Scheduled EDR Contact: 10/22/2018 Data Release Frequency: Annually

ICIS: Integrated Compliance Information System

The Integrated Compliance Information System (ICIS) supports the information needs of the national enforcement and compliance program as well as the unique needs of the National Pollutant Discharge Elimination System (NPDES) program.

Date of Government Version: 11/18/2016 Date Data Arrived at EDR: 11/23/2016 Date Made Active in Reports: 02/10/2017

Number of Days to Update: 79

Source: Environmental Protection Agency

Telephone: 202-564-2501 Last EDR Contact: 07/09/2018

Next Scheduled EDR Contact: 10/22/2018 Data Release Frequency: Quarterly

FTTS: FIFRA/ TSCA Tracking System - FIFRA (Federal Insecticide, Fungicide, & Rodenticide Act)/TSCA (Toxic Substances Control Act)

FTTS tracks administrative cases and pesticide enforcement actions and compliance activities related to FIFRA, TSCA and EPCRA (Emergency Planning and Community Right-to-Know Act). To maintain currency, EDR contacts the Agency on a quarterly basis.

Date of Government Version: 04/09/2009 Date Data Arrived at EDR: 04/16/2009 Date Made Active in Reports: 05/11/2009

Number of Days to Update: 25

Source: EPA/Office of Prevention, Pesticides and Toxic Substances

Telephone: 202-566-1667 Last EDR Contact: 08/18/2017

Next Scheduled EDR Contact: 12/04/2017 Data Release Frequency: Quarterly

FTTS INSP: FIFRA/ TSCA Tracking System - FIFRA (Federal Insecticide, Fungicide, & Rodenticide Act)/TSCA (Toxic Substances Control Act)
A listing of FIFRA/TSCA Tracking System (FTTS) inspections and enforcements.

Date of Government Version: 04/09/2009 Date Data Arrived at EDR: 04/16/2009 Date Made Active in Reports: 05/11/2009

Number of Days to Update: 25

Source: EPA Telephone: 202-566-1667

Telephone: 202-566-1667 Last EDR Contact: 08/18/2017

Next Scheduled EDR Contact: 12/04/2017 Data Release Frequency: Quarterly

MLTS: Material Licensing Tracking System

MLTS is maintained by the Nuclear Regulatory Commission and contains a list of approximately 8,100 sites which possess or use radioactive materials and which are subject to NRC licensing requirements. To maintain currency, EDR contacts the Agency on a quarterly basis.

Date of Government Version: 08/30/2016 Date Data Arrived at EDR: 09/08/2016 Date Made Active in Reports: 10/21/2016

Number of Days to Update: 43

Source: Nuclear Regulatory Commission

Telephone: 301-415-7169 Last EDR Contact: 09/28/2018

Next Scheduled EDR Contact: 11/05/2018 Data Release Frequency: Quarterly

COAL ASH DOE: Steam-Electric Plant Operation Data

A listing of power plants that store ash in surface ponds.

Date of Government Version: 12/31/2005 Date Data Arrived at EDR: 08/07/2009 Date Made Active in Reports: 10/22/2009

Number of Days to Update: 76

Source: Department of Energy Telephone: 202-586-8719 Last EDR Contact: 09/07/2018

Next Scheduled EDR Contact: 12/17/2018 Data Release Frequency: Varies

COAL ASH EPA: Coal Combustion Residues Surface Impoundments List

A listing of coal combustion residues surface impoundments with high hazard potential ratings.

Date of Government Version: 07/01/2014 Date Data Arrived at EDR: 09/10/2014 Date Made Active in Reports: 10/20/2014

Number of Days to Update: 40

Source: Environmental Protection Agency

Telephone: N/A

Last EDR Contact: 09/04/2018

Next Scheduled EDR Contact: 12/17/2018

Data Release Frequency: Varies

PCB TRANSFORMER: PCB Transformer Registration Database

The database of PCB transformer registrations that includes all PCB registration submittals.

Date of Government Version: 05/24/2017 Date Data Arrived at EDR: 11/30/2017 Date Made Active in Reports: 12/15/2017

Number of Days to Update: 15

Source: Environmental Protection Agency

Telephone: 202-566-0517 Last EDR Contact: 07/27/2018

Next Scheduled EDR Contact: 11/05/2018 Data Release Frequency: Varies

RADINFO: Radiation Information Database

The Radiation Information Database (RADINFO) contains information about facilities that are regulated by U.S.

Environmental Protection Agency (EPA) regulations for radiation and radioactivity.

Date of Government Version: 04/03/2018 Date Data Arrived at EDR: 04/05/2018 Date Made Active in Reports: 06/29/2018

Number of Days to Update: 85

Source: Environmental Protection Agency

Telephone: 202-343-9775 Last EDR Contact: 07/05/2018

Next Scheduled EDR Contact: 10/15/2018
Data Release Frequency: Quarterly

HIST FTTS: FIFRA/TSCA Tracking System Administrative Case Listing

A complete administrative case listing from the FIFRA/TSCA Tracking System (FTTS) for all ten EPA regions. The information was obtained from the National Compliance Database (NCDB). NCDB supports the implementation of FIFRA (Federal Insecticide, Fungicide, and Rodenticide Act) and TSCA (Toxic Substances Control Act). Some EPA regions are now closing out records. Because of that, and the fact that some EPA regions are not providing EPA Headquarters with updated records, it was decided to create a HIST FTTS database. It included records that may not be included in the newer FTTS database updates. This database is no longer updated.

Date of Government Version: 10/19/2006 Date Data Arrived at EDR: 03/01/2007 Date Made Active in Reports: 04/10/2007

Number of Days to Update: 40

Source: Environmental Protection Agency

Telephone: 202-564-2501 Last EDR Contact: 12/17/2007

Next Scheduled EDR Contact: 03/17/2008 Data Release Frequency: No Update Planned

HIST FTTS INSP: FIFRA/TSCA Tracking System Inspection & Enforcement Case Listing

A complete inspection and enforcement case listing from the FIFRA/TSCA Tracking System (FTTS) for all ten EPA regions. The information was obtained from the National Compliance Database (NCDB). NCDB supports the implementation of FIFRA (Federal Insecticide, Fungicide, and Rodenticide Act) and TSCA (Toxic Substances Control Act). Some EPA regions are now closing out records. Because of that, and the fact that some EPA regions are not providing EPA Headquarters with updated records, it was decided to create a HIST FTTS database. It included records that may not be included in the newer FTTS database updates. This database is no longer updated.

Date of Government Version: 10/19/2006 Date Data Arrived at EDR: 03/01/2007 Date Made Active in Reports: 04/10/2007

Number of Days to Update: 40

Source: Environmental Protection Agency

Telephone: 202-564-2501 Last EDR Contact: 12/17/2008

Next Scheduled EDR Contact: 03/17/2008 Data Release Frequency: No Update Planned

DOT OPS: Incident and Accident Data

Department of Transporation, Office of Pipeline Safety Incident and Accident data.

Date of Government Version: 07/31/2012 Date Data Arrived at EDR: 08/07/2012 Date Made Active in Reports: 09/18/2012

Number of Days to Update: 42

Source: Department of Transporation, Office of Pipeline Safety

Telephone: 202-366-4595 Last EDR Contact: 08/09/2018

Next Scheduled EDR Contact: 11/12/2018 Data Release Frequency: Varies

CONSENT: Superfund (CERCLA) Consent Decrees

Major legal settlements that establish responsibility and standards for cleanup at NPL (Superfund) sites. Released periodically by United States District Courts after settlement by parties to litigation matters.

Date of Government Version: 03/31/2018 Date Data Arrived at EDR: 04/16/2018 Date Made Active in Reports: 06/29/2018

Number of Days to Update: 74

Source: Department of Justice, Consent Decree Library

Telephone: Varies

Last EDR Contact: 10/01/2018

Next Scheduled EDR Contact: 12/31/2018 Data Release Frequency: Varies

BRS: Biennial Reporting System

The Biennial Reporting System is a national system administered by the EPA that collects data on the generation and management of hazardous waste. BRS captures detailed data from two groups: Large Quantity Generators (LQG) and Treatment, Storage, and Disposal Facilities.

Date of Government Version: 12/31/2015
Date Data Arrived at EDR: 02/22/2017
Date Made Active in Reports: 09/28/2017

Number of Days to Update: 218

Source: EPA/NTIS Telephone: 800-424-9346 Last EDR Contact: 08/24/2018

Next Scheduled EDR Contact: 12/03/2018 Data Release Frequency: Biennially

INDIAN RESERV: Indian Reservations

This map layer portrays Indian administered lands of the United States that have any area equal to or greater than 640 acres.

Date of Government Version: 12/31/2014 Date Data Arrived at EDR: 07/14/2015 Date Made Active in Reports: 01/10/2017

Number of Days to Update: 546

Source: USGS

Telephone: 202-208-3710 Last EDR Contact: 07/11/2018

Next Scheduled EDR Contact: 10/22/2018 Data Release Frequency: Semi-Annually

FUSRAP: Formerly Utilized Sites Remedial Action Program

DOE established the Formerly Utilized Sites Remedial Action Program (FUSRAP) in 1974 to remediate sites where radioactive contamination remained from Manhattan Project and early U.S. Atomic Energy Commission (AEC) operations.

Date of Government Version: 08/08/2017 Date Data Arrived at EDR: 09/11/2018 Date Made Active in Reports: 09/14/2018

Number of Days to Update: 3

Source: Department of Energy Telephone: 202-586-3559 Last EDR Contact: 09/11/2018

Next Scheduled EDR Contact: 11/19/2018 Data Release Frequency: Varies

UMTRA: Uranium Mill Tailings Sites

Uranium ore was mined by private companies for federal government use in national defense programs. When the mills shut down, large piles of the sand-like material (mill tailings) remain after uranium has been extracted from the ore. Levels of human exposure to radioactive materials from the piles are low; however, in some cases tailings were used as construction materials before the potential health hazards of the tailings were recognized.

Date of Government Version: 06/23/2017 Date Data Arrived at EDR: 10/11/2017 Date Made Active in Reports: 11/03/2017

Number of Days to Update: 23

Source: Department of Energy Telephone: 505-845-0011 Last EDR Contact: 08/20/2018

Next Scheduled EDR Contact: 12/03/2018 Data Release Frequency: Varies

LEAD SMELTER 1: Lead Smelter Sites

A listing of former lead smelter site locations.

Date of Government Version: 05/13/2018 Date Data Arrived at EDR: 05/30/2018 Date Made Active in Reports: 06/29/2018

Number of Days to Update: 30

Source: Environmental Protection Agency

Telephone: 703-603-8787 Last EDR Contact: 08/09/2018

Next Scheduled EDR Contact: 10/15/2018 Data Release Frequency: Varies

LEAD SMELTER 2: Lead Smelter Sites

A list of several hundred sites in the U.S. where secondary lead smelting was done from 1931and 1964. These sites may pose a threat to public health through ingestion or inhalation of contaminated soil or dust

Date of Government Version: 04/05/2001 Date Data Arrived at EDR: 10/27/2010 Date Made Active in Reports: 12/02/2010

Number of Days to Update: 36

Source: American Journal of Public Health

Telephone: 703-305-6451 Last EDR Contact: 12/02/2009 Next Scheduled EDR Contact: N/A

Data Release Frequency: No Update Planned

US AIRS (AFS): Aerometric Information Retrieval System Facility Subsystem (AFS)

The database is a sub-system of Aerometric Information Retrieval System (AIRS). AFS contains compliance data on air pollution point sources regulated by the U.S. EPA and/or state and local air regulatory agencies. This information comes from source reports by various stationary sources of air pollution, such as electric power plants, steel mills, factories, and universities, and provides information about the air pollutants they produce. Action, air program, air program pollutant, and general level plant data. It is used to track emissions and compliance data from industrial plants.

Date of Government Version: 10/12/2016 Date Data Arrived at EDR: 10/26/2016 Date Made Active in Reports: 02/03/2017

Number of Days to Update: 100

Source: EPA

Telephone: 202-564-2496 Last EDR Contact: 09/26/2017

Next Scheduled EDR Contact: 01/08/2018 Data Release Frequency: Annually

US AIRS MINOR: Air Facility System Data A listing of minor source facilities.

> Date of Government Version: 10/12/2016 Date Data Arrived at EDR: 10/26/2016 Date Made Active in Reports: 02/03/2017

Number of Days to Update: 100

Source: EPA

Telephone: 202-564-2496 Last EDR Contact: 09/26/2017

Next Scheduled EDR Contact: 01/08/2018 Data Release Frequency: Annually

US MINES: Mines Master Index File

Contains all mine identification numbers issued for mines active or opened since 1971. The data also includes violation information.

Date of Government Version: 05/03/2018 Date Data Arrived at EDR: 05/31/2018 Date Made Active in Reports: 06/29/2018

Number of Days to Update: 29

Source: Department of Labor, Mine Safety and Health Administration

Telephone: 303-231-5959 Last EDR Contact: 08/29/2018

Next Scheduled EDR Contact: 12/10/2018 Data Release Frequency: Semi-Annually

US MINES 2: Ferrous and Nonferrous Metal Mines Database Listing

This map layer includes ferrous (ferrous metal mines are facilities that extract ferrous metals, such as iron ore or molybdenum) and nonferrous (Nonferrous metal mines are facilities that extract nonferrous metals, such as gold, silver, copper, zinc, and lead) metal mines in the United States.

Date of Government Version: 12/05/2005 Date Data Arrived at EDR: 02/29/2008 Date Made Active in Reports: 04/18/2008

Number of Days to Update: 49

Source: USGS

Telephone: 703-648-7709 Last EDR Contact: 08/31/2018

Next Scheduled EDR Contact: 12/10/2018 Data Release Frequency: Varies

US MINES 3: Active Mines & Mineral Plants Database Listing

Active Mines and Mineral Processing Plant operations for commodities monitored by the Minerals Information Team of the USGS.

Date of Government Version: 04/14/2011 Date Data Arrived at EDR: 06/08/2011 Date Made Active in Reports: 09/13/2011

Number of Days to Update: 97

Source: USGS

Telephone: 703-648-7709 Last EDR Contact: 08/31/2018

Next Scheduled EDR Contact: 12/10/2018

Data Release Frequency: Varies

ABANDONED MINES: Abandoned Mines

An inventory of land and water impacted by past mining (primarily coal mining) is maintained by OSMRE to provide information needed to implement the Surface Mining Control and Reclamation Act of 1977 (SMCRA). The inventory contains information on the location, type, and extent of AML impacts, as well as, information on the cost associated with the reclamation of those problems. The inventory is based upon field surveys by State, Tribal, and OSMRE program officials. It is dynamic to the extent that it is modified as new problems are identified and existing problems are reclaimed.

Date of Government Version: 09/10/2018 Date Data Arrived at EDR: 09/11/2018 Date Made Active in Reports: 09/14/2018

Number of Days to Update: 3

Source: Department of Interior Telephone: 202-208-2609 Last EDR Contact: 09/10/2018

Next Scheduled EDR Contact: 12/24/2018 Data Release Frequency: Quarterly

FINDS: Facility Index System/Facility Registry System

Facility Index System. FINDS contains both facility information and 'pointers' to other sources that contain more detail. EDR includes the following FINDS databases in this report: PCS (Permit Compliance System), AIRS (Aerometric Information Retrieval System), DOCKET (Enforcement Docket used to manage and track information on civil judicial enforcement cases for all environmental statutes), FURS (Federal Underground Injection Control), C-DOCKET (Criminal Docket System used to track criminal enforcement actions for all environmental statutes), FFIS (Federal Facilities Information System), STATE (State Environmental Laws and Statutes), and PADS (PCB Activity Data System).

Date of Government Version: 02/21/2018 Date Data Arrived at EDR: 02/23/2018 Date Made Active in Reports: 03/23/2018

Number of Days to Update: 28

Source: EPA

Telephone: (415) 947-8000 Last EDR Contact: 09/18/2018

Next Scheduled EDR Contact: 12/17/2018 Data Release Frequency: Quarterly

DOCKET HWC: Hazardous Waste Compliance Docket Listing

A complete list of the Federal Agency Hazardous Waste Compliance Docket Facilities.

Date of Government Version: 01/04/2018 Date Data Arrived at EDR: 01/19/2018 Date Made Active in Reports: 04/13/2018

Number of Days to Update: 84

Source: Environmental Protection Agency

Telephone: 202-564-0527 Last EDR Contact: 08/31/2018

Next Scheduled EDR Contact: 12/10/2018 Data Release Frequency: Varies

UXO: Unexploded Ordnance Sites

A listing of unexploded ordnance site locations

Date of Government Version: 09/30/2017 Date Data Arrived at EDR: 06/19/2018 Date Made Active in Reports: 09/14/2018

Number of Days to Update: 87

Source: Department of Defense Telephone: 703-704-1564 Last EDR Contact: 07/13/2018

Next Scheduled EDR Contact: 10/29/2018 Data Release Frequency: Varies

ECHO: Enforcement & Compliance History Information

ECHO provides integrated compliance and enforcement information for about 800,000 regulated facilities nationwide.

Date of Government Version: 09/02/2018 Date Data Arrived at EDR: 09/05/2018 Date Made Active in Reports: 09/14/2018

Number of Days to Update: 9

Source: Environmental Protection Agency

Telephone: 202-564-2280 Last EDR Contact: 09/05/2018

Next Scheduled EDR Contact: 12/17/2018 Data Release Frequency: Quarterly

FUELS PROGRAM: EPA Fuels Program Registered Listing

This listing includes facilities that are registered under the Part 80 (Code of Federal Regulations) EPA Fuels

Programs. All companies now are required to submit new and updated registrations.

Date of Government Version: 05/21/2018 Date Data Arrived at EDR: 05/23/2018 Date Made Active in Reports: 09/07/2018

Number of Days to Update: 107

Source: EPA

Telephone: 800-385-6164 Last EDR Contact: 08/22/2018

Next Scheduled EDR Contact: 12/03/2018 Data Release Frequency: Quarterly

CA BOND EXP. PLAN: Bond Expenditure Plan

Department of Health Services developed a site-specific expenditure plan as the basis for an appropriation of Hazardous Substance Cleanup Bond Act funds. It is not updated.

Date of Government Version: 01/01/1989 Source:

Date Data Arrived at EDR: 07/27/1994 Date Made Active in Reports: 08/02/1994

Number of Days to Update: 6

Source: Department of Health Services

Telephone: 916-255-2118 Last EDR Contact: 05/31/1994 Next Scheduled EDR Contact: N/A

Data Release Frequency: No Update Planned

CORTESE: "Cortese" Hazardous Waste & Substances Sites List

The sites for the list are designated by the State Water Resource Control Board (LUST), the Integrated Waste Board (SWF/LS), and the Department of Toxic Substances Control (Cal-Sites).

Date of Government Version: 06/25/2018 Date Data Arrived at EDR: 06/27/2018 Date Made Active in Reports: 08/06/2018

Number of Days to Update: 40

Source: CAL EPA/Office of Emergency Information

Telephone: 916-323-3400 Last EDR Contact: 09/25/2018

Next Scheduled EDR Contact: 01/07/2019 Data Release Frequency: Quarterly

CUPA SAN FRANCISCO CO: CUPA Facility Listing

Cupa facilities

Date of Government Version: 09/11/2018 Date Data Arrived at EDR: 09/12/2018 Date Made Active in Reports: 09/19/2018

Number of Days to Update: 7

Source: San Francisco County Department of Environmental Health

Telephone: 415-252-3896 Last EDR Contact: 08/01/2018

Next Scheduled EDR Contact: 11/19/2018 Data Release Frequency: Varies

CUPA LIVERMORE-PLEASANTON: CUPA Facility Listing

list of facilities associated with the various CUPA programs in Livermore-Pleasanton

Date of Government Version: 04/03/2018 Date Data Arrived at EDR: 05/07/2018 Date Made Active in Reports: 06/15/2018

Number of Days to Update: 39

Source: Livermore-Pleasanton Fire Department

Telephone: 925-454-2361 Last EDR Contact: 08/24/2018

Next Scheduled EDR Contact: 11/26/2018 Data Release Frequency: Varies

DRYCLEAN AVAQMD: Antelope Valley Air Quality Management District Drycleaner Listing

A listing of dry cleaners in the Antelope Valley Air Quality Management District.

Date of Government Version: 06/25/2018 Date Data Arrived at EDR: 06/28/2018 Date Made Active in Reports: 08/06/2018

Number of Days to Update: 39

Source: Antelope Valley Air Quality Management District

Telephone: 661-723-8070 Last EDR Contact: 10/01/2018

Next Scheduled EDR Contact: 12/17/2018

Data Release Frequency: Varies

DRYCLEANERS: Cleaner Facilities

A list of drycleaner related facilities that have EPA ID numbers. These are facilities with certain SIC codes: power laundries, family and commercial; garment pressing and cleaner's agents; linen supply; coin-operated laundries and cleaning; drycleaning plants, except rugs; carpet and upholster cleaning; industrial launderers; laundry and garment services.

Date of Government Version: 05/31/2018 Date Data Arrived at EDR: 06/20/2018 Date Made Active in Reports: 08/06/2018

Number of Days to Update: 47

Source: Department of Toxic Substance Control

Telephone: 916-327-4498 Last EDR Contact: 08/29/2018

Next Scheduled EDR Contact: 12/17/2018 Data Release Frequency: Annually

DRYCLEAN SOUTH COAST: South Coast Air Quality Management District Drycleaner Listing

A listing of dry cleaners in the South Coast Air Quality Management District

Date of Government Version: 08/24/2018 Date Data Arrived at EDR: 08/30/2018 Date Made Active in Reports: 10/01/2018

Number of Days to Update: 32

Source: South Coast Air Quality Management District

Telephone: 909-396-3211 Last EDR Contact: 08/22/2018

Next Scheduled EDR Contact: 12/10/2018 Data Release Frequency: Varies

EMI: Emissions Inventory Data

Toxics and criteria pollutant emissions data collected by the ARB and local air pollution agencies.

Date of Government Version: 12/31/2017 Date Data Arrived at EDR: 06/20/2018 Date Made Active in Reports: 08/06/2018

Number of Days to Update: 47

Source: California Air Resources Board

Telephone: 916-322-2990 Last EDR Contact: 09/21/2018

Next Scheduled EDR Contact: 12/31/2018 Data Release Frequency: Varies

ENF: Enforcement Action Listing

A listing of Water Board Enforcement Actions. Formal is everything except Oral/Verbal Communication, Notice of Violation, Expedited Payment Letter, and Staff Enforcement Letter.

Date of Government Version: 08/01/2018 Date Data Arrived at EDR: 08/02/2018 Date Made Active in Reports: 09/07/2018

Number of Days to Update: 36

Source: State Water Resoruces Control Board

Telephone: 916-445-9379 Last EDR Contact: 08/01/2018

Next Scheduled EDR Contact: 11/05/2018 Data Release Frequency: Varies

Financial Assurance 1: Financial Assurance Information Listing

Financial Assurance information

Date of Government Version: 07/17/2018 Date Data Arrived at EDR: 07/24/2018 Date Made Active in Reports: 09/10/2018

Number of Days to Update: 48

Source: Department of Toxic Substances Control

Telephone: 916-255-3628 Last EDR Contact: 07/17/2018

Next Scheduled EDR Contact: 11/05/2018 Data Release Frequency: Varies

Financial Assurance 2: Financial Assurance Information Listing

A listing of financial assurance information for solid waste facilities. Financial assurance is intended to ensure that resources are available to pay for the cost of closure, post-closure care, and corrective measures if the owner or operator of a regulated facility is unable or unwilling to pay.

Date of Government Version: 08/14/2018 Date Data Arrived at EDR: 08/16/2018 Date Made Active in Reports: 09/10/2018

Number of Days to Update: 25

Source: California Integrated Waste Management Board

Telephone: 916-341-6066 Last EDR Contact: 08/07/2018

Next Scheduled EDR Contact: 11/26/2018 Data Release Frequency: Varies

HAZNET: Facility and Manifest Data

Facility and Manifest Data. The data is extracted from the copies of hazardous waste manifests received each year by the DTSC. The annual volume of manifests is typically 700,000 - 1,000,000 annually, representing approximately 350,000 - 500,000 shipments. Data are from the manifests submitted without correction, and therefore many contain some invalid values for data elements such as generator ID, TSD ID, waste category, and disposal method. This database begins with calendar year 1993.

Date of Government Version: 12/31/2016 Date Data Arrived at EDR: 07/12/2017 Date Made Active in Reports: 10/17/2017

Number of Days to Update: 97

Source: California Environmental Protection Agency

Telephone: 916-255-1136 Last EDR Contact: 07/13/2018

Next Scheduled EDR Contact: 10/22/2018 Data Release Frequency: Annually

ICE: ICE

Contains data pertaining to the Permitted Facilities with Inspections / Enforcements sites tracked in Envirostor.

Date of Government Version: 08/20/2018 Date Data Arrived at EDR: 08/21/2018 Date Made Active in Reports: 09/10/2018

Number of Days to Update: 20

Source: Department of Toxic Subsances Control

Telephone: 877-786-9427 Last EDR Contact: 08/21/2018

Next Scheduled EDR Contact: 12/03/2018 Data Release Frequency: Quarterly

HIST CORTESE: Hazardous Waste & Substance Site List

The sites for the list are designated by the State Water Resource Control Board [LUST], the Integrated Waste Board [SWF/LS], and the Department of Toxic Substances Control [CALSITES]. This listing is no longer updated by the

state agency.

Date of Government Version: 04/01/2001 Date Data Arrived at EDR: 01/22/2009 Date Made Active in Reports: 04/08/2009

Number of Days to Update: 76

Source: Department of Toxic Substances Control

Telephone: 916-323-3400 Last EDR Contact: 01/22/2009 Next Scheduled EDR Contact: N/A

Data Release Frequency: No Update Planned

HWP: EnviroStor Permitted Facilities Listing

Detailed information on permitted hazardous waste facilities and corrective action ("cleanups") tracked in EnviroStor.

Date of Government Version: 08/20/2018 Date Data Arrived at EDR: 08/21/2018 Date Made Active in Reports: 09/10/2018

Number of Days to Update: 20

Source: Department of Toxic Substances Control

Telephone: 916-323-3400 Last EDR Contact: 08/21/2018

Next Scheduled EDR Contact: 12/03/2018
Data Release Frequency: Quarterly

HWT: Registered Hazardous Waste Transporter Database

A listing of hazardous waste transporters. In California, unless specifically exempted, it is unlawful for any person to transport hazardous wastes unless the person holds a valid registration issued by DTSC. A hazardous waste transporter registration is valid for one year and is assigned a unique registration number.

Date of Government Version: 07/09/2018 Date Data Arrived at EDR: 07/11/2018 Date Made Active in Reports: 08/24/2018

Number of Days to Update: 44

Source: Department of Toxic Substances Control

Telephone: 916-440-7145 Last EDR Contact: 07/11/2018

Next Scheduled EDR Contact: 10/22/2018 Data Release Frequency: Quarterly

MINES: Mines Site Location Listing

A listing of mine site locations from the Office of Mine Reclamation.

Date of Government Version: 06/11/2018 Date Data Arrived at EDR: 06/13/2018 Date Made Active in Reports: 08/06/2018

Number of Days to Update: 54

Source: Department of Conservation

Telephone: 916-322-1080 Last EDR Contact: 09/12/2018

Next Scheduled EDR Contact: 12/24/2018 Data Release Frequency: Quarterly

MWMP: Medical Waste Management Program Listing

The Medical Waste Management Program (MWMP) ensures the proper handling and disposal of medical waste by permitting and inspecting medical waste Offsite Treatment Facilities (PDF) and Transfer Stations (PDF) throughout the state. MWMP also oversees all Medical Waste Transporters.

Date of Government Version: 05/23/2018 Date Data Arrived at EDR: 06/06/2018 Date Made Active in Reports: 07/18/2018

Number of Days to Update: 42

Source: Department of Public Health Telephone: 916-558-1784

Last EDR Contact: 09/05/2018 Next Scheduled EDR Contact: 12/17/2018

Data Release Frequency: Varies

NPDES: NPDES Permits Listing

A listing of NPDES permits, including stormwater.

Date of Government Version: 08/09/2018 Date Data Arrived at EDR: 08/10/2018 Date Made Active in Reports: 09/10/2018

Number of Days to Update: 31

Source: State Water Resources Control Board

Telephone: 916-445-9379 Last EDR Contact: 08/10/2018

Next Scheduled EDR Contact: 11/26/2018 Data Release Frequency: Quarterly

PEST LIC: Pesticide Regulation Licenses Listing

A listing of licenses and certificates issued by the Department of Pesticide Regulation. The DPR issues licenses and/or certificates to: Persons and businesses that apply or sell pesticides; Pest control dealers and brokers;

Persons who advise on agricultural pesticide applications.

Date of Government Version: 06/04/2018 Date Data Arrived at EDR: 06/06/2018 Date Made Active in Reports: 07/19/2018

Number of Days to Update: 43

Source: Department of Pesticide Regulation

Telephone: 916-445-4038 Last EDR Contact: 09/05/2018

Next Scheduled EDR Contact: 12/17/2018 Data Release Frequency: Quarterly

PROC: Certified Processors Database A listing of certified processors.

> Date of Government Version: 06/11/2018 Date Data Arrived at EDR: 06/13/2018 Date Made Active in Reports: 08/06/2018

Number of Days to Update: 54

Source: Department of Conservation

Telephone: 916-323-3836 Last EDR Contact: 09/12/2018

Next Scheduled EDR Contact: 12/24/2018
Data Release Frequency: Quarterly

NOTIFY 65: Proposition 65 Records

Listings of all Proposition 65 incidents reported to counties by the State Water Resources Control Board and the Regional Water Quality Control Board. This database is no longer updated by the reporting agency.

Date of Government Version: 06/18/2018 Date Data Arrived at EDR: 06/20/2018 Date Made Active in Reports: 08/06/2018

Number of Days to Update: 47

Source: State Water Resources Control Board

Telephone: 916-445-3846 Last EDR Contact: 09/17/2018

Next Scheduled EDR Contact: 12/31/2018
Data Release Frequency: No Update Planned

UIC: UIC Listing

A listing of wells identified as underground injection wells, in the California Oil and Gas Wells database.

Date of Government Version: 04/27/2018 Date Data Arrived at EDR: 06/13/2018 Date Made Active in Reports: 07/17/2018

Number of Days to Update: 34

Source: Deaprtment of Conservation Telephone: 916-445-2408

Last EDR Contact: 09/13/2018

Next Scheduled EDR Contact: 12/24/2018 Data Release Frequency: Varies

WASTEWATER PITS: Oil Wastewater Pits Listing

Water officials discovered that oil producers have been dumping chemical-laden wastewater into hundreds of unlined pits that are operating without proper permits. Inspections completed by the Central Valley Regional Water Quality Control Board revealed the existence of previously unidentified waste sites. The water boards review found that more than one-third of the region's active disposal pits are operating without permission.

Date of Government Version: 05/08/2018 Date Data Arrived at EDR: 07/11/2018 Date Made Active in Reports: 09/13/2018

Number of Days to Update: 64

Source: RWQCB, Central Valley Region

Telephone: 559-445-5577 Last EDR Contact: 07/11/2018

Next Scheduled EDR Contact: 10/22/2018 Data Release Frequency: Varies

WDS: Waste Discharge System

Sites which have been issued waste discharge requirements.

Date of Government Version: 06/19/2007 Date Data Arrived at EDR: 06/20/2007 Date Made Active in Reports: 06/29/2007

Number of Days to Update: 9

Source: State Water Resources Control Board

Telephone: 916-341-5227 Last EDR Contact: 08/17/2018

Next Scheduled EDR Contact: 12/03/2018 Data Release Frequency: Quarterly

WIP: Well Investigation Program Case List

Well Investigation Program case in the San Gabriel and San Fernando Valley area.

Date of Government Version: 07/03/2009 Date Data Arrived at EDR: 07/21/2009 Date Made Active in Reports: 08/03/2009

Number of Days to Update: 13

Source: Los Angeles Water Quality Control Board

Telephone: 213-576-6726 Last EDR Contact: 09/25/2018

Next Scheduled EDR Contact: 01/07/2019

Data Release Frequency: Varies

MILITARY PRIV SITES: Military Privatized Sites (GEOTRACKER)

Military privatized sites

Date of Government Version: 06/11/2018 Date Data Arrived at EDR: 06/13/2018 Date Made Active in Reports: 07/18/2018

Number of Days to Update: 35

Source: State Water Resources Control Board

Telephone: 866-480-1028 Last EDR Contact: 12/12/2018

Next Scheduled EDR Contact: 12/24/2018

Data Release Frequency: Varies

CERS: CalEPA Regulated Site Portal Data

The CalEPA Regulated Site Portal database combines data about environmentally regulated sites and facilities in California into a single database. It combines data from a variety of state and federal databases, and provides an overview of regulated activities across the spectrum of environmental programs for any given location in California. These activities include hazardous materials and waste, state and federal cleanups, impacted ground and surface waters, and toxic materials

Date of Government Version: 07/23/2018 Date Data Arrived at EDR: 07/25/2018 Date Made Active in Reports: 09/05/2018

Number of Days to Update: 42

Source: California Environmental Protection Agency

Telephone: 916-323-2514 Last EDR Contact: 07/25/2018

Next Scheduled EDR Contact: 11/05/2018

Data Release Frequency: Varies

PROJECT: Project Sites (GEOTRACKER)

Projects sites

Date of Government Version: 06/11/2018 Date Data Arrived at EDR: 06/13/2018 Date Made Active in Reports: 07/18/2018

Number of Days to Update: 35

Source: State Water Resources Control Board

Telephone: 866-480-1028 Last EDR Contact: 12/12/2018

Next Scheduled EDR Contact: 12/24/2018

Data Release Frequency: Varies

SAMPLING POINT: Sampling Point? Public Sites (GEOTRACKER)

Sampling point - public sites

Date of Government Version: 06/11/2018 Date Data Arrived at EDR: 06/13/2018 Date Made Active in Reports: 07/18/2018

Number of Days to Update: 35

Source: State Water Resources Control Board

Telephone: 866-480-1028 Last EDR Contact: 12/12/2018

Next Scheduled EDR Contact: 12/24/2018 Data Release Frequency: Varies

NON-CASE INFO: Non-Case Information Sites (GEOTRACKER)

Non-Case Information sites

Date of Government Version: 06/11/2018 Date Data Arrived at EDR: 06/13/2018 Date Made Active in Reports: 07/18/2018

Number of Days to Update: 35

Source: State Water Resources Control Board

Telephone: 866-480-1028 Last EDR Contact: 12/12/2018

Next Scheduled EDR Contact: 12/24/2018 Data Release Frequency: Varies

OTHER OIL GAS: Other Oil & Gas Projects Sites (GEOTRACKER)

Other Oil & Gas Projects sites

Date of Government Version: 06/11/2018 Date Data Arrived at EDR: 06/13/2018 Date Made Active in Reports: 07/18/2018

Number of Days to Update: 35

Source: State Water Resources Control Board

Telephone: 866-480-1028 Last EDR Contact: 12/12/2018

Next Scheduled EDR Contact: 12/24/2018

Data Release Frequency: Varies

CIWQS: California Integrated Water Quality System

The California Integrated Water Quality System (CIWQS) is a computer system used by the State and Regional Water Quality Control Boards to track information about places of environmental interest, manage permits and other orders, track inspections, and manage violations and enforcement activities.

Date of Government Version: 06/04/2018 Date Data Arrived at EDR: 06/06/2018 Date Made Active in Reports: 07/13/2018

Number of Days to Update: 37

Source: State Water Resources Control Board

Telephone: 866-794-4977 Last EDR Contact: 09/05/2018

Next Scheduled EDR Contact: 12/17/2018

Data Release Frequency: Varies

WDR: Waste Discharge Requirements Listing

In general, the Waste Discharge Requirements (WDRs) Program (sometimes also referred to as the "Non Chapter 15 (Non 15) Program") regulates point discharges that are exempt pursuant to Subsection 20090 of Title 27 and not subject to the Federal Water Pollution Control Act. Exemptions from Title 27 may be granted for nine categories of discharges (e.g., sewage, wastewater, etc.) that meet, and continue to meet, the preconditions listed for each specific exemption. The scope of the WDRs Program also includes the discharge of wastes classified as inert, pursuant to section 20230 of Title 27.

Date of Government Version: 06/11/2018 Date Data Arrived at EDR: 06/13/2018 Date Made Active in Reports: 09/14/2018

Number of Days to Update: 93

Source: State Water Resources Control Board

Telephone: 916-341-5810 Last EDR Contact: 09/12/2018

Next Scheduled EDR Contact: 12/24/2018 Data Release Frequency: Quarterly

UIC GEO: Underground Injection Control Sites (GEOTRACKER)

Underground control injection sites

Date of Government Version: 06/11/2018 Date Data Arrived at EDR: 06/13/2018 Date Made Active in Reports: 07/18/2018

Number of Days to Update: 35

Source: State Water Resource Control Board

Telephone: 866-480-1028 Last EDR Contact: 12/12/2018

Next Scheduled EDR Contact: 12/24/2018 Data Release Frequency: Varies

PROD WATER PONDS: Produced Water Ponds Sites (GEOTRACKER)

Produced water ponds sites

Date of Government Version: 06/11/2018 Date Data Arrived at EDR: 06/13/2018 Date Made Active in Reports: 07/18/2018

Number of Days to Update: 35

Source: State Water Resources Control Board

Telephone: 866-480-1028 Last EDR Contact: 12/12/2018

Next Scheduled EDR Contact: 12/24/2018

Data Release Frequency: Varies

WELL STIM PROJ: Well Stimulation Project (GEOTRACKER)

Includes areas of groundwater monitoring plans, a depiction of the monitoring network, and the facilities, boundaries, and subsurface characteristics of the oilfield and the features (oil and gas wells, produced water ponds, UIC wells, water supply wells, etc?) being monitored

Date of Government Version: 06/11/2018 Date Data Arrived at EDR: 06/13/2018 Date Made Active in Reports: 07/18/2018

Number of Days to Update: 35

Source: State Water Resources Control Board

Telephone: 866-480-1028 Last EDR Contact: 12/12/2018

Next Scheduled EDR Contact: 12/24/2018 Data Release Frequency: Varies

EDR HIGH RISK HISTORICAL RECORDS

EDR Exclusive Records

EDR MGP: EDR Proprietary Manufactured Gas Plants

The EDR Proprietary Manufactured Gas Plant Database includes records of coal gas plants (manufactured gas plants) compiled by EDR's researchers. Manufactured gas sites were used in the United States from the 1800's to 1950's to produce a gas that could be distributed and used as fuel. These plants used whale oil, rosin, coal, or a mixture of coal, oil, and water that also produced a significant amount of waste. Many of the byproducts of the gas production, such as coal tar (oily waste containing volatile and non-volatile chemicals), sludges, oils and other compounds are potentially hazardous to human health and the environment. The byproduct from this process was frequently disposed of directly at the plant site and can remain or spread slowly, serving as a continuous source of soil and groundwater contamination.

Date of Government Version: N/A Source: EDR, Inc. Date Data Arrived at EDR: N/A Telephone: N/A Last EDR Contact: N/A Date Made Active in Reports: N/A

Number of Days to Update: N/A

Next Scheduled EDR Contact: N/A

Data Release Frequency: No Update Planned

EDR Hist Auto: EDR Exclusive Historical Auto Stations

EDR has searched selected national collections of business directories and has collected listings of potential gas station/filling station/service station sites that were available to EDR researchers. EDR's review was limited to those categories of sources that might, in EDR's opinion, include gas station/filling station/service station establishments. The categories reviewed included, but were not limited to gas, gas station, gasoline station, filling station, auto, automobile repair, auto service station, service station, etc. This database falls within a category of information EDR classifies as "High Risk Historical Records", or HRHR. EDR's HRHR effort presents unique and sometimes proprietary data about past sites and operations that typically create environmental concerns, but may not show up in current government records searches.

Date of Government Version: N/A Date Data Arrived at EDR: N/A Date Made Active in Reports: N/A

Number of Days to Update: N/A

Source: EDR, Inc. Telephone: N/A Last EDR Contact: N/A

Next Scheduled EDR Contact: N/A Data Release Frequency: Varies

EDR Hist Cleaner: EDR Exclusive Historical Cleaners

EDR has searched selected national collections of business directories and has collected listings of potential dry cleaner sites that were available to EDR researchers. EDR's review was limited to those categories of sources that might, in EDR's opinion, include dry cleaning establishments. The categories reviewed included, but were not limited to dry cleaners, cleaners, laundry, laundromat, cleaning/laundry, wash & dry etc. This database falls within a category of information EDR classifies as "High Risk Historical Records", or HRHR. EDR's HRHR effort presents unique and sometimes proprietary data about past sites and operations that typically create environmental concerns, but may not show up in current government records searches.

Date of Government Version: N/A Date Data Arrived at EDR: N/A Date Made Active in Reports: N/A

Number of Days to Update: N/A

Source: EDR, Inc. Telephone: N/A Last EDR Contact: N/A

Next Scheduled EDR Contact: N/A Data Release Frequency: Varies

EDR RECOVERED GOVERNMENT ARCHIVES

Exclusive Recovered Govt. Archives

RGA LF: Recovered Government Archive Solid Waste Facilities List

The EDR Recovered Government Archive Landfill database provides a list of landfills derived from historical databases and includes many records that no longer appear in current government lists. Compiled from Records formerly available from the Department of Resources Recycling and Recovery in California.

Date of Government Version: N/A Date Data Arrived at EDR: 07/01/2013 Date Made Active in Reports: 01/13/2014

Number of Days to Update: 196

Source: Department of Resources Recycling and Recovery

Telephone: N/A

Last EDR Contact: 06/01/2012 Next Scheduled EDR Contact: N/A Data Release Frequency: Varies

RGA LUST: Recovered Government Archive Leaking Underground Storage Tank

The EDR Recovered Government Archive Leaking Underground Storage Tank database provides a list of LUST incidents derived from historical databases and includes many records that no longer appear in current government lists. Compiled from Records formerly available from the State Water Resources Control Board in California.

Date of Government Version: N/A Date Data Arrived at EDR: 07/01/2013 Date Made Active in Reports: 12/30/2013 Number of Days to Update: 182

Telephone: N/A

Last EDR Contact: 06/01/2012 Next Scheduled EDR Contact: N/A Data Release Frequency: Varies

Source: State Water Resources Control Board

COUNTY RECORDS

ALAMEDA COUNTY:

CS ALAMEDA: Contaminated Sites

A listing of contaminated sites overseen by the Toxic Release Program (oil and groundwater contamination from chemical releases and spills) and the Leaking Underground Storage Tank Program (soil and ground water contamination from leaking petroleum USTs).

Date of Government Version: 08/03/2018 Date Data Arrived at EDR: 08/06/2018 Date Made Active in Reports: 09/05/2018

Number of Days to Update: 30

Source: Alameda County Environmental Health Services

Telephone: 510-567-6700 Last EDR Contact: 08/01/2018

Next Scheduled EDR Contact: 10/22/2018 Data Release Frequency: Semi-Annually

UST ALAMEDA: Underground Tanks

Underground storage tank sites located in Alameda county.

Date of Government Version: 07/06/2018 Date Data Arrived at EDR: 07/10/2018 Date Made Active in Reports: 09/11/2018

Number of Days to Update: 63

Source: Alameda County Environmental Health Services

Telephone: 510-567-6700 Last EDR Contact: 07/05/2018

Next Scheduled EDR Contact: 04/24/2047 Data Release Frequency: Semi-Annually

AMADOR COUNTY:

CUPA AMADOR: CUPA Facility List

Cupa Facility List

Date of Government Version: 07/01/2018 Date Data Arrived at EDR: 07/24/2018 Date Made Active in Reports: 08/20/2018

Number of Days to Update: 27

Source: Amador County Environmental Health

Telephone: 209-223-6439 Last EDR Contact: 08/29/2018

Next Scheduled EDR Contact: 12/17/2018

Data Release Frequency: Varies

BUTTE COUNTY:

CUPA BUTTE: CUPA Facility Listing

Cupa facility list.

Date of Government Version: 04/21/2017 Date Data Arrived at EDR: 04/25/2017 Date Made Active in Reports: 08/09/2017

Number of Days to Update: 106

Source: Public Health Department Telephone: 530-538-7149 Last EDR Contact: 07/05/2018

Next Scheduled EDR Contact: 10/22/2018 Data Release Frequency: No Update Planned

CALVERAS COUNTY:

CUPA CALVERAS: CUPA Facility Listing

Cupa Facility Listing

Date of Government Version: 08/02/2018 Date Data Arrived at EDR: 08/06/2018 Date Made Active in Reports: 08/20/2018

Number of Days to Update: 14

Source: Calveras County Environmental Health

Telephone: 209-754-6399 Last EDR Contact: 09/24/2018

Next Scheduled EDR Contact: 01/07/2019 Data Release Frequency: Quarterly

COLUSA COUNTY:

CUPA COLUSA: CUPA Facility List

Cupa facility list.

Date of Government Version: 05/23/2018 Date Data Arrived at EDR: 05/24/2018 Date Made Active in Reports: 07/13/2018

Number of Days to Update: 50

Source: Health & Human Services Telephone: 530-458-0396 Last EDR Contact: 08/17/2018

Next Scheduled EDR Contact: 11/19/2018 Data Release Frequency: Semi-Annually

CONTRA COSTA COUNTY:

SL CONTRA COSTA: Site List

List includes sites from the underground tank, hazardous waste generator and business plan/2185 programs.

Date of Government Version: 08/20/2018 Date Data Arrived at EDR: 08/21/2018 Date Made Active in Reports: 09/11/2018

Number of Days to Update: 21

Source: Contra Costa Health Services Department

Telephone: 925-646-2286 Last EDR Contact: 07/30/2018

Next Scheduled EDR Contact: 11/12/2018 Data Release Frequency: Semi-Annually

DEL NORTE COUNTY:

CUPA DEL NORTE: CUPA Facility List

Cupa Facility list

Date of Government Version: 04/27/2018 Date Data Arrived at EDR: 05/02/2018 Date Made Active in Reports: 06/15/2018

Number of Days to Update: 44

Source: Del Norte County Environmental Health Division

Telephone: 707-465-0426 Last EDR Contact: 07/24/2018

Next Scheduled EDR Contact: 11/12/2018

Data Release Frequency: Varies

EL DORADO COUNTY:

CUPA EL DORADO: CUPA Facility List

CUPA facility list.

Date of Government Version: 09/04/2018 Date Data Arrived at EDR: 09/05/2018 Date Made Active in Reports: 09/18/2018

Number of Days to Update: 13

Source: El Dorado County Environmental Management Department

Telephone: 530-621-6623 Last EDR Contact: 07/30/2018

Next Scheduled EDR Contact: 11/12/2018 Data Release Frequency: Varies

FRESNO COUNTY:

CUPA FRESNO: CUPA Resources List

Certified Unified Program Agency. CUPA's are responsible for implementing a unified hazardous materials and hazardous waste management regulatory program. The agency provides oversight of businesses that deal with hazardous materials, operate underground storage tanks or aboveground storage tanks.

Date of Government Version: 07/11/2018 Date Data Arrived at EDR: 07/17/2018 Date Made Active in Reports: 08/30/2018

Number of Days to Update: 44

Source: Dept. of Community Health Telephone: 559-445-3271 Last EDR Contact: 10/01/2019

Next Scheduled EDR Contact: 01/14/2019 Data Release Frequency: Semi-Annually

GLENN COUNTY:

CUPA GLENN: CUPA Facility List

Cupa facility list

Date of Government Version: 01/22/2018 Date Data Arrived at EDR: 01/24/2018 Date Made Active in Reports: 03/14/2018

Number of Days to Update: 49

Source: Glenn County Air Pollution Control District

Telephone: 830-934-6500 Last EDR Contact: 07/17/2018

Next Scheduled EDR Contact: 11/05/2018 Data Release Frequency: Varies

HUMBOLDT COUNTY:

CUPA HUMBOLDT: CUPA Facility List

CUPA facility list.

Date of Government Version: 07/11/2018 Date Data Arrived at EDR: 07/13/2018 Date Made Active in Reports: 08/22/2018

Number of Days to Update: 40

Source: Humboldt County Environmental Health

Telephone: N/A

Last EDR Contact: 08/20/2018

Next Scheduled EDR Contact: 12/03/2018 Data Release Frequency: Semi-Annually

IMPERIAL COUNTY:

CUPA IMPERIAL: CUPA Facility List

Cupa facility list.

Date of Government Version: 07/17/2018 Date Data Arrived at EDR: 07/24/2018 Date Made Active in Reports: 09/05/2018

Number of Days to Update: 43

Source: San Diego Border Field Office

Telephone: 760-339-2777 Last EDR Contact: 07/17/2018

Next Scheduled EDR Contact: 11/05/2018

Data Release Frequency: Varies

INYO COUNTY:

CUPA INYO: CUPA Facility List

Cupa facility list.

Date of Government Version: 04/02/2018 Date Data Arrived at EDR: 04/03/2018 Date Made Active in Reports: 06/14/2018

Number of Days to Update: 72

Source: Inyo County Environmental Health Services

Telephone: 760-878-0238 Last EDR Contact: 10/01/2018

Next Scheduled EDR Contact: 12/03/2018

Data Release Frequency: Varies

KERN COUNTY:

UST KERN: Underground Storage Tank Sites & Tank Listing

Kern County Sites and Tanks Listing.

Date of Government Version: 07/20/2018 Date Data Arrived at EDR: 07/25/2018 Date Made Active in Reports: 09/12/2018

Number of Days to Update: 49

Source: Kern County Environment Health Services Department

Telephone: 661-862-8700 Last EDR Contact: 07/20/2018

Next Scheduled EDR Contact: 11/19/2018 Data Release Frequency: Quarterly

KINGS COUNTY:

CUPA KINGS: CUPA Facility List

A listing of sites included in the county's Certified Unified Program Agency database. California's Secretary for Environmental Protection established the unified hazardous materials and hazardous waste regulatory program as required by chapter 6.11 of the California Health and Safety Code. The Unified Program consolidates the administration, permits, inspections, and enforcement activities.

Date of Government Version: 08/23/2018 Date Data Arrived at EDR: 08/24/2018 Date Made Active in Reports: 09/18/2018

Number of Days to Update: 25

Source: Kings County Department of Public Health

Telephone: 559-584-1411 Last EDR Contact: 08/17/2018

Next Scheduled EDR Contact: 12/03/2018
Data Release Frequency: Varies

LAKE COUNTY:

CUPA LAKE: CUPA Facility List

Cupa facility list

Date of Government Version: 08/08/2018 Date Data Arrived at EDR: 08/09/2018 Date Made Active in Reports: 08/22/2018

Number of Days to Update: 13

Source: Lake County Environmental Health

Telephone: 707-263-1164 Last EDR Contact: 07/16/2018

Next Scheduled EDR Contact: 10/29/2018 Data Release Frequency: Varies

LASSEN COUNTY:

CUPA LASSEN: CUPA Facility List

Cupa facility list

Date of Government Version: 07/27/2018 Date Data Arrived at EDR: 08/06/2018 Date Made Active in Reports: 09/05/2018

Number of Days to Update: 30

Source: Lassen County Environmental Health

Telephone: 530-251-8528 Last EDR Contact: 08/01/2018

Next Scheduled EDR Contact: 11/05/2018

Data Release Frequency: Varies

LOS ANGELES COUNTY:

AOCONCERN: San Gabriel Valley Areas of Concern

San Gabriel Valley areas where VOC contamination is at or above the MCL as designated by region 9 EPA office.

Date of Government Version: 03/30/2009 Date Data Arrived at EDR: 03/31/2009 Date Made Active in Reports: 10/23/2009

Number of Days to Update: 206

Source: EPA Region 9 Telephone: 415-972-3178 Last EDR Contact: 09/17/2018

Next Scheduled EDR Contact: 12/31/2018
Data Release Frequency: No Update Planned

HMS LOS ANGELES: HMS: Street Number List

Industrial Waste and Underground Storage Tank Sites.

Date of Government Version: 07/02/2018 Date Data Arrived at EDR: 07/13/2018 Date Made Active in Reports: 09/10/2018

Number of Days to Update: 59

Source: Department of Public Works

Telephone: 626-458-3517 Last EDR Contact: 07/05/2018

Next Scheduled EDR Contact: 10/22/2018 Data Release Frequency: Semi-Annually

LF LOS ANGELES: List of Solid Waste Facilities Solid Waste Facilities in Los Angeles County.

> Date of Government Version: 07/16/2018 Date Data Arrived at EDR: 07/18/2018 Date Made Active in Reports: 08/24/2018

Number of Days to Update: 37

Source: La County Department of Public Works

Telephone: 818-458-5185 Last EDR Contact: 07/18/2018

Next Scheduled EDR Contact: 10/29/2018

Data Release Frequency: Varies

LF LOS ANGELES CITY: City of Los Angeles Landfills

Landfills owned and maintained by the City of Los Angeles.

Date of Government Version: 01/01/2018 Date Data Arrived at EDR: 05/01/2018 Date Made Active in Reports: 05/14/2018

Number of Days to Update: 13

Source: Engineering & Construction Division

Telephone: 213-473-7869 Last EDR Contact: 07/11/2018

Next Scheduled EDR Contact: 10/29/2018 Data Release Frequency: Varies

SITE MIT LOS ANGELES: Site Mitigation List

Industrial sites that have had some sort of spill or complaint.

Date of Government Version: 04/01/2018 Date Data Arrived at EDR: 04/17/2018 Date Made Active in Reports: 06/19/2018

Number of Days to Update: 63

Source: Community Health Services Telephone: 323-890-7806 Last EDR Contact: 07/20/2018

Next Scheduled EDR Contact: 10/29/2018 Data Release Frequency: Annually

UST EL SEGUNDO: City of El Segundo Underground Storage Tank Underground storage tank sites located in El Segundo city.

Date of Government Version: 01/21/2017 Date Data Arrived at EDR: 04/19/2017 Date Made Active in Reports: 05/10/2017

Number of Days to Update: 21

Source: City of El Segundo Fire Department

Telephone: 310-524-2236 Last EDR Contact: 07/11/2018

Next Scheduled EDR Contact: 10/29/2018 Data Release Frequency: Semi-Annually

UST LONG BEACH: City of Long Beach Underground Storage Tank
Underground storage tank sites located in the city of Long Beach.

Date of Government Version: 03/09/2017 Date Data Arrived at EDR: 03/10/2017 Date Made Active in Reports: 05/03/2017

Number of Days to Update: 54

Source: City of Long Beach Fire Department

Telephone: 562-570-2563 Last EDR Contact: 07/17/2018

Next Scheduled EDR Contact: 11/05/2018 Data Release Frequency: Annually

UST TORRANCE: City of Torrance Underground Storage Tank
Underground storage tank sites located in the city of Torrance.

Date of Government Version: 01/04/2018 Date Data Arrived at EDR: 01/05/2018 Date Made Active in Reports: 01/18/2018

Number of Days to Update: 13

Source: City of Torrance Fire Department

Telephone: 310-618-2973 Last EDR Contact: 07/23/2018

Next Scheduled EDR Contact: 10/22/2018 Data Release Frequency: Semi-Annually

MADERA COUNTY:

CUPA MADERA: CUPA Facility List

A listing of sites included in the county's Certified Unified Program Agency database. California's Secretary for Environmental Protection established the unified hazardous materials and hazardous waste regulatory program as required by chapter 6.11 of the California Health and Safety Code. The Unified Program consolidates the administration, permits, inspections, and enforcement activities.

Date of Government Version: 08/30/2018 Date Data Arrived at EDR: 09/04/2018 Date Made Active in Reports: 09/19/2018

Number of Days to Update: 15

Source: Madera County Environmental Health

Telephone: 559-675-7823 Last EDR Contact: 08/17/2018

Next Scheduled EDR Contact: 12/03/2018
Data Release Frequency: Varies

MARIN COUNTY:

UST MARIN: Underground Storage Tank Sites Currently permitted USTs in Marin County.

> Date of Government Version: 07/11/2018 Date Data Arrived at EDR: 07/17/2018 Date Made Active in Reports: 09/12/2018

Number of Days to Update: 57

Source: Public Works Department Waste Management

Telephone: 415-473-6647 Last EDR Contact: 10/01/2018

Next Scheduled EDR Contact: 01/14/2019 Data Release Frequency: Semi-Annually

MERCED COUNTY:

CUPA MERCED: CUPA Facility List CUPA facility list.

Date of Government Version: 08/29/2018 Date Data Arrived at EDR: 08/31/2018 Date Made Active in Reports: 09/19/2018

Number of Days to Update: 19

Source: Merced County Environmental Health

Telephone: 209-381-1094 Last EDR Contact: 08/29/2018

Next Scheduled EDR Contact: 12/03/2018 Data Release Frequency: Varies

MONO COUNTY:

CUPA MONO: CUPA Facility List CUPA Facility List

Date of Government Version: 07/18/2018 Date Data Arrived at EDR: 09/04/2018 Date Made Active in Reports: 09/19/2018

Number of Days to Update: 15

Source: Mono County Health Department

Telephone: 760-932-5580 Last EDR Contact: 08/24/2018

Next Scheduled EDR Contact: 12/10/2018 Data Release Frequency: Varies

MONTEREY COUNTY:

CUPA MONTEREY: CUPA Facility Listing

CUPA Program listing from the Environmental Health Division.

Date of Government Version: 07/30/2018 Date Data Arrived at EDR: 08/02/2018 Date Made Active in Reports: 09/05/2018

Number of Days to Update: 34

Source: Monterey County Health Department

Telephone: 831-796-1297 Last EDR Contact: 10/01/2018

Next Scheduled EDR Contact: 01/14/2019 Data Release Frequency: Varies

NAPA COUNTY:

LUST NAPA: Sites With Reported Contamination

A listing of leaking underground storage tank sites located in Napa county.

Date of Government Version: 01/09/2017 Date Data Arrived at EDR: 01/11/2017 Date Made Active in Reports: 03/02/2017

Number of Days to Update: 50

Source: Napa County Department of Environmental Management

Telephone: 707-253-4269 Last EDR Contact: 08/24/2018

Next Scheduled EDR Contact: 12/10/2018
Data Release Frequency: No Update Planned

UST NAPA: Closed and Operating Underground Storage Tank Sites Underground storage tank sites located in Napa county.

Date of Government Version: 05/23/2018 Date Data Arrived at EDR: 05/31/2018 Date Made Active in Reports: 07/11/2018

Number of Days to Update: 41

Source: Napa County Department of Environmental Management

Telephone: 707-253-4269 Last EDR Contact: 08/24/2018

Next Scheduled EDR Contact: 12/10/2018
Data Release Frequency: No Update Planned

NEVADA COUNTY:

CUPA NEVADA: CUPA Facility List CUPA facility list.

Date of Government Version: 07/31/2018 Date Data Arrived at EDR: 08/02/2018 Date Made Active in Reports: 09/05/2018

Number of Days to Update: 34

Source: Community Development Agency

Telephone: 530-265-1467 Last EDR Contact: 07/24/2018

Next Scheduled EDR Contact: 11/12/2018 Data Release Frequency: Varies

ORANGE COUNTY:

IND_SITE ORANGE: List of Industrial Site Cleanups

Petroleum and non-petroleum spills.

Date of Government Version: 07/13/2018 Date Data Arrived at EDR: 08/08/2018 Date Made Active in Reports: 09/10/2018

Number of Days to Update: 33

Source: Health Care Agency Telephone: 714-834-3446 Last EDR Contact: 05/07/2018

Next Scheduled EDR Contact: 11/19/2018 Data Release Frequency: Annually

LUST ORANGE: List of Underground Storage Tank Cleanups Orange County Underground Storage Tank Cleanups (LUST).

Date of Government Version: 07/13/2018 Date Data Arrived at EDR: 08/08/2018 Date Made Active in Reports: 09/10/2018

Number of Days to Update: 33

Source: Health Care Agency Telephone: 714-834-3446 Last EDR Contact: 08/03/2018

Next Scheduled EDR Contact: 11/19/2018 Data Release Frequency: Quarterly

UST ORANGE: List of Underground Storage Tank Facilities Orange County Underground Storage Tank Facilities (UST).

Date of Government Version: 07/13/2018 Date Data Arrived at EDR: 08/06/2018 Date Made Active in Reports: 09/12/2018

Number of Days to Update: 37

Source: Health Care Agency Telephone: 714-834-3446 Last EDR Contact: 08/06/2018

Next Scheduled EDR Contact: 11/19/2018 Data Release Frequency: Quarterly

PLACER COUNTY:

MS PLACER: Master List of Facilities

List includes aboveground tanks, underground tanks and cleanup sites.

Date of Government Version: 05/31/2018 Date Data Arrived at EDR: 06/05/2018 Date Made Active in Reports: 07/18/2018

Number of Days to Update: 43

Source: Placer County Health and Human Services

Telephone: 530-745-2363 Last EDR Contact: 08/29/2018

Next Scheduled EDR Contact: 12/17/2018 Data Release Frequency: Semi-Annually

PLUMAS COUNTY:

CUPA PLUMAS: CUPA Facility List

Plumas County CUPA Program facilities.

Date of Government Version: 07/19/2018 Date Data Arrived at EDR: 07/25/2018 Date Made Active in Reports: 09/05/2018

Number of Days to Update: 42

Source: Plumas County Environmental Health

Telephone: 530-283-6355 Last EDR Contact: 07/17/2018

Next Scheduled EDR Contact: 11/05/2018

Data Release Frequency: Varies

RIVERSIDE COUNTY:

LUST RIVERSIDE: Listing of Underground Tank Cleanup Sites

Riverside County Underground Storage Tank Cleanup Sites (LUST).

Date of Government Version: 07/09/2018 Date Data Arrived at EDR: 07/13/2018 Date Made Active in Reports: 08/24/2018

Number of Days to Update: 42

Source: Department of Environmental Health

Telephone: 951-358-5055 Last EDR Contact: 09/17/2018

Next Scheduled EDR Contact: 12/31/2018 Data Release Frequency: Quarterly

UST RIVERSIDE: Underground Storage Tank Tank List

Underground storage tank sites located in Riverside county.

Date of Government Version: 07/09/2018 Date Data Arrived at EDR: 07/13/2018 Date Made Active in Reports: 09/12/2018

Number of Days to Update: 61

Source: Department of Environmental Health

Telephone: 951-358-5055 Last EDR Contact: 09/17/2018

Next Scheduled EDR Contact: 12/31/2018 Data Release Frequency: Quarterly

SACRAMENTO COUNTY:

CS SACRAMENTO: Toxic Site Clean-Up List

List of sites where unauthorized releases of potentially hazardous materials have occurred.

Date of Government Version: 05/07/2018 Date Data Arrived at EDR: 07/03/2018 Date Made Active in Reports: 08/13/2018

Number of Days to Update: 41

Source: Sacramento County Environmental Management

Telephone: 916-875-8406 Last EDR Contact: 07/03/2018

Next Scheduled EDR Contact: 10/15/2018 Data Release Frequency: Quarterly

ML SACRAMENTO: Master Hazardous Materials Facility List

Any business that has hazardous materials on site - hazardous material storage sites, underground storage tanks, waste generators.

Date of Government Version: 05/14/2018 Date Data Arrived at EDR: 07/03/2018 Date Made Active in Reports: 08/13/2018

Number of Days to Update: 41

Source: Sacramento County Environmental Management

Telephone: 916-875-8406 Last EDR Contact: 07/03/2018

Next Scheduled EDR Contact: 10/15/2018 Data Release Frequency: Quarterly

SAN BENITO COUNTY:

CUPA SAN BENITO: CUPA Facility List

Cupa facility list

Date of Government Version: 08/07/2018 Date Data Arrived at EDR: 08/09/2018 Date Made Active in Reports: 09/05/2018

Number of Days to Update: 27

Source: San Benito County Environmental Health

Telephone: N/A

Last EDR Contact: 08/01/2018

Next Scheduled EDR Contact: 11/19/2018

Data Release Frequency: Varies

SAN BERNARDINO COUNTY:

PERMITS SAN BERNARDINO: Hazardous Material Permits

This listing includes underground storage tanks, medical waste handlers/generators, hazardous materials handlers, hazardous waste generators, and waste oil generators/handlers.

Date of Government Version: 07/27/2018 Date Data Arrived at EDR: 07/31/2018 Date Made Active in Reports: 09/10/2018

Number of Days to Update: 41

Source: San Bernardino County Fire Department Hazardous Materials Division

Telephone: 909-387-3041 Last EDR Contact: 07/24/2018

Next Scheduled EDR Contact: 11/19/2018 Data Release Frequency: Quarterly

SAN DIEGO COUNTY:

HMMD SAN DIEGO: Hazardous Materials Management Division Database

The database includes: HE58 - This report contains the business name, site address, business phone number, establishment 'H' permit number, type of permit, and the business status. HE17 - In addition to providing the same information provided in the HE58 listing, HE17 provides inspection dates, violations received by the establishment, hazardous waste generated, the quantity, method of storage, treatment/disposal of waste and the hauler, and information on underground storage tanks. Unauthorized Release List - Includes a summary of environmental contamination cases in San Diego County (underground tank cases, non-tank cases, groundwater contamination, and soil contamination are included.)

Date of Government Version: 06/04/2018 Date Data Arrived at EDR: 06/06/2018 Date Made Active in Reports: 07/17/2018

Number of Days to Update: 41

Source: Hazardous Materials Management Division

Telephone: 619-338-2268 Last EDR Contact: 09/06/2018

Next Scheduled EDR Contact: 12/17/2018 Data Release Frequency: Quarterly

LF SAN DIEGO: Solid Waste Facilities

San Diego County Solid Waste Facilities.

Date of Government Version: 04/18/2018 Date Data Arrived at EDR: 04/24/2018 Date Made Active in Reports: 06/19/2018

Number of Days to Update: 56

Source: Department of Health Services

Telephone: 619-338-2209 Last EDR Contact: 07/17/2018

Next Scheduled EDR Contact: 11/05/2018 Data Release Frequency: Varies

SAN DIEGO CO LOP: Local Oversight Program Listing

A listing of all LOP release sites that are or were under the County of San Diego's jurisdiction. Included are closed or transferred cases, open cases, and cases that did not have a case type indicated. The cases without a case type are mostly complaints; however, some of them could be LOP cases.

Date of Government Version: 07/17/2018 Date Data Arrived at EDR: 07/24/2018 Date Made Active in Reports: 08/24/2018

Number of Days to Update: 31

Source: Department of Environmental Health

Telephone: 858-505-6874 Last EDR Contact: 07/17/2018

Next Scheduled EDR Contact: 11/05/2018 Data Release Frequency: Varies

SAN DIEGO CO. SAM: Environmental Case Listing

The listing contains all underground tank release cases and projects pertaining to properties contaminated with hazardous substances that are actively under review by the Site Assessment and Mitigation Program.

Date of Government Version: 03/23/2010 Date Data Arrived at EDR: 06/15/2010 Date Made Active in Reports: 07/09/2010

Number of Days to Update: 24

Source: San Diego County Department of Environmental Health

Telephone: 619-338-2371 Last EDR Contact: 08/29/2018

Next Scheduled EDR Contact: 12/17/2018

Data Release Frequency: No Update Planned

SAN FRANCISCO COUNTY:

LUST SAN FRANCISCO: Local Oversite Facilities

A listing of leaking underground storage tank sites located in San Francisco county.

Date of Government Version: 09/19/2008 Date Data Arrived at EDR: 09/19/2008 Date Made Active in Reports: 09/29/2008

Number of Days to Update: 10

Source: Department Of Public Health San Francisco County

Telephone: 415-252-3920 Last EDR Contact: 08/01/2018

Next Scheduled EDR Contact: 11/19/2018
Data Release Frequency: Quarterly

UST SAN FRANCISCO: Underground Storage Tank Information

Underground storage tank sites located in San Francisco county.

Date of Government Version: 06/07/2018 Date Data Arrived at EDR: 06/12/2018 Date Made Active in Reports: 07/10/2018

Number of Days to Update: 28

Source: Department of Public Health

Telephone: 415-252-3920 Last EDR Contact: 08/01/2018

Next Scheduled EDR Contact: 11/19/2018 Data Release Frequency: Quarterly

SAN JOAQUIN COUNTY:

UST SAN JOAQUIN: San Joaquin Co. UST

A listing of underground storage tank locations in San Joaquin county.

Date of Government Version: 06/22/2018 Date Data Arrived at EDR: 06/26/2018 Date Made Active in Reports: 07/11/2018

Number of Days to Update: 15

Source: Environmental Health Department

Telephone: N/A

Last EDR Contact: 09/17/2018

Next Scheduled EDR Contact: 12/31/2018 Data Release Frequency: Semi-Annually

SAN LUIS OBISPO COUNTY:

CUPA SAN LUIS OBISPO: CUPA Facility List

Cupa Facility List.

Date of Government Version: 08/20/2018 Date Data Arrived at EDR: 08/21/2018 Date Made Active in Reports: 09/07/2018

Number of Days to Update: 17

Source: San Luis Obispo County Public Health Department

Telephone: 805-781-5596 Last EDR Contact: 08/17/2018

Next Scheduled EDR Contact: 12/03/2018

Data Release Frequency: Varies

SAN MATEO COUNTY:

BI SAN MATEO: Business Inventory

List includes Hazardous Materials Business Plan, hazardous waste generators, and underground storage tanks.

Date of Government Version: 06/12/2018 Date Data Arrived at EDR: 06/15/2018 Date Made Active in Reports: 08/06/2018

Number of Days to Update: 52

Source: San Mateo County Environmental Health Services Division

Telephone: 650-363-1921 Last EDR Contact: 09/10/2018

Next Scheduled EDR Contact: 12/24/2018 Data Release Frequency: Annually

LUST SAN MATEO: Fuel Leak List

A listing of leaking underground storage tank sites located in San Mateo county.

Date of Government Version: 06/12/2018 Date Data Arrived at EDR: 06/15/2018 Date Made Active in Reports: 08/13/2018

Number of Days to Update: 59

Source: San Mateo County Environmental Health Services Division

Telephone: 650-363-1921 Last EDR Contact: 09/10/2018

Next Scheduled EDR Contact: 12/24/2018 Data Release Frequency: Semi-Annually

SANTA BARBARA COUNTY:

CUPA SANTA BARBARA: CUPA Facility Listing

CUPA Program Listing from the Environmental Health Services division.

Date of Government Version: 09/08/2011 Date Data Arrived at EDR: 09/09/2011 Date Made Active in Reports: 10/07/2011

Number of Days to Update: 28

Source: Santa Barbara County Public Health Department

Telephone: 805-686-8167 Last EDR Contact: 08/17/2018

Next Scheduled EDR Contact: 12/03/2018 Data Release Frequency: Varies

SANTA CLARA COUNTY:

CUPA SANTA CLARA: Cupa Facility List

Cupa facility list

Date of Government Version: 08/17/2018 Date Data Arrived at EDR: 08/22/2018 Date Made Active in Reports: 09/07/2018

Number of Days to Update: 16

Source: Department of Environmental Health

Telephone: 408-918-1973 Last EDR Contact: 08/17/2018

Next Scheduled EDR Contact: 12/03/2018 Data Release Frequency: Varies

HIST LUST SANTA CLARA: HIST LUST - Fuel Leak Site Activity Report

A listing of open and closed leaking underground storage tanks. This listing is no longer updated by the county.

Leaking underground storage tanks are now handled by the Department of Environmental Health.

Date of Government Version: 03/29/2005 Date Data Arrived at EDR: 03/30/2005 Date Made Active in Reports: 04/21/2005

Number of Days to Update: 22

Source: Santa Clara Valley Water District

Telephone: 408-265-2600 Last EDR Contact: 03/23/2009

Next Scheduled EDR Contact: 06/22/2009 Data Release Frequency: No Update Planned

LUST SANTA CLARA: LOP Listing

A listing of leaking underground storage tanks located in Santa Clara county.

Date of Government Version: 03/03/2014 Date Data Arrived at EDR: 03/05/2014 Date Made Active in Reports: 03/18/2014

Number of Days to Update: 13

Source: Department of Environmental Health

Telephone: 408-918-3417 Last EDR Contact: 08/24/2018

Next Scheduled EDR Contact: 12/10/2018 Data Release Frequency: Annually

SAN JOSE HAZMAT: Hazardous Material Facilities

Hazardous material facilities, including underground storage tank sites.

Date of Government Version: 08/01/2018 Date Data Arrived at EDR: 08/06/2018 Date Made Active in Reports: 09/11/2018

Number of Days to Update: 36

Source: City of San Jose Fire Department

Telephone: 408-535-7694 Last EDR Contact: 08/01/2018

Next Scheduled EDR Contact: 11/19/2018 Data Release Frequency: Annually

SANTA CRUZ COUNTY:

CUPA SANTA CRUZ: CUPA Facility List

CUPA facility listing.

Date of Government Version: 01/21/2017 Date Data Arrived at EDR: 02/22/2017 Date Made Active in Reports: 05/23/2017

Number of Days to Update: 90

Source: Santa Cruz County Environmental Health

Telephone: 831-464-2761 Last EDR Contact: 08/17/2018

Next Scheduled EDR Contact: 12/03/2018 Data Release Frequency: Varies

SHASTA COUNTY:

CUPA SHASTA: CUPA Facility List

Cupa Facility List.

Date of Government Version: 06/15/2017 Date Data Arrived at EDR: 06/19/2017 Date Made Active in Reports: 08/09/2017

Number of Days to Update: 51

Source: Shasta County Department of Resource Management

Telephone: 530-225-5789 Last EDR Contact: 08/17/2018

Next Scheduled EDR Contact: 12/03/2018 Data Release Frequency: Varies

SOLANO COUNTY:

LUST SOLANO: Leaking Underground Storage Tanks

A listing of leaking underground storage tank sites located in Solano county.

Date of Government Version: 06/04/2018 Date Data Arrived at EDR: 06/08/2018 Date Made Active in Reports: 07/18/2018

Number of Days to Update: 40

Source: Solano County Department of Environmental Management

Telephone: 707-784-6770 Last EDR Contact: 08/29/2018

Next Scheduled EDR Contact: 12/17/2018 Data Release Frequency: Quarterly

UST SOLANO: Underground Storage Tanks

Underground storage tank sites located in Solano county.

Date of Government Version: 06/04/2018 Date Data Arrived at EDR: 06/12/2018 Date Made Active in Reports: 07/12/2018

Number of Days to Update: 30

Source: Solano County Department of Environmental Management

Telephone: 707-784-6770 Last EDR Contact: 08/29/2018

Next Scheduled EDR Contact: 12/17/2018 Data Release Frequency: Quarterly

SONOMA COUNTY:

CUPA SONOMA: Cupa Facility List

Cupa Facility list

Date of Government Version: 06/19/2018 Date Data Arrived at EDR: 06/26/2018 Date Made Active in Reports: 07/17/2018

Number of Days to Update: 21

Source: County of Sonoma Fire & Emergency Services Department

Telephone: 707-565-1174 Last EDR Contact: 09/24/2018

Next Scheduled EDR Contact: 01/07/2019 Data Release Frequency: Varies

LUST SONOMA: Leaking Underground Storage Tank Sites

A listing of leaking underground storage tank sites located in Sonoma county.

Date of Government Version: 07/03/2018 Date Data Arrived at EDR: 07/10/2018 Date Made Active in Reports: 08/24/2018

Number of Days to Update: 45

Source: Department of Health Services

Telephone: 707-565-6565 Last EDR Contact: 09/24/2018

Next Scheduled EDR Contact: 01/07/2019 Data Release Frequency: Quarterly

STANISLAUS COUNTY:

CUPA STANISLAUS: CUPA Facility List

Cupa facility list

Date of Government Version: 08/14/2018 Date Data Arrived at EDR: 08/16/2018 Date Made Active in Reports: 08/24/2018

Number of Days to Update: 8

Source: Stanislaus County Department of Ennvironmental Protection

Telephone: 209-525-6751 Last EDR Contact: 07/16/2018

Next Scheduled EDR Contact: 10/29/2018 Data Release Frequency: Varies

SUTTER COUNTY:

UST SUTTER: Underground Storage Tanks

Underground storage tank sites located in Sutter county.

Date of Government Version: 06/04/2018 Date Data Arrived at EDR: 06/08/2018 Date Made Active in Reports: 07/11/2018

Number of Days to Update: 33

Source: Sutter County Department of Agriculture

Telephone: 530-822-7500 Last EDR Contact: 09/17/2018

Next Scheduled EDR Contact: 12/17/2018 Data Release Frequency: Semi-Annually

TEHAMA COUNTY:

CUPA TEHAMA: CUPA Facility List

Cupa facilities

Date of Government Version: 07/17/2018 Date Data Arrived at EDR: 08/02/2018 Date Made Active in Reports: 09/07/2018

Number of Days to Update: 36

Source: Tehama County Department of Environmental Health

Telephone: 530-527-8020 Last EDR Contact: 08/01/2018

Next Scheduled EDR Contact: 11/19/2018 Data Release Frequency: Varies

TRINITY COUNTY:

CUPA TRINITY: CUPA Facility List

Cupa facility list

Date of Government Version: 07/17/2018 Date Data Arrived at EDR: 07/24/2018 Date Made Active in Reports: 09/07/2018

Number of Days to Update: 45

Source: Department of Toxic Substances Control

Telephone: 760-352-0381 Last EDR Contact: 07/17/2018

Next Scheduled EDR Contact: 11/05/2018

Data Release Frequency: Varies

TULARE COUNTY:

CUPA TULARE: CUPA Facility List Cupa program facilities

Date of Government Version: 09/13/2018 Date Data Arrived at EDR: 09/14/2018 Date Made Active in Reports: 09/19/2018

Number of Days to Update: 5

Source: Tulare County Environmental Health Services Division

Telephone: 559-624-7400

Last EDR Contact: 09/13/2018

Next Scheduled EDR Contact: 11/19/2018

Data Release Frequency: Varies

TUOLUMNE COUNTY:

CUPA TUOLUMNE: CUPA Facility List

Cupa facility list

Date of Government Version: 04/23/2018 Date Data Arrived at EDR: 04/25/2018 Date Made Active in Reports: 06/25/2018

Number of Days to Update: 61

Source: Divison of Environmental Health

Telephone: 209-533-5633 Last EDR Contact: 07/17/2018

Next Scheduled EDR Contact: 11/05/2018

Data Release Frequency: Varies

VENTURA COUNTY:

BWT VENTURA: Business Plan, Hazardous Waste Producers, and Operating Underground Tanks

The BWT list indicates by site address whether the Environmental Health Division has Business Plan (B), Waste

Producer (W), and/or Underground Tank (T) information.

Date of Government Version: 07/02/2018 Date Data Arrived at EDR: 07/26/2018 Date Made Active in Reports: 09/05/2018

Number of Days to Update: 41

Source: Ventura County Environmental Health Division

Telephone: 805-654-2813 Last EDR Contact: 07/23/2018

Next Scheduled EDR Contact: 11/05/2018 Data Release Frequency: Quarterly

LF VENTURA: Inventory of Illegal Abandoned and Inactive Sites

Ventura County Inventory of Closed, Illegal Abandoned, and Inactive Sites.

Date of Government Version: 12/01/2011
Date Data Arrived at EDR: 12/01/2011
Date Made Active in Reports: 01/19/2012

Number of Days to Update: 49

Source: Environmental Health Division

Telephone: 805-654-2813 Last EDR Contact: 10/01/2018

Next Scheduled EDR Contact: 01/14/2019 Data Release Frequency: Annually

LUST VENTURA: Listing of Underground Tank Cleanup Sites

Ventura County Underground Storage Tank Cleanup Sites (LUST).

Date of Government Version: 05/29/2008 Date Data Arrived at EDR: 06/24/2008 Date Made Active in Reports: 07/31/2008

Number of Days to Update: 37

Source: Environmental Health Division

Telephone: 805-654-2813 Last EDR Contact: 08/07/2018

Next Scheduled EDR Contact: 11/26/2018 Data Release Frequency: Quarterly

MED WASTE VENTURA: Medical Waste Program List

To protect public health and safety and the environment from potential exposure to disease causing agents, the Environmental Health Division Medical Waste Program regulates the generation, handling, storage, treatment and disposal of medical waste throughout the County.

Date of Government Version: 07/02/2018 Date Data Arrived at EDR: 07/26/2018 Date Made Active in Reports: 08/24/2018

Number of Days to Update: 29

Source: Ventura County Resource Management Agency

Telephone: 805-654-2813 Last EDR Contact: 07/23/2018

Next Scheduled EDR Contact: 11/05/2018 Data Release Frequency: Quarterly

UST VENTURA: Underground Tank Closed Sites List

Ventura County Operating Underground Storage Tank Sites (UST)/Underground Tank Closed Sites List.

Date of Government Version: 04/26/2018 Date Data Arrived at EDR: 06/13/2018 Date Made Active in Reports: 07/11/2018

Number of Days to Update: 28

Source: Environmental Health Division

Telephone: 805-654-2813 Last EDR Contact: 09/12/2018

Next Scheduled EDR Contact: 12/24/2018 Data Release Frequency: Quarterly

YOLO COUNTY:

UST YOLO: Underground Storage Tank Comprehensive Facility Report Underground storage tank sites located in Yolo county.

Date of Government Version: 06/20/2018 Date Data Arrived at EDR: 07/03/2018 Date Made Active in Reports: 07/12/2018

Number of Days to Update: 9

Source: Yolo County Department of Health

Telephone: 530-666-8646 Last EDR Contact: 10/01/2018

Next Scheduled EDR Contact: 01/14/2019 Data Release Frequency: Annually

YUBA COUNTY:

CUPA YUBA: CUPA Facility List

CUPA facility listing for Yuba County.

Date of Government Version: 05/10/2018 Date Data Arrived at EDR: 05/15/2018 Date Made Active in Reports: 06/15/2018

Number of Days to Update: 31

Source: Yuba County Environmental Health Department

Telephone: 530-749-7523 Last EDR Contact: 08/07/2018

Next Scheduled EDR Contact: 11/12/2018

Data Release Frequency: Varies

OTHER DATABASE(S)

Depending on the geographic area covered by this report, the data provided in these specialty databases may or may not be complete. For example, the existence of wetlands information data in a specific report does not mean that all wetlands in the area covered by the report are included. Moreover, the absence of any reported wetlands information does not necessarily mean that wetlands do not exist in the area covered by the report.

CT MANIFEST: Hazardous Waste Manifest Data

Facility and manifest data. Manifest is a document that lists and tracks hazardous waste from the generator through transporters to a tsd facility.

Date of Government Version: 08/10/2018 Date Data Arrived at EDR: 08/10/2018 Date Made Active in Reports: 09/10/2018

Number of Days to Update: 31

Source: Department of Energy & Environmental Protection

Telephone: 860-424-3375 Last EDR Contact: 08/09/2018

Next Scheduled EDR Contact: 11/26/2018

Data Release Frequency: No Update Planned

NJ MANIFEST: Manifest Information

Hazardous waste manifest information.

Date of Government Version: 12/31/2017 Date Data Arrived at EDR: 07/13/2018 Date Made Active in Reports: 08/01/2018

Number of Days to Update: 19

Source: Department of Environmental Protection

Telephone: N/A

Last EDR Contact: 07/13/2018

Next Scheduled EDR Contact: 10/22/2018 Data Release Frequency: Annually

NY MANIFEST: Facility and Manifest Data

Manifest is a document that lists and tracks hazardous waste from the generator through transporters to a TSD

facility.

Date of Government Version: 07/01/2018 Date Data Arrived at EDR: 08/01/2018 Date Made Active in Reports: 08/31/2018

Number of Days to Update: 30

Source: Department of Environmental Conservation

Telephone: 518-402-8651 Last EDR Contact: 08/01/2018

Next Scheduled EDR Contact: 11/12/2018 Data Release Frequency: Quarterly

PA MANIFEST: Manifest Information

Hazardous waste manifest information.

Date of Government Version: 12/31/2016 Date Data Arrived at EDR: 07/25/2017 Date Made Active in Reports: 09/25/2017

Number of Days to Update: 62

Source: Department of Environmental Protection

Telephone: 717-783-8990 Last EDR Contact: 07/12/2018

Next Scheduled EDR Contact: 10/29/2018 Data Release Frequency: Annually

RI MANIFEST: Manifest information

Hazardous waste manifest information

Date of Government Version: 12/31/2017 Date Data Arrived at EDR: 02/23/2018 Date Made Active in Reports: 04/09/2018

Number of Days to Update: 45

Source: Department of Environmental Management

Telephone: 401-222-2797 Last EDR Contact: 08/21/2018

Next Scheduled EDR Contact: 12/03/2018 Data Release Frequency: Annually

WI MANIFEST: Manifest Information

Hazardous waste manifest information.

Date of Government Version: 12/31/2017 Date Data Arrived at EDR: 06/15/2018 Date Made Active in Reports: 07/09/2018

Number of Days to Update: 24

Source: Department of Natural Resources

Telephone: N/A

Last EDR Contact: 09/06/2018

Next Scheduled EDR Contact: 12/24/2018 Data Release Frequency: Annually

Oil/Gas Pipelines

Source: PennWell Corporation

Petroleum Bundle (Crude Oil, Refined Products, Petrochemicals, Gas Liquids (LPG/NGL), and Specialty Gases (Miscellaneous)) N = Natural Gas Bundle (Natural Gas, Gas Liquids (LPG/NGL), and Specialty Gases (Miscellaneous)). This map includes information copyrighted by PennWell Corporation. This information is provided on a best effort basis and PennWell Corporation does not guarantee its accuracy nor warrant its fitness for any particular purpose. Such information has been reprinted with the permission of PennWell.

Electric Power Transmission Line Data

Source: PennWell Corporation

This map includes information copyrighted by PennWell Corporation. This information is provided on a best effort basis and PennWell Corporation does not guarantee its accuracy nor warrant its fitness for any particular purpose. Such information has been reprinted with the permission of PennWell.

Sensitive Receptors: There are individuals deemed sensitive receptors due to their fragile immune systems and special sensitivity to environmental discharges. These sensitive receptors typically include the elderly, the sick, and children. While the location of all sensitive receptors cannot be determined, EDR indicates those buildings and facilities - schools, daycares, hospitals, medical centers, and nursing homes - where individuals who are sensitive receptors are likely to be located.

AHA Hospitals:

Source: American Hospital Association, Inc.

Telephone: 312-280-5991

The database includes a listing of hospitals based on the American Hospital Association's annual survey of hospitals.

Medical Centers: Provider of Services Listing

Source: Centers for Medicare & Medicaid Services

Telephone: 410-786-3000

A listing of hospitals with Medicare provider number, produced by Centers of Medicare & Medicaid Services,

a federal agency within the U.S. Department of Health and Human Services.

Nursing Homes

Source: National Institutes of Health

Telephone: 301-594-6248

Information on Medicare and Medicaid certified nursing homes in the United States.

Public Schools

Source: National Center for Education Statistics

Telephone: 202-502-7300

The National Center for Education Statistics' primary database on elementary

and secondary public education in the United States. It is a comprehensive, annual, national statistical database of all public elementary and secondary schools and school districts, which contains data that are comparable across all states.

Private Schools

Source: National Center for Education Statistics

Telephone: 202-502-7300

The National Center for Education Statistics' primary database on private school locations in the United States.

Daycare Centers: Licensed Facilities Source: Department of Social Services

Telephone: 916-657-4041

Flood Zone Data: This data was obtained from the Federal Emergency Management Agency (FEMA). It depicts 100-year and 500-year flood zones as defined by FEMA. It includes the National Flood Hazard Layer (NFHL) which incorporates Flood Insurance Rate Map (FIRM) data and Q3 data from FEMA in areas not covered by NFHL.

Source: FEMA

Telephone: 877-336-2627

Date of Government Version: 2003, 2015

NWI: National Wetlands Inventory. This data, available in select counties across the country, was obtained by EDR in 2002, 2005 and 2010 from the U.S. Fish and Wildlife Service.

State Wetlands Data: Wetland Inventory

Source: Department of Fish and Wildlife

Telephone: 916-445-0411

Current USGS 7.5 Minute Topographic Map Source: U.S. Geological Survey

STREET AND ADDRESS INFORMATION

© 2015 TomTom North America, Inc. All rights reserved. This material is proprietary and the subject of copyright protection and other intellectual property rights owned by or licensed to Tele Atlas North America, Inc. The use of this material is subject to the terms of a license agreement. You will be held liable for any unauthorized copying or disclosure of this material.

GEOCHECK®-PHYSICAL SETTING SOURCE ADDENDUM

TARGET PROPERTY ADDRESS

2222 S. ESCONDIDO BLVD 2222 S. ESCONDIDO BLVD ESCONDIDO, CA 92025

TARGET PROPERTY COORDINATES

Latitude (North): 33.095495 - 33° 5' 43.78" Longitude (West): 117.070697 - 117° 4' 14.51"

Universal Tranverse Mercator: Zone 11 UTM X (Meters): 493402.8 UTM Y (Meters): 3661684.2

Elevation: 614 ft. above sea level

USGS TOPOGRAPHIC MAP

Target Property Map: 5641298 ESCONDIDO, CA

Version Date: 2012

EDR's GeoCheck Physical Setting Source Addendum is provided to assist the environmental professional in forming an opinion about the impact of potential contaminant migration.

Assessment of the impact of contaminant migration generally has two principle investigative components:

- 1. Groundwater flow direction, and
- 2. Groundwater flow velocity.

Groundwater flow direction may be impacted by surface topography, hydrology, hydrogeology, characteristics of the soil, and nearby wells. Groundwater flow velocity is generally impacted by the nature of the geologic strata.

GROUNDWATER FLOW DIRECTION INFORMATION

Groundwater flow direction for a particular site is best determined by a qualified environmental professional using site-specific well data. If such data is not reasonably ascertainable, it may be necessary to rely on other sources of information, such as surface topographic information, hydrologic information, hydrogeologic data collected on nearby properties, and regional groundwater flow information (from deep aquifers).

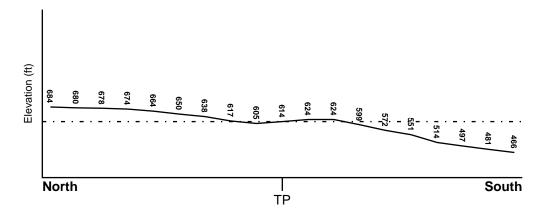
TOPOGRAPHIC INFORMATION

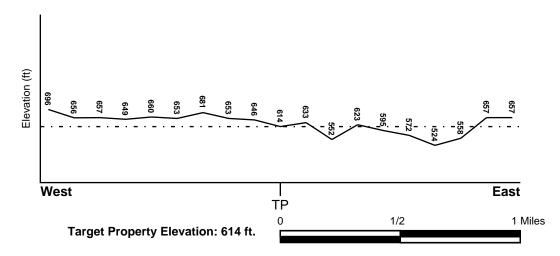
Surface topography may be indicative of the direction of surficial groundwater flow. This information can be used to assist the environmental professional in forming an opinion about the impact of nearby contaminated properties or, should contamination exist on the target property, what downgradient sites might be impacted.

TARGET PROPERTY TOPOGRAPHY

General Topographic Gradient: General East

SURROUNDING TOPOGRAPHY: ELEVATION PROFILES





Source: Topography has been determined from the USGS 7.5' Digital Elevation Model and should be evaluated on a relative (not an absolute) basis. Relative elevation information between sites of close proximity should be field verified.

HYDROLOGIC INFORMATION

Surface water can act as a hydrologic barrier to groundwater flow. Such hydrologic information can be used to assist the environmental professional in forming an opinion about the impact of nearby contaminated properties or, should contamination exist on the target property, what downgradient sites might be impacted.

Refer to the Physical Setting Source Map following this summary for hydrologic information (major waterways and bodies of water).

FEMA FLOOD ZONE

Flood Plain Panel at Target Property FEMA Source Type

06073C1077G FEMA FIRM Flood data

Additional Panels in search area: FEMA Source Type

06073C1081G FEMA FIRM Flood data 06073C1079G FEMA FIRM Flood data 06073C1083G FEMA FIRM Flood data

NATIONAL WETLAND INVENTORY

NWI Electronic
NWI Quad at Target Property
Data Coverage

ESCONDIDO YES - refer to the Overview Map and Detail Map

HYDROGEOLOGIC INFORMATION

Hydrogeologic information obtained by installation of wells on a specific site can often be an indicator of groundwater flow direction in the immediate area. Such hydrogeologic information can be used to assist the environmental professional in forming an opinion about the impact of nearby contaminated properties or, should contamination exist on the target property, what downgradient sites might be impacted.

Site-Specific Hydrogeological Data*:

Search Radius: 1.25 miles Status: Not found

AQUIFLOW®

Search Radius: 1.000 Mile.

EDR has developed the AQUIFLOW Information System to provide data on the general direction of groundwater flow at specific points. EDR has reviewed reports submitted by environmental professionals to regulatory authorities at select sites and has extracted the date of the report, groundwater flow direction as determined hydrogeologically, and the depth to water table.

 MAP ID
 FROM TP
 GROUNDWATER FLOW

 1
 0 - 1/8 Mile SSW
 Varies

For additional site information, refer to Physical Setting Source Map Findings.

GROUNDWATER FLOW VELOCITY INFORMATION

Groundwater flow velocity information for a particular site is best determined by a qualified environmental professional using site specific geologic and soil strata data. If such data are not reasonably ascertainable, it may be necessary to rely on other sources of information, including geologic age identification, rock stratigraphic unit and soil characteristics data collected on nearby properties and regional soil information. In general, contaminant plumes move more quickly through sandy-gravelly types of soils than silty-clayey types of soils.

GEOLOGIC INFORMATION IN GENERAL AREA OF TARGET PROPERTY

Geologic information can be used by the environmental professional in forming an opinion about the relative speed at which contaminant migration may be occurring.

ROCK STRATIGRAPHIC UNIT

GEOLOGIC AGE IDENTIFICATION

Era: Mesozoic Category: Plutonic and Intrusive Rocks

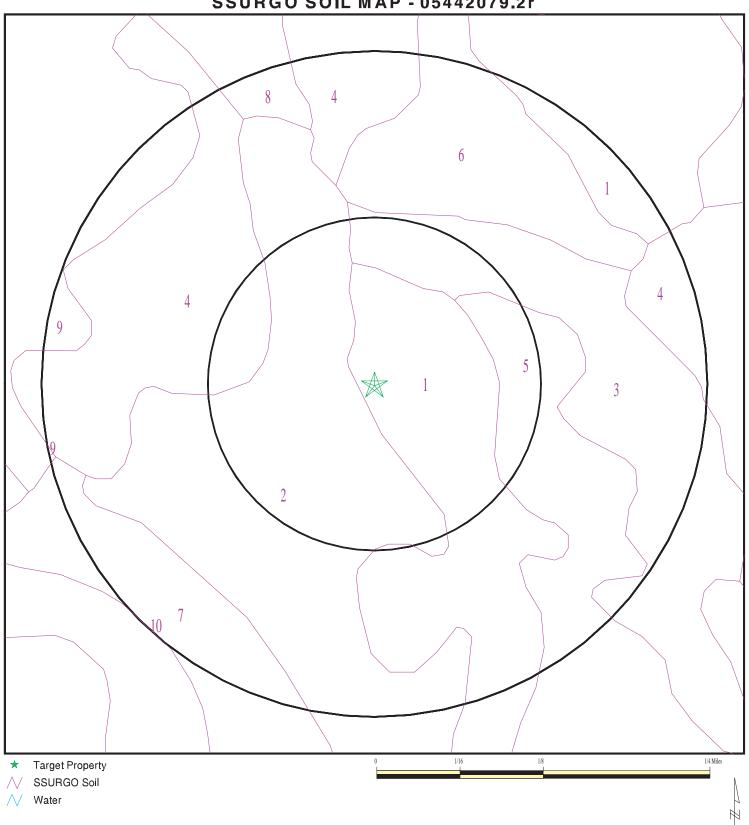
System: Cretaceous

Series: Cretaceous granitic rocks

Code: Kg (decoded above as Era, System & Series)

Geologic Age and Rock Stratigraphic Unit Source: P.G. Schruben, R.E. Arndt and W.J. Bawiec, Geology of the Conterminous U.S. at 1:2,500,000 Scale - a digital representation of the 1974 P.B. King and H.M. Beikman Map, USGS Digital Data Series DDS - 11 (1994).

SSURGO SOIL MAP - 05442079.2r



SITE NAME: 2222 S. Escondido Blvd ADDRESS: 2222 S. Escondido Blvd

Escondido CA 92025 33.095495 / 117.070697 LAT/LONG:

CLIENT: Hillmann Environmental Co.
CONTACT: Kristine Savona
INQUIRY#: 05442079.2r
DATE: October 02, 2018 8:31 pm

DOMINANT SOIL COMPOSITION IN GENERAL AREA OF TARGET PROPERTY

The U.S. Department of Agriculture's (USDA) Soil Conservation Service (SCS) leads the National Cooperative Soil Survey (NCSS) and is responsible for collecting, storing, maintaining and distributing soil survey information for privately owned lands in the United States. A soil map in a soil survey is a representation of soil patterns in a landscape. The following information is based on Soil Conservation Service SSURGO data.

Soil Map ID: 1

Soil Component Name: FALLBROOK

Soil Surface Texture: sandy loam

Hydrologic Group: Class B - Moderate infiltration rates. Deep and moderately deep,

moderately well and well drained soils with moderately coarse

textures.

Soil Drainage Class: Well drained

Hydric Status: Not hydric

Corrosion Potential - Uncoated Steel: Moderate

Depth to Bedrock Min: > 0 inches

Depth to Watertable Min: > 0 inches

	Soil Layer Information										
	Вои	ındary		Classi	fication	Saturated hydraulic					
Layer	Upper	Lower	Soil Texture Class	AASHTO Group	Unified Soil	conductivity micro m/sec					
1	0 inches	5 inches	sandy loam	Silt-Clay Materials (more than 35 pct. passing No. 200), Silty Soils.	Not reported	Max: Min:	Max: Min:				
2	5 inches	11 inches	loam	Silt-Clay Materials (more than 35 pct. passing No. 200), Silty Soils.	Not reported	Max: Min:	Max: Min:				
3	11 inches	27 inches	sandy clay loam	Silt-Clay Materials (more than 35 pct. passing No. 200), Silty Soils.	Not reported	Max: Min:	Max: Min:				

			Soil Layer	Information			
	Bou	ındary	Soil Texture Class	Classi	fication	Saturated hydraulic	
Layer	Upper	Lower		AASHTO Group	Unified Soil	conductivity micro m/sec	
4	27 inches	46 inches	loam	Silt-Clay Materials (more than 35 pct. passing No. 200), Silty Soils.	Not reported	Max: Min:	Max: Min:
5	46 inches	51 inches	weathered bedrock	Silt-Clay Materials (more than 35 pct. passing No. 200), Silty Soils.	Not reported	Max: Min:	Max: Min:

Soil Map ID: 2

Soil Component Name: RAMONA

Soil Surface Texture: sandy loam

Hydrologic Group: Class B - Moderate infiltration rates. Deep and moderately deep,

moderately well and well drained soils with moderately coarse

textures.

> 0 inches

Soil Drainage Class: Well drained

Hydric Status: Not hydric

Depth to Watertable Min:

Corrosion Potential - Uncoated Steel: Moderate

Depth to Bedrock Min: > 0 inches

Soil Layer Information Saturated **Boundary** Classification hydraulic conductivity Soil Reaction (pH) **AASHTO Group Unified Soil** Layer Upper Lower Soil Texture Class micro m/sec 1 0 inches 16 inches Silt-Clay COARSE-GRAINED Max: 4 Max: 7.3 sandy loam Materials (more SOILS, Sands, Min: 1.4 Min: 6.6 than 35 pct. Sands with fines, passing No. Clayey sand.

200), Silty Soils.

			Soil Layer	Information			
	Bou	ındary		Classi	fication	Saturated hydraulic	Oon Reaction
Layer	Upper	Lower	Soil Texture Class	AASHTO Group	Unified Soil	conductivity micro m/sec	
2	16 inches	59 inches	sandy clay loam	Silt-Clay Materials (more than 35 pct. passing No. 200), Silty Soils.	COARSE-GRAINED SOILS, Sands, Sands with fines, Clayey sand.	Max: 4 Min: 1.4	Max: 7.3 Min: 6.6
3	59 inches	74 inches	sandy clay loam	Silt-Clay Materials (more than 35 pct. passing No. 200), Silty Soils.	COARSE-GRAINED SOILS, Sands, Sands with fines, Clayey sand.	Max: 4 Min: 1.4	Max: 7.3 Min: 6.6

Soil Map ID: 3

Soil Component Name: CIENEBA

Soil Surface Texture: coarse sandy loam

Hydrologic Group: Class C - Slow infiltration rates. Soils with layers impeding downward

movement of water, or soils with moderately fine or fine textures.

Soil Drainage Class: Somewhat excessively drained

Hydric Status: Not hydric

Corrosion Potential - Uncoated Steel: Moderate

Depth to Bedrock Min: > 0 inches

Depth to Watertable Min: > 0 inches

	Soil Layer Information											
	Boundary			Classi	fication	Saturated hydraulic						
Layer	Upper	Lower	Soil Texture Class	AASHTO Group	Unified Soil		Soil Reaction (pH)					
1	0 inches	9 inches	coarse sandy loam	Granular materials (35 pct. or less passing No. 200), Silty, or Clayey Gravel and Sand.	Not reported	Max: Min:	Max: Min:					

			Soil Layer	Information			
	Bou	ndary		Classif	ication	Saturated hydraulic	
Layer	Upper	Lower	Soil Texture Class	AASHTO Group	Unified Soil	conductivity micro m/sec	Soil Reaction (pH)
2	9 inches	14 inches	weathered bedrock	Granular materials (35 pct. or less passing No. 200), Silty, or Clayey Gravel and Sand.	Not reported	Max: Min:	Max: Min:

Soil Map ID: 4

Soil Component Name: **FALLBROOK**

Soil Surface Texture: sandy loam

Class B - Moderate infiltration rates. Deep and moderately deep, moderately well and well drained soils with moderately coarse Hydrologic Group:

textures.

Soil Drainage Class: Well drained

Hydric Status: Not hydric

Corrosion Potential - Uncoated Steel: Moderate

Depth to Bedrock Min: > 0 inches Depth to Watertable Min: > 0 inches

			Soil Layer	Information			
	Воц	ındary		Classi	fication	Saturated hydraulic	Soil Reaction (pH)
Layer	Upper	Lower	Soil Texture Class	AASHTO Group	Unified Soil	conductivity micro m/sec	
1	0 inches	5 inches	sandy loam	Silt-Clay Materials (more than 35 pct. passing No. 200), Silty Soils.	Not reported	Max: Min:	Max: Min:
2	5 inches	11 inches	loam	Silt-Clay Materials (more than 35 pct. passing No. 200), Silty Soils.	Not reported	Max: Min:	Max: Min:

			Soil Laye	r Information			
	Bou	ındary		Classi	fication	Saturated hydraulic conductivity micro m/sec	
Layer	Upper	Lower	Soil Texture Class	AASHTO Group	Unified Soil		
3	11 inches	27 inches	sandy clay loam	Silt-Clay Materials (more than 35 pct. passing No. 200), Silty Soils.	Not reported	Max: Min:	Max: Min:
4	27 inches	46 inches	loam	Silt-Clay Materials (more than 35 pct. passing No. 200), Silty Soils.	Not reported	Max: Min:	Max: Min:
5	46 inches	51 inches	weathered bedrock	Silt-Clay Materials (more than 35 pct. passing No. 200), Silty Soils.	Not reported	Max: Min:	Max: Min:

Soil Map ID: 5

Soil Component Name: FALLBROOK

Soil Surface Texture: sandy loam

Hydrologic Group: Class C - Slow infiltration rates. Soils with layers impeding downward

movement of water, or soils with moderately fine or fine textures.

Soil Drainage Class: Well drained

Hydric Status: Not hydric

Corrosion Potential - Uncoated Steel: Moderate

Depth to Bedrock Min: > 0 inches

Depth to Watertable Min: > 0 inches

			Soil Layer	Information			
Layer	Boundary			Classification		Saturated hydraulic	
	Upper	Lower	Soil Texture Class	AASHTO Group	Unified Soil	conductivity micro m/sec	Soil Reaction (pH)
1	0 inches	1 inches	sandy loam	Silt-Clay Materials (more than 35 pct. passing No. 200), Silty Soils.	Not reported	Max: Min:	Max: Min:
2	1 inches	24 inches	sandy clay loam	Silt-Clay Materials (more than 35 pct. passing No. 200), Silty Soils.	Not reported	Max: Min:	Max: Min:
3	24 inches	27 inches	sandy loam	Silt-Clay Materials (more than 35 pct. passing No. 200), Silty Soils.	Not reported	Max: Min:	Max: Min:
4	27 inches	31 inches	weathered bedrock	Silt-Clay Materials (more than 35 pct. passing No. 200), Silty Soils.	Not reported	Max: Min:	Max: Min:

Soil Map ID: 6

Soil Component Name: CIENEBA

Soil Surface Texture: coarse sandy loam

Hydrologic Group: Class C - Slow infiltration rates. Soils with layers impeding downward

movement of water, or soils with moderately fine or fine textures.

Soil Drainage Class: Somewhat excessively drained

Hydric Status: Not hydric

Corrosion Potential - Uncoated Steel: Moderate

Depth to Bedrock Min: > 0 inches

Depth to Watertable Min: > 0 inches

Soil Layer Information										
	Воц	ındary		Classi	fication	Saturated hydraulic				
Layer	Upper	Lower	Soil Texture Class	AASHTO Group	Unified Soil	conductivity micro m/sec				
1	0 inches	9 inches	coarse sandy loam	Granular materials (35 pct. or less passing No. 200), Silty, or Clayey Gravel and Sand.	Not reported	Max: Min:	Max: Min:			
2	9 inches	14 inches	weathered bedrock	Granular materials (35 pct. or less passing No. 200), Silty, or Clayey Gravel and Sand.	Not reported	Max: Min:	Max: Min:			

Soil Map ID: 7

Soil Component Name: BONSALL

Soil Surface Texture: sandy loam

Hydrologic Group: Class D - Very slow infiltration rates. Soils are clayey, have a high

water table, or are shallow to an impervious layer.

Soil Drainage Class: Moderately well drained

Hydric Status: Not hydric

Corrosion Potential - Uncoated Steel: High

Depth to Bedrock Min: > 0 inches

Depth to Watertable Min: > 0 inches

	Soil Layer Information										
	Boundary		Soil Texture Class	Classi	fication	Saturated hydraulic conductivity micro m/sec					
Layer	r Upper Lower			AASHTO Group	Unified Soil						
1	0 inches	9 inches	sandy loam	Granular materials (35 pct. or less passing No. 200), Silty, or Clayey Gravel and Sand.	COARSE-GRAINED SOILS, Sands, Sands with fines, Silty Sand.	Max: 4 Min: 1.4	Max: 7.8 Min: 7.4				

			Soil Layer	Information			
	Boundary			Classif	fication	Saturated hydraulic	
Layer	Upper	Lower	Soil Texture Class A	AASHTO Group	Unified Soil	conductivity micro m/sec	Soil Reaction (pH)
2	9 inches	27 inches	clay loam	Granular materials (35 pct. or less passing No. 200), Silty, or Clayey Gravel and Sand.	COARSE-GRAINED SOILS, Sands, Sands with fines, Silty Sand.	Max: 4 Min: 1.4	Max: 7.8 Min: 7.4
3	27 inches	38 inches	clay loam	Granular materials (35 pct. or less passing No. 200), Silty, or Clayey Gravel and Sand.	COARSE-GRAINED SOILS, Sands, Sands with fines, Silty Sand.	Max: 4 Min: 1.4	Max: 7.8 Min: 7.4
4	38 inches	59 inches	sandy loam	Granular materials (35 pct. or less passing No. 200), Silty, or Clayey Gravel and Sand.	COARSE-GRAINED SOILS, Sands, Sands with fines, Silty Sand.	Max: 4 Min: 1.4	Max: 7.8 Min: 7.4
5	59 inches	88 inches	sandy loam	Granular materials (35 pct. or less passing No. 200), Silty, or Clayey Gravel and Sand.	COARSE-GRAINED SOILS, Sands, Sands with fines, Silty Sand.	Max: 4 Min: 1.4	Max: 7.8 Min: 7.4

Soil Map ID: 8

Soil Component Name: PLACENTIA
Soil Surface Texture: sandy loam

Hydrologic Group: Class D - Very slow infiltration rates. Soils are clayey, have a high

water table, or are shallow to an impervious layer.

Soil Drainage Class: Moderately well drained

Hydric Status: Partially hydric

Corrosion Potential - Uncoated Steel: High

Depth to Bedrock Min: > 0 inches

Depth to Watertable Min: > 0 inches

	Soil Layer Information											
	Bou	ındary		Classi	fication	Saturated hydraulic conductivity micro m/sec						
Layer	Upper	Lower	Soil Texture Class	AASHTO Group	Unified Soil							
1	0 inches	12 inches	sandy loam	Silt-Clay Materials (more than 35 pct. passing No. 200), Silty Soils.	COARSE-GRAINED SOILS, Sands, Sands with fines, Clayey sand.	Max: 0.42 Min: 0.01	Max: 8.4 Min: 7.9					
2	12 inches	33 inches	sandy clay	Silt-Clay Materials (more than 35 pct. passing No. 200), Silty Soils.	COARSE-GRAINED SOILS, Sands, Sands with fines, Clayey sand.	Max: 0.42 Min: 0.01	Max: 8.4 Min: 7.9					
3	33 inches	62 inches	clay loam	Silt-Clay Materials (more than 35 pct. passing No. 200), Silty Soils.	COARSE-GRAINED SOILS, Sands, Sands with fines, Clayey sand.	Max: 0.42 Min: 0.01	Max: 8.4 Min: 7.9					

Soil Map ID: 9

Soil Component Name: **FALLBROOK**

Soil Surface Texture: sandy loam

Class B - Moderate infiltration rates. Deep and moderately deep, moderately well and well drained soils with moderately coarse Hydrologic Group:

textures.

Soil Drainage Class: Well drained

Hydric Status: Not hydric

Corrosion Potential - Uncoated Steel: Moderate

Depth to Bedrock Min: > 0 inches

Depth to Watertable Min: > 0 inches

Soil Layer Information							
	Вои	ındary		Classification		Saturated hydraulic	
Layer	Upper	Lower	Soil Texture Class	AASHTO Group	Unified Soil	conductivity micro m/sec	Soil Reaction (pH)
1	0 inches	5 inches	sandy loam	Silt-Clay Materials (more than 35 pct. passing No. 200), Silty Soils.	Not reported	Max: Min:	Max: Min:
2	5 inches	11 inches	loam	Silt-Clay Materials (more than 35 pct. passing No. 200), Silty Soils.	Not reported	Max: Min:	Max: Min:
3	11 inches	27 inches	sandy clay loam	Silt-Clay Materials (more than 35 pct. passing No. 200), Silty Soils.	Not reported	Max: Min:	Max: Min:
4	27 inches	46 inches	loam	Silt-Clay Materials (more than 35 pct. passing No. 200), Silty Soils.	Not reported	Max: Min:	Max: Min:
5	46 inches	51 inches	weathered bedrock	Silt-Clay Materials (more than 35 pct. passing No. 200), Silty Soils.	Not reported	Max: Min:	Max: Min:

Soil Map ID: 10

Soil Component Name: RAMONA

Soil Surface Texture: sandy loam

Hydrologic Group: Class B - Moderate infiltration rates. Deep and moderately deep,

moderately well and well drained soils with moderately coarse

textures.

Soil Drainage Class: Well drained

Hydric Status: Not hydric

Corrosion Potential - Uncoated Steel: Moderate

Depth to Bedrock Min: > 0 inches

Depth to Watertable Min: > 0 inches

Soil Layer Information							
	Boundary			Classification		Saturated hydraulic	
Layer	Upper	Lower	Soil Texture Class	AASHTO Group	Unified Soil	conductivity	Soil Reaction (pH)
1	0 inches	16 inches	sandy loam	Silt-Clay Materials (more than 35 pct. passing No. 200), Silty Soils.	COARSE-GRAINED SOILS, Sands, Sands with fines, Clayey sand. COARSE-GRAINED SOILS, Sands, Sands with fines, Silty Sand.	Max: 4 Min: 1.4	Max: 7.3 Min: 6.6
2	16 inches	59 inches	sandy clay loam	Silt-Clay Materials (more than 35 pct. passing No. 200), Silty Soils.	COARSE-GRAINED SOILS, Sands, Sands with fines, Clayey sand. COARSE-GRAINED SOILS, Sands, Sands with fines, Silty Sand.	Max: 4 Min: 1.4	Max: 7.3 Min: 6.6
3	59 inches	74 inches	sandy clay loam	Silt-Clay Materials (more than 35 pct. passing No. 200), Silty Soils.	COARSE-GRAINED SOILS, Sands, Sands with fines, Clayey sand. COARSE-GRAINED SOILS, Sands, Sands with fines, Silty Sand.	Max: 4 Min: 1.4	Max: 7.3 Min: 6.6

LOCAL / REGIONAL WATER AGENCY RECORDS

EDR Local/Regional Water Agency records provide water well information to assist the environmental professional in assessing sources that may impact ground water flow direction, and in forming an opinion about the impact of contaminant migration on nearby drinking water wells.

WELL SEARCH DISTANCE INFORMATION

DATABASE SEARCH DISTANCE (miles)

Federal USGS 1.000

Federal FRDS PWS Nearest PWS within 0.001 miles

State Database 1.000

FEDERAL USGS WELL INFORMATION

MAP ID WELL ID FROM TP

FEDERAL USGS WELL INFORMATION

MAP ID	WELL ID	LOCATION FROM TP
2	USGS40000130293	1/2 - 1 Mile NNW
3	USGS40000130292	1/2 - 1 Mile NW
4	USGS40000130297	1/2 - 1 Mile NNW

FEDERAL FRDS PUBLIC WATER SUPPLY SYSTEM INFORMATION

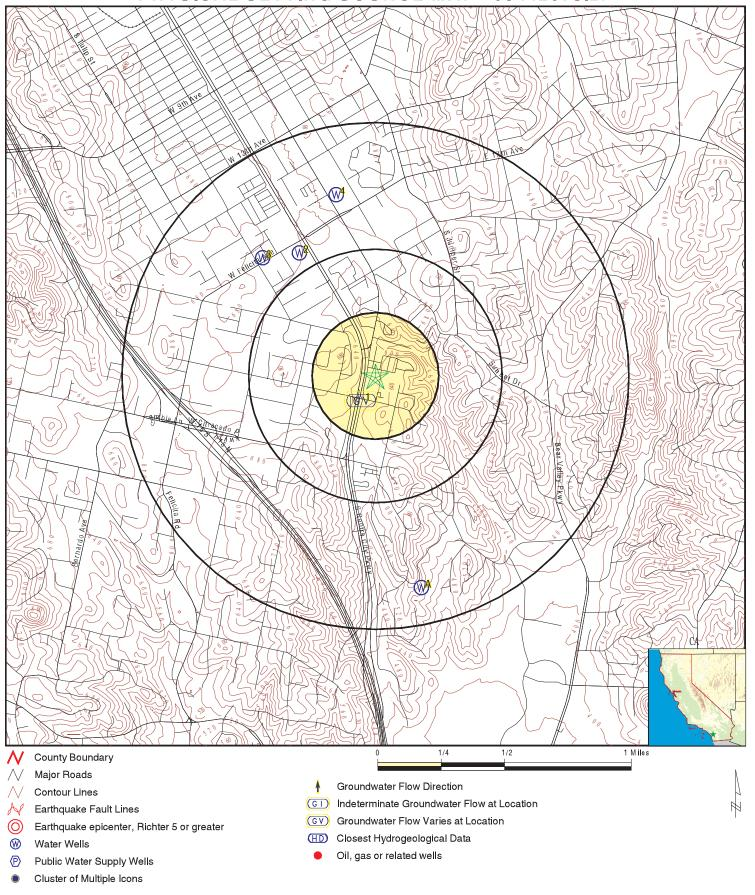
MAP ID	WELL ID	LOCATION FROM TP
No PWS System Found		

Note: PWS System location is not always the same as well location.

STATE DATABASE WELL INFORMATION

MAP ID	WELL ID	LOCATION FROM TP
A5	11370	1/2 - 1 Mile SSE
A6	11369	1/2 - 1 Mile SSE

PHYSICAL SETTING SOURCE MAP - 05442079.2r



SITE NAME: 2222 S. Escondido Blvd ADDRESS: 2222 S. Escondido Blvd

Escondido CA 92025 LAT/LONG: 33.095495 / 117.070697 Hillmann Environmental Co.

CLIENT: Hillmann Enviror CONTACT: Kristine Savona INQUIRY #: 05442079.2r

DATE: October 02, 2018 8:31 pm

GEOCHECK®-PHYSICAL SETTING SOURCE MAP FINDINGS

Map ID Direction Distance

EDR ID Number Elevation Database

SSW 0 - 1/8 Mile Higher

Site ID: Not Reported Groundwater Flow: Varies

> Not Reported Not Reported

Deep Water Depth: Average Water Depth: 40 Date: 12/1992

NNW **FED USGS** USGS40000130293 1/2 - 1 Mile

Higher

Organization ID: **USGS-CA**

Shallow Water Depth:

Organization Name: USGS California Water Science Center Monitor Location: 012S002W27F002S Type: Description: Not Reported HUC:

Drainage Area: Not Reported Not Reported Drainage Area Units: Contrib Drainage Area: Not Reported Contrib Drainage Area Unts: Not Reported Aquifer: Other aquifers Formation Type: Not Reported Not Reported Aquifer Type: Not Reported Construction Date: Well Depth Units:

Well Depth: 165

Well Hole Depth: Not Reported Well Hole Depth Units: Not Reported

Ground water levels, Number of Measurements: 1 Level reading date: 1987-05-06 Feet below surface: 16.8 Feet to sea level: Not Reported

Note: Other conditions existed that would affect the measured water level.

FED USGS USGS40000130292

1/2 - 1 Mile Higher

> Organization ID: USGS-CA

USGS California Water Science Center Organization Name: Monitor Location: 012S004W27F001S Type: Well Not Reported HUC: 18070303 Description: Not Reported Not Reported Drainage Area: Drainage Area Units: Contrib Drainage Area: Not Reported Contrib Drainage Area Unts: Not Reported Aquifer: Other aquifers Formation Type: Not Reported Aquifer Type: Not Reported Construction Date: Not Reported Well Depth: Not Reported Well Depth Units: Not Reported Well Hole Depth: Well Hole Depth Units: Not Reported Not Reported

FED USGS USGS40000130297

1/2 - 1 Mile Higher

> Organization ID: USGS-CA

Organization Name: USGS California Water Science Center

Monitor Location: 012S002W27B004S Type: Well Description: Not Reported HUC: 18070303 Drainage Area Units: Drainage Area: Not Reported Not Reported Not Reported Contrib Drainage Area: Contrib Drainage Area Unts: Not Reported

AQUIFLOW

Well

18070303

38768

GEOCHECK®-PHYSICAL SETTING SOURCE MAP FINDINGS

Aquifer: Other aquifers Not Reported Formation Type: Aquifer Type: Not Reported Construction Date: Not Reported Well Depth: Not Reported Well Depth Units: Not Reported Well Hole Depth: Not Reported Well Hole Depth Units: Not Reported

A5 SSE CA WELLS 11370

1/2 - 1 Mile Lower

Seq: 11370 Prim sta c: 13S/02W-02D03 S

 Frds no:
 3710006013
 County:
 37

 District:
 14
 User id:
 WAT

 System no:
 3710006
 Water type:
 G

Source nam: GREEN MUTUAL WELL 15 - ABANDONED Station ty: WELL/AMBNT/MUN/INTAKE/SUPPLY

 Latitude:
 330500.0
 Longitude:
 1170400.0

 Precision:
 8
 Status:
 AB

Comment 1: Not Reported Comment 2: Not Reported Comment 3: Not Reported Comment 4: Not Reported Comment 5: Not Reported Comment 6: Not Reported

Comment 7: Not Reported

System no: 3710006 System nam: Escondido, City of

Hqname:CITY OF ESCONDIDOAddress:201 No. BroadwayCity:EscondidoState:CA

 Zip:
 92025
 Zip ext:
 Not Reported

 Pop serv:
 110000
 Connection:
 22589

Area serve: ESCONDIDO

A6
SSE
CA WELLS 11369

1/2 - 1 Mile Lower

Seq: 11369 Prim sta c: 13S/02W-02D01 S

 Frds no:
 3710006012
 County:
 37

 District:
 14
 User id:
 WAT

 System no:
 3710006
 Water type:
 G

Source nam: GREEN MUTUAL WELL 14 - STANDBY Station ty: WELL/AMBNT/MUN/INTAKE/SUPPLY

 Latitude:
 330500.0
 Longitude:
 1170400.0

 Precision:
 8
 Status:
 SR

 Comment 1:
 Not Reported
 Comment 2:
 Not Reported

Comment 1: Not Reported Comment 2: Not Reported Comment 3: Not Reported Comment 4: Not Reported Comment 5: Not Reported Comment 6: Not Reported

Comment 7: Not Reported

System no: 3710006 System nam: Escondido, City of Hqname: CITY OF ESCONDIDO Address: 201 No. Broadway

City: Escondido State: CA

 Zip:
 92025
 Zip ext:
 Not Reported

 Pop serv:
 110000
 Connection:
 22589

Area serve: ESCONDIDO

GEOCHECK®-PHYSICAL SETTING SOURCE MAP FINDINGS

Map ID Direction Distance Elevation

Elevation Database EDR ID Number

1G SSW 0 - 1/8 Mile Lower Site ID: Not Reported
Groundwater Flow: Varies
Shallow Water Depth: Not Reported
Deep Water Depth: Not Reported
Average Water Depth: 40

Date: 12/1992

AQUIFLOW

38768

GEOCHECK® - PHYSICAL SETTING SOURCE MAP FINDINGS RADON

AREA RADON INFORMATION

State Database: CA Radon

Radon Test Results

Zipcode	Num Tests	> 4 pCi/L
92025	43	7

Federal EPA Radon Zone for SAN DIEGO County: 3

Note: Zone 1 indoor average level > 4 pCi/L.

: Zone 2 indoor average level >= 2 pCi/L and <= 4 pCi/L.

: Zone 3 indoor average level < 2 pCi/L.

Federal Area Radon Information for Zip Code: 92025

Number of sites tested: 2

Area Average Activity % <4 pCi/L % 4-20 pCi/L % >20 pCi/L Living Area - 1st Floor 1.000 pCi/L 100% 0% 0% Living Area - 2nd Floor Not Reported Not Reported Not Reported Not Reported Not Reported Not Reported Basement Not Reported Not Reported

PHYSICAL SETTING SOURCE RECORDS SEARCHED

TOPOGRAPHIC INFORMATION

USGS 7.5' Digital Elevation Model (DEM)

Source: United States Geologic Survey

EDR acquired the USGS 7.5' Digital Elevation Model in 2002 and updated it in 2006. The 7.5 minute DEM corresponds to the USGS 1:24,000- and 1:25,000-scale topographic quadrangle maps. The DEM provides elevation data with consistent elevation units and projection.

Current USGS 7.5 Minute Topographic Map Source: U.S. Geological Survey

HYDROLOGIC INFORMATION

Flood Zone Data: This data was obtained from the Federal Emergency Management Agency (FEMA). It depicts 100-year and 500-year flood zones as defined by FEMA. It includes the National Flood Hazard Layer (NFHL) which incorporates Flood Insurance Rate Map (FIRM) data and Q3 data from FEMA in areas not covered by NFHL.

Source: FEMA

Telephone: 877-336-2627

Date of Government Version: 2003, 2015

NWI: National Wetlands Inventory. This data, available in select counties across the country, was obtained by EDR in 2002, 2005 and 2010 from the U.S. Fish and Wildlife Service.

State Wetlands Data: Wetland Inventory Source: Department of Fish and Wildlife

Telephone: 916-445-0411

HYDROGEOLOGIC INFORMATION

AQUIFLOW^R Information System

Source: EDR proprietary database of groundwater flow information

EDR has developed the AQUIFLOW Information System (AIS) to provide data on the general direction of groundwater flow at specific points. EDR has reviewed reports submitted to regulatory authorities at select sites and has extracted the date of the report, hydrogeologically determined groundwater flow direction and depth to water table information.

GEOLOGIC INFORMATION

Geologic Age and Rock Stratigraphic Unit

Source: P.G. Schruben, R.E. Arndt and W.J. Bawiec, Geology of the Conterminous U.S. at 1:2,500,000 Scale - A digital representation of the 1974 P.B. King and H.M. Beikman Map, USGS Digital Data Series DDS - 11 (1994).

STATSGO: State Soil Geographic Database

Source: Department of Agriculture, Natural Resources Conservation Service (NRCS)

The U.S. Department of Agriculture's (USDA) Natural Resources Conservation Service (NRCS) leads the national Conservation Soil Survey (NCSS) and is responsible for collecting, storing, maintaining and distributing soil survey information for privately owned lands in the United States. A soil map in a soil survey is a representation of soil patterns in a landscape. Soil maps for STATSGO are compiled by generalizing more detailed (SSURGO) soil survey maps.

SSURGO: Soil Survey Geographic Database

Source: Department of Agriculture, Natural Resources Conservation Service (NRCS)

Telephone: 800-672-5559

SSURGO is the most detailed level of mapping done by the Natural Resources Conservation Service, mapping scales generally range from 1:12,000 to 1:63,360. Field mapping methods using national standards are used to construct the soil maps in the Soil Survey Geographic (SSURGO) database. SSURGO digitizing duplicates the original soil survey maps. This level of mapping is designed for use by landowners, townships and county natural resource planning and management.

PHYSICAL SETTING SOURCE RECORDS SEARCHED

LOCAL / REGIONAL WATER AGENCY RECORDS

FEDERAL WATER WELLS

PWS: Public Water Systems

Source: EPA/Office of Drinking Water

Telephone: 202-564-3750

Public Water System data from the Federal Reporting Data System. A PWS is any water system which provides water to at least 25 people for at least 60 days annually. PWSs provide water from wells, rivers and other sources.

PWS ENF: Public Water Systems Violation and Enforcement Data

Source: EPA/Office of Drinking Water

Telephone: 202-564-3750

Violation and Enforcement data for Public Water Systems from the Safe Drinking Water Information System (SDWIS) after August 1995. Prior to August 1995, the data came from the Federal Reporting Data System (FRDS).

USGS Water Wells: USGS National Water Inventory System (NWIS)

This database contains descriptive information on sites where the USGS collects or has collected data on surface water and/or groundwater. The groundwater data includes information on wells, springs, and other sources of groundwater.

STATE RECORDS

Water Well Database

Source: Department of Water Resources

Telephone: 916-651-9648

California Drinking Water Quality Database Source: Department of Public Health

Telephone: 916-324-2319

The database includes all drinking water compliance and special studies monitoring for the state of California since 1984. It consists of over 3,200,000 individual analyses along with well and water system information.

OTHER STATE DATABASE INFORMATION

California Oil and Gas Well Locations Source: Department of Conservation

Telephone: 916-323-1779

Oil and Gas well locations in the state.

RADON

State Database: CA Radon

Source: Department of Health Services

Telephone: 916-324-2208 Radon Database for California

Area Radon Information

Source: USGS

Telephone: 703-356-4020

The National Radon Database has been developed by the U.S. Environmental Protection Agency

(USEPA) and is a compilation of the EPA/State Residential Radon Survey and the National Residential Radon Survey. The study covers the years 1986 - 1992. Where necessary data has been supplemented by information collected at

private sources such as universities and research institutions.

EPA Radon Zones Source: EPA

Telephone: 703-356-4020

Sections 307 & 309 of IRAA directed EPA to list and identify areas of U.S. with the potential for elevated indoor

radon levels.

PHYSICAL SETTING SOURCE RECORDS SEARCHED

OTHER

Airport Landing Facilities: Private and public use landing facilities

Source: Federal Aviation Administration, 800-457-6656

Epicenters: World earthquake epicenters, Richter 5 or greater

Source: Department of Commerce, National Oceanic and Atmospheric Administration

California Earthquake Fault Lines: The fault lines displayed on EDR's Topographic map are digitized quaternary fault lines, prepared in 1975 by the United State Geological Survey. Additional information (also from 1975) regarding activity at specific fault lines comes from California's Preliminary Fault Activity Map prepared by the California Division of Mines and Geology.

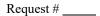
STREET AND ADDRESS INFORMATION

© 2015 TomTom North America, Inc. All rights reserved. This material is proprietary and the subject of copyright protection and other intellectual property rights owned by or licensed to Tele Atlas North America, Inc. The use of this material is subject to the terms of a license agreement. You will be held liable for any unauthorized copying or disclosure of this material.

APPENDIX F

OTHER DOCUMENTS

(where applicable)





County of San Diego

DEPARTMENT OF ENVIRONMENTAL HEALTH P.O. BOX 129261, SAN DIEGO, CA 92112-9261 (858) 505-6700 FAX (858) 505-6848

www.sdcdeh.org

PUBLIC RECORDS REQUEST FOR THE SITE ASSESSMENT AND MITIGATION (SAM) PROGRAM AND HAZARDOUS MATERIALS DIVISION (HMD)

אוו שווא	ZANDOUS MATER	MALS DIVISION ((טואוו)	
Stephen Bartlett	E	-Mail: stephenrb	artlett@gmail.com	
34-9500	F.	AX: <u>(</u>)		
Hillmann Consult	ing LLC			
ion may be acce the Public Record	essed from the DE Is Program at (858)	H website, <u>www.</u> 505-6848 or <u>Publ</u>	sdcdeh.org. Fax or email yicRecords.DEH@sdcounty.ca.	
-	•	•	<u> </u>	
act Address (Street, C	ity and Zip Code)		Assessor Parcel Number	
atabliahmant narmit i	aumhar huainaga nama	o ata \		
•	-	· ,		
erty Investigation(s) (S	,		nitoring Well Files	
•		(LIMP (LIOT)		
•	nd Storage Lank Files ((HMD/UST)		
<u>—</u>				
0	FFICE USE ONLY B	ELOW THIS LINE		
	•		Date:	
	•		Date:	
			Date:	
Cost	E-mailed / picked	up / mailed on	By	
ds checked above ha	as been conducted and	the following apply:		
nit number(s) listed bel	ow are available.			
#	#	#		
e permit number(s) liste	ed below are available.			
#	#	#		
ermit number(s) listed l	pelow are available.			
#	#	#		
ecords were found / pu	rged for the address/API	N you requested.		
·				
0: 1 DELL			 Date	
	Stephen Bartlett 34-9500 Hillmann Consult 1745 W. Orangew (You may attation may be accepted the Public Record act Address (Street, Contact Addr	Stephen Bartlett 84-9500 Hillmann Consulting LLC 1745 W. Orangewood Avenue, Suite of (You may attach a business card/overprision may be accessed from the DE the Public Records Program at (858) nation is required. Separate forms are condido Boulevard, Escondido, 92025 act Address (Street, City and Zip Code) Setablishment permit number, business name purpose of your search by checking serty Investigation(s) (SAM Cases) Report Sepermit & Underground Storage Tank Files of Of Cost Setablishment permit number at purpose of your search by checking serty Investigation(s) (SAM Cases) Report Sepermit & Underground Storage Tank Files of Cost Setablishment permit number and pricked services and pricked services are services are services are services and pricked services are services and pricked services are servi	Stephen Bartlett E-Mail: stephenrb: 34-9500 FAX: () Hillmann Consulting LLC 1745 W. Orangewood Avenue, Suite 110, Orange, CA 92	Hillmann Consulting LLC 1745 W. Orangewood Avenue, Suite 110, Orange, CA 92868 (You may attach a business cardioverprint with business card if preferred) (ion may be accessed from the DEH website, www.sdcdeh.org. Fax or email y the Public Records Program at (858) 505-6848 or PublicRecords.DEH@sdcounty.ca.nation is required. Separate forms are needed for each address or parcel number. condido Boulevard, Escondido, 92025 or condido Boulevard, Escondido, 92025 or condido separate forms are needed for each address or parcel number. condido Boulevard, Escondido, 92025 or condido separate forms are needed for each address or parcel number. condido Boulevard, Escondido, 92025 or condido separate forms are needed for each address or parcel number. condido Boulevard, Escondido, 92025 or condido Boulevard, Escondido, 92025 or condido Boulevard, Escondido, 92025 or condido Boulevard, Escondido Boulevard, Esco

DEH complies fully with the California Public Records Act and the Federal Freedom of Information Act. Please be advised that photocopy and/or scanned file fees may apply.





County of San Diego

DEPARTMENT OF ENVIRONMENTAL HEALTH P.O. BOX 129261, SAN DIEGO, CA 92112-9261 (858) 505-6700 FAX (858) 505-6848

www.sdcdeh.org

PUBLIC RECORDS REQUEST FOR THE SITE ASSESSMENT AND MITIGATION (SAM) PROGRAM AND HAZARDOUS MATERIALS DIVISION (HMD)

	AND HA	AZARDOUS MATER	IALS DIVISION (לטואר)		
Requestor Name:	Stephen Bartlet	tt E-	-Mail: stephenrb	artlett@gmail.com		
Phone: (714)6	34-9500	F/	AX: _()			
Company Name:						
Mailing Address:	1745 W. Orange	wood Avenue, Suite 1 tach a business card/overpri	10, Orange, CA 92	868		
Additional informa		· ·		<u>sdcdeh.org</u> . Fax or en	nail vou	
				icRecords.DEH@sdcount		
The following inform	mation is required	I. <u>Separate forms are</u>	needed for each a	iddress or parcel number	•	
2250 S. Es	condido Bouleva	rd, Escondido, 92025	or			
Exact Address (Street, City and Zip Code)				rAssessor Parcel Number		
	·	t number, business name search by checking a	,			
X Contaminated Prop		•		nitoring Well Files		
X SAM Closure Letter	• • • • • • • • • • • • • • • • • • • •	(SAIVI Cases)	⊼ IVIOI	illoring well riles		
	•	und Storage Tank Files (HMD/UST)			
Other (specify):	_	·	,			
	(OFFICE USE ONLY BE	LOW THIS LINE			
Files reviewed by:		of		Date:		
Files copied for:		of		Date:		
Request cancelled by				Date:		
Photocopies	Cost	E-mailed / picked	up / mailed on	Ву		
A search for DEH reco	rds checked above h	nas been conducted and	the following apply:			
☐ SAM files for the per	mit number(s) listed be	elow are available.				
#	#	#	#			
☐ HMD/UST files for th	e permit number(s) lis	ted below are available.				
 #	#	#	#	#		
LMWP files for the p	ermit number(s) listed	below are available.				
	#	#	#	#		
	ecords were found / n	urged for the address/APN	Lyou requested			
	coolus wele loullu / p	arged for the address/AFT	you requested.			
Signature - DEH Representative				Date		

DEH complies fully with the California Public Records Act and the Federal Freedom of Information Act. Please be advised that photocopy and/or scanned file fees may apply.



October 11, 2018

Department of Toxic Substances Control San Diego Field Office 2375 Northside Drive, Suite 100 San Diego, CA 92108-2700 Phone (619) 516-1982 Fax (619) 516-1963 PubReqAct@dtsc.ca.gov

RE: DTSC Files:

2222 S. Escondido Boulevard San Diego, CA 92139

Dear Sir/Madam:

Hillmann Consulting, LLC is conducting an environmental investigation of the above referenced property. Under the Freedom of Information Act, we would like to request any information your office has regarding this property. If any records are located, we would like to obtain copies or schedule a file review. If no records are available, please contact me to confirm. Thank you for your assistance.

Sincerely,

Kristine Savona Office Manager

Hillmann Consulting, LLC ksavona@hillmanngroup.com

Request Confirmation

Request Information

Tracking Number EPA-R9-2019-000366 **Requester Name** Ms. Kristine Savona

Submitted Date10/11/2018Request PhaseSubmitted

Description2222 S. Escondido Boulevard Escondido, CA 92025 Dear Sir/Madam: We would like to request any information your office has regarding any environmental

documents, underground storage tanks (USTs) or hazardous materials for the property listed below. If any records are located, we would like to obtain copies

or schedule a file review. If no records are available, please contact me to

confirm. Thank you for your assistance



October 11, 2018

San Diego Regional Water Quality Control Board 2375 Northside Drive, Suite 100 San Diego, CA 92108-2700 Phone (619) 516-1990 Fax (619) 516-1994 rb9 records@waterboards.ca.gov

RE: Environmental Files:

2222 S. Escondido Boulevard Escondido, CA 92025

Dear Sir/Madam:

Hillmann Consulting, LLC is conducting an environmental investigation of the above referenced property. We would like to request any information your office has regarding this property such as environmental files (UST, groundwater, wells, etc.). If any records are located, we would like to obtain copies or schedule a file review. If no records are available, please contact me to confirm. Thank you for your assistance.

Sincerely,

Kristine Savona Office Manager Hillmann Consulting, LLC ksavona@hillmanngroup.com



October 11, 2018

San Diego Regional Water Quality Control Board 2375 Northside Drive, Suite 100 San Diego, CA 92108-2700 Phone (619) 516-1990 Fax (619) 516-1994 rb9 records@waterboards.ca.gov

RE: Environmental Files:

2250 S. Escondido Boulevard Escondido, CA 92025

Dear Sir/Madam:

Hillmann Consulting, LLC is conducting an environmental investigation of the above referenced property. We would like to request any information your office has regarding this property such as environmental files (UST, groundwater, wells, etc.). If any records are located, we would like to obtain copies or schedule a file review. If no records are available, please contact me to confirm. Thank you for your assistance.

Sincerely,

Kristine Savona Office Manager Hillmann Consulting, LLC ksavona@hillmanngroup.com



San Diego Air Pollution Control District

10124 Old Grove Rd, San Diego, CA 92131

www.sdapcd.org

858.586.2600 FAX: 858.586.2601 Email: apcdpermits@sdcounty.ca.gov

PUBLIC RECORDS REQUEST FORM

ATTENTION REQUESTOR: To expedite your request for District records, please fill out this form completely, and identify specifically the type of records you are requesting. Please limit your request to one facility or one site address for each request form filed. Additional forms or pages can be used if requesting information for more than one facility or for records not identified on this form. Requests should reasonably describe identifiable records prepared, owned, used, or retained by the District. District Public Records staff is available to assist you in identifying those records in the District's possession. The District is not required by law to create a new record.

REQUESTOR INFORMATION NAME: Stephen Bartlett DATE: 10/11/18 COMPANY: Hillmann Consulting LLC MAILING ADDRESS: 1745 W, Orangewood Avenue CITY: Orange STATE: ZIP CODE: 92868 PHONE NUMBER: 714-634-9500 FAX NUMBER: **EMAIL ADDRESS:** sbartlett@hillmanngroup.com REQUESTED RECORDS ☐ Applications (APP) Complaints (CMP) Asbestos Notifications/Records (ASB) ☐ Authority to Construct Site Inspection Reports ☐ Permits to Operate (PTO) Notices to Comply (NTC) ☐ Source Test Reports ☐ Toxic-Health Risk Assessment (HRA) Notices of Violation (NOV) □ Emissions Inventory ☐ Air monitoring data ☐ Title V Permit ☐ Other (describe below or on additional pages): TIME PERIOD OF DOCUMENTS REQUESTED From: To: REQUESTED ADDRESS INFORMATION (If Applicable) ☐ Equipment Location Address 2222 S. Escondido Boulevard ☐ Owner Mailing Address Escondido, CA 92025 □ Billing Address SITE I.D. NO. (if known): APPL. AND/OR PERMIT NO. (if known): ☐ I wish to inspect the requested records. I do not want copies produced at this time. ☐ I request that the SDAPCD contact me prior to copying the requested records if the cost exceeds \$20.00. ☐ I would like copies of the requested records. ☐ I hereby agree to reimburse the SDAPCD for the direct cost of duplication and any other applicable charges (See Paragraph 8 of the Instructions for Requesting Records. Signature of Requestor_ Date 10/11/18

San Diego Air Pollution Control District INSTRUCTIONS FOR REQUESTING RECORDS

- 1. In order to expedite your request, requests for records should be in writing. Requests will be processed in the order received. A form is available on the APCD's web page at http://www.sdapcd.org. Requests may be submitted by facsimile to (858) 586-2601, or by email to apcdpermits@sdcounty.ca.gov.
- 2. Requests must be for records prepared, owned, used, or retained by the District. Requests should be for clearly identifiable records. If necessary, the District will assist the requestor in making a request that describes reasonably identifiable records. Copies will not be provided if disclosure would infringe upon a copyright, trade secret, or is otherwise exempt in accordance with state law.
- 3. A search for facility records can only be conducted by one or all of the following:
 - i. Facility Name, Address, or Identification Number;
 - ii. Facility Application Number, or Permit to Operate Number; or
 - iii. Facility Notice of Violation/Notice to Comply Number.
- 4. You will be notified in writing within ten (10) days whether your request seeks copies of disclosable public records prepared, owned, used, or retained by this agency.
- 4. If the search for records finds the records voluminous, you will be notified of the approximate number of pages and/or length of time it will take to process your request.
- 5. If the records you requested have been marked confidential by the source of the record, you will be notified and given the option of continuing with the District's trade secret process.
- 6. If your request is to review records, rather than receive copies, the District will notify you once the records are gathered, and arrangements will be made for your review.

Direct costs of duplication are the following:

Paper copies: \$.20 first page of each separate document plus \$.05 per page for subsequent pages.

Scanned copies: \$.20 first page of each separate document plus \$.02 per page for subsequent pages, plus \$10.00 for each CD.

Electronic copies (provided in an electronic format already maintained by the District) may be provided for free if sent electronically, or for the cost of each CD as specified above.

In addition, when records are requested in electronic format, the requestor shall bear the cost of producing a copy of the record, including the cost to construct the record and the cost of programming and computer services necessary to produce a copy of the record when either of the following applies: (1) the District would be required to produce a copy of an electronic record and the record is one that is produced only at otherwise regularly scheduled intervals, or (2) the request would require data compilation, extraction, or programming to produce the record. [Gov. Code Sec. 6253.9(b)] The District will provide an invoice for charges due along with the copied records. These charges are due and payable upon receipt of the invoice and the copied records. Non-payment of invoices could result in a requirement that requests for records be pre-paid in person before releasing the requested documents.

If you have questions pertaining to the submittal of a Public Records Act request, you may contact the Public Records staff at (858) 586-2600, Monday through Friday, 8:00 a.m. to 5:00 p.m. Our Fax number is (858) 586-2601. Our email address is apcdpermits@sdcounty.ca.gov.

(Rev. 06/1/2015)

Stephen Bartlett

From: Gould, Cynthia < Cynthia. Gould@sdcounty.ca.gov>

Sent: Thursday, October 11, 2018 1:39 PM

To: Stephen Bartlett

Subject: RE: SDAPCD Public Records Request

Good afternoon: no records found for 2222 S Escondido Blvd Escondido CA 92025. Thanks.

Cynthia R. Gould | APCD Aide & Public Records Liaison | Air Pollution Control District 10124 Old Grove Road | San Diego CA 92131 | Phone: 858-586-2616 | Fax: 858-586-2601 Celebrating 63 Years Clean Air Progress

Confidentiality Notice: This e-mail message, including any attachments, is for the sole use of the intended recipient(s) and may contain information protected by the attorney-client privilege, the attorney work product doctrine or other applicable privileges or confidentiality laws or regulations. If you are not an intended recipient, you may not review, use, copy, disclose or distribute this message or any of the information contained in this message to anyone. If you are not the intended recipient, please contact the sender by reply e-mail and destroy all copies of this message and any attachments. Unintended transmission shall not constitute waiver of the attorney-client or any other privilege.

From: Stephen Bartlett [mailto:sbartlett@hillmannconsulting.com]

Sent: Thursday, October 11, 2018 11:02 AM

To: LUEG, APCDPermits <apcdpermits@sdcounty.ca.gov>

Subject: SDAPCD Public Records Request

Good morning,

Please see attached public records request.

Stephen Bartlett

Environmental Technician

Hillmann Consulting, LLC 1745 W. Orangewood Ave., Suite 110 Orange, CA 92868

Office: (714) 634-9500 Cell: (714) 949-2371 Fax: (714) 634-9507

sbartlett@hillmanngroup.com www.HillmannConsulting.com











This message contains information that may be privileged or confidential and is property of Hillmann Consulting, LLC. It is intended only for the person to whom it is
addressed. If you are not the intended recipient, you are not authorized to read, retain, copy, disseminate, distribute, or use this message or any part thereof. If you
receive this message in error, please notify the sender immediately and destroy all copies of this message.

APPENDIX G PROJECT PERSONNEL QUALIFICATIONS



Christopher Baker, LEED AP

Vice President of Operations

EDUCATION:

B.A. Economics, University of Maryland

CERTIFICATIONS:

LEED Accredited Professional

NIOSH 582 Certified

EPA AHERA Asbestos Inspector/Management Planner Certified

EPA AHERA Project Designer/Supervisor Certified

State of VA Licensed Asbestos Inspector/Management Planner

State of VA Licensed Asbestos Project Monitor

AIHA Asbestos Analyst Registry Board Approved ID# 4593

EPA Trained in IAQ Evaluation and Remediation

Radiation Safety Trained

Scitec XRF Operator's License

Trained/certified in accordance with 29 CFR 1910.146 permit-required confined spaces.

YEARS OF EXPERIENCE:

With Hillmann: 27 years

Total: 27 years

PROFESSIONAL EXPERIENCE:

Mr. Baker is the Vice President of Operations at Hillmann, responsible for business operations, fiscal management and field staff management throughout the company. Mr. Baker is responsible for the performance and management of industrial hygiene services, IAQ Investigations, Mold & Moisture Investigations, Asbestos and Lead Paint Investigations on 20,000,000+ square feet in commercial, office, retail, government, school and multi-family residential settings. He responds and coordinates restoration response following disasters, fires, pipe breaks, etc. Mr. Baker is an ASTM Qualified Environmental Professional for the performance of Phase I and Phase II Environmental Site Assessments. He writes remedial specifications and Operation & Maintenance (O&M) Programs for commercial and residential buildings and co-wrote Standard Operating Procedure for heavy construction contractors working in naturally occurring asbestos.

He also acts as a primary point of contact for multiple high-profile, nationwide clients and is frequently requested to help solve difficult situations and regulatory issues.

As a LEED AP, Mr. Baker provides green building services toward LEED accreditation in the Sustainable Sites, Water Efficiency, Energy & Atmosphere, Materials & Resources, Indoor Environmental Quality and Innovation & Design categories. He prepares sustainable strategies to enhance indoor environments including moisture management, hazardous materials compliance, indoor air quality management, pollutant source control and ventilation effectiveness. Mr. Baker also implements systems maintenance practices, water conservation programs and energy efficient building operation plans to reduce environmental impacts.

Representative experience includes:

Tishman Speyer Properties, Various locations nationwide:

Hillmann has been providing the complete environmental program for Tishman Speyer's properties since 1987. Our services include phase I environmental site assessments, subsurface investigations, site remediation oversight, asbestos surveys, air monitoring, bid administration, O&M programs, employee training, industrial hygiene and indoor air quality programs. The estimated contract value is \$1,000,000 annually. Mr. Baker functions as a Project Principal, Project Manager and Environmental Assessor. This project is ongoing.

Citigroup – Complete Environmental Program, Various locations nationwide: Mr. Baker is the Project Principal, Project Manager and Environmental Assessor for this contract on which Hillmann has been providing complete environmental program including Phase I environmental site assessments, Phase II environmental site assessments, asbestos and lead surveys, air monitoring, bid administration and O&M programs, industrial hygiene and indoor air quality programs, geology services, radon testing and hazardous materials assessments. Estimated cost to date: \$8,250,000. This project is ongoing.



J.C. Penney Company, Inc., Various locations nationwide: Since 1994, Hillmann has been providing complete environmental consulting for J.C. Penney including: Phase I & II ESA's, IAQ, Mold, Asbestos, Lead, Water testing, from identification through testing through remediation. Mr. Baker's role included Project Manager and Environmental Assessor responsibilities. Estimated cost to date: \$4,000,000. This project is ongoing.

Verizon Environmental Services, Various locations nationwide: Since 1996, Hillmann has been providing Verizon with asbestos and lead investigations, abatement design, air monitoring and mold and water sampling and emergency response services including IAQ, noise, confined space, characterization, and ventilation evaluation. Mr. Baker functions as Project Manager on this contract. Estimated cost to date: \$12,600,000. This project is ongoing.

Mill Creek Realty Trust, Various nationwide locations: Mr. Baker is the Project Principal and Project Manager for this Client since 2002 as Hillmann provides expertise and guidance on moisture intrusion and microbial issues encountered during construction projects and within their occupied multi-family residential buildings. Assisted in the development of MCRT's moisture protection program, conduct pro-active inspections, conduct incident response investigations and oversee restoration. Additionally conduct hazardous material inspections for demolition purposes. Cost \$500,000 to date. These projects are ongoing.

General Growth Properties, Various nationwide facilities: National service agreement for phase I site assessments and hazardous

National service agreement for phase I site assessments and hazardous materials surveys, including asbestos surveys and investigations, project monitoring, mold work, bulk sampling and analysis. Mr. Baker is the Project Principal and Project Manager on the contract. This project is ongoing. Cost: \$750,000.

Wexford Development, LLC, Various locations nationwide: Hillmann provides complete environmental consulting for this client including Phase I & II ESA's, UST removal, IAQ, mold, asbestos, lead, and water testing. Mr. Baker functions as a Project Principal, Project Manager and Environmental Assessor in its execution. Cost: \$254,000. This project is ongoing.

Clark Construction, Various locations Metro Washington DC: Mr. Baker is the Project Principal and Project Manager for this Client as Hillmann provides expertise and guidance on moisture intrusion and microbial issues encountered during construction projects. Assisted in the development of Clark's moisture protection program, conduct pro-active inspections, conduct employee training, conduct incident response investigations and oversee restoration. Cost \$150,000 to date. These projects are ongoing.

Tyson's Corner Center, McLean, VA: Hillmann is providing asbestos and lead surveys and remediation oversight, UST services, IAQ and mold services, and Phase I environmental site assessments for this ongoing contract. Mr. Baker functions as the Project Principal, Project Manager and Field Technician. Cost: \$600,000. This project is



ongoing.

Diocese of Arlington, Fairfax & Arlington Counties, VA: Mr. Baker is the Project Principal and Project Manager overseeing asbestos, IAQ, lead and mold consulting services. Over 250 projects have been completed in 53 different buildings. The Diocese is a continuous client since 1989. Cost: \$500,000

Fairfax County Public Schools, Fairfax County, VA: As Project Principal and Project Manager for this contract, Mr. Baker provided oversight and management for this asbestos, lead and mold consulting as well as various Indoor Air Quality projects. A total of 236 projects were completed in over 50 different school/center/office buildings without incident. Cost: \$125,000 annually.

St. Anselm's Abbey and School, Washington, DC: Mr. Baker is responsible for Project Management and Field Technician Services on this ongoing asbestos and lead investigation contract, and 3 year AHERA re-inspections. Cost: \$15,000.

Tishman Speyer Properties: Subsurface Investigation and Soil **Segregation on a City Block, Washington, DC:** Hillmann was retained to perform subsurface investigations and soil segregation on a city block slated for construction. Several Phase II subsurface investigations were conducted on the site to determine environmental impacts to soil and groundwater. Subsurface investigations were conducted with both direct push and hollow stem auger technology. Analytical results indicated soil and groundwater contamination from metals and PAH compounds. Hillmann performed the process of advancing borings within the footprint of the planned excavation to pre-classify soils for regulatory disposal. Our team was then responsible for complete oversight of the segregation and disposal of impacted soil. Based on semi-volatile compounds identified in the soil from past use, Hillmann designed an injection program whereby a reagent was introduced into the excavation footprint. The injection program was 100% successful in removing all compounds above regulatory criteria. Metals were successfully removed and all residual PAH compounds remediated with a no further action letter received from the regulating agency. Mr. Baker serves as Project Principal, Project Manager and Environmental Assessor for this project, which completed in 2009. Cost \$147,000.